



# **APPENDIX D – INTERFACE DIAGRAMS**





Figure D1 – ABIA Police Dispatch Interfaces.	D-1
Figure D2 – ABIA Police Vehicles Interfaces	D-2
Figure D3 – Amtrak Dispatch Interfaces	D-3
Figure D4 – Archive Data Users Interfaces	
Figure D5 – Army Corps of Engineers Flood Detectors Interfaces	D-5
Figure D6 – Army Corps of Engineers Flood Monitoring Center Interfaces	D-6
Figure D7 – Austin Bergstrom International Airport Interfaces	
Figure D8 - Austin Region Incident, Mutual Aid and Communications Network Interfaces	
Figure D9 – Austin/Travis County EOC (CTECC) Interfaces	D-9
Figure D10 - Capital Area MPO Archive Interfaces	
Figure D11 – CapMetro Barrier System Interfaces	
Figure D12 - CapMetro Commuter Rail Operations Center Interfaces	D-23
Figure D13 - CapMetro Commuter Rail Vehicles Interfaces	
Figure D14 – CapMetro DMS Interfaces	
Figure D15 - CapMetro Fixed Route Operations Center Interfaces	
Figure D16 – CapMetro Fixed Route Vehicles Interfaces	
Figure D17 – CapMetro Lessee Freight Cars Interfaces	
Figure D18 – CapMetro Multimodal Center Interfaces	
Figure D19 - CapMetro Parking Facility Equipment Interfaces	
Figure D20 – CapMetro RAPID Vehicles Interfaces	
Figure D21 - CapMetro Security Monitoring Field Equipment Interfaces	
Figure D22 – CapMetro STS Operations Center Interfaces	
Figure D23 – CapMetro STS Vehicles Interfaces	
Figure D24 – CapMetro Transit Kiosks Interfaces	
Figure D25 – CapMetro Transit Police Interfaces	
Figure D26 – CapMetro Vehicle Maintenance Garage Interfaces	
Figure D27 – CapMetro Wayside Equipment Interfaces	D-46
Figure D28 – CapMetro Website Interfaces	
Figure D29 – CARTS Barrier System Interfaces.	
Figure D30 – CARTS Demand Response Vehicles Interfaces	D-49
Figure D31 – CARTS DMS Interfaces	
Figure D32 – CARTS Fixed Route Vehicles Interfaces	
Figure D33 – CARTS Maintenance Garage Interfaces.	
Figure D34 – CARTS Parking Facility Equipment Interfaces.	
Figure D35 – CARTS Security Monitoring Field Equipment Interfaces	
Figure D36 – CARTS Transit Kiosks Interfaces	
Figure D37 – CARTS Transit Operations Center Interfaces	
Figure D38 – CARTS Transit Police Interfaces	
Figure D39 – CARTS Website Interfaces.	
Figure D40 – Cellular Communications Device Systems Interfaces	
Figure D41 – City of Austin Air Quality Division Interfaces	
Figure D42 – City of Austin Asset Management System Interfaces	
Figure D43 – City of Austin CCTV Interfaces	
Figure D44 – City of Austin Convention and Visitors Bureau Interfaces	
Figure D45 – City of Austin Crash Records Database Interfaces.	
Figure D46 – City of Austin DMS Interfaces	D-08
Figure D47 – City of Austin Emissions Monitoring Field Equipment Interfaces	
Figure D48 – City of Austin Fire Vehicles Interfaces	
Figure D49 – City of Austin Fleet Services Interfaces	
Figure D50 – City of Austin Flood Closure Gates Interfaces	
Figure D51 - City of Austin Flood Detectors Interfaces	D-/3





	D 74
Figure D52 – City of Austin ITS Field Equipment Interfaces	
Figure D53 – City of Austin Pavement Management System Interfaces	
Figure D54 – City of Austin Permit Issuing Department Interfaces	
Figure D55 – City of Austin Permitting System Interfaces	
Figure D56 – City of Austin Police Vehicles Interfaces	
Figure D57 – City of Austin Public Information Office Interfaces	
Figure D58 – City of Austin Public Works Dispatch Interfaces	
Figure D59 - City of Austin Public Works Vehicles Interfaces	
Figure D60 - City of Austin School Programmable Flasher System Interfaces	
Figure D61 – City of Austin TMC Interfaces	D-86
Figure D62 – City of Austin Traffic Database Interfaces	D-91
Figure D63 – City of Austin Traffic Signals Interfaces	D-92
Figure D64 – City of Austin Watershed Protection Interfaces	D-93
Figure D65 – City of Austin Website Interfaces	
Figure D66 - City of Austin/Travis County 911 Dispatch Center (CTECC) Interfaces	
Figure D67 - City of Austin/Travis County Radio Systems Interfaces	
Figure D68 – City of Cedar Park CCTV Interfaces	
Figure D69 – City of Cedar Park DMS Interfaces	
Figure D70 – City of Cedar Park ITS Field Equipment Interfaces	
Figure D71 – City of Cedar Park Public Information Office Interfaces	
Figure D72 – City of Cedar Park School Programmable Flasher Systems Interfaces	
Figure D72 – City of Cedar Park TOC Interfaces	
Figure D74 – City of Cedar Park Traffic Signals Interfaces	
Figure D75 – City of Georgetown CCTV Interfaces	
Figure D75 – City of Georgetown CCTV interfaces	
Figure D77 – City of Georgetown Flood Closure Gates Interfaces	
Figure D78 – City of Georgetown Flood Detectors Interfaces	
Figure D79 – City of Georgetown ITS Field Equipment Interfaces	
Figure D80 – City of Georgetown Public Information Office Interfaces	
Figure D81 – City of Georgetown School Programmable Flasher Systems Interfaces	
Figure D82 – City of Georgetown TOC Interfaces	
Figure D83 – City of Georgetown Traffic Signals Interfaces	
Figure D84 – City of Round Rock CCTV Interfaces	
Figure D85 – City of Round Rock Communications Center Interfaces	
Figure D86 - City of Round Rock Convention and Visitors Bureau Interfaces	
Figure D87 - City of Round Rock Crash Records Database Interfaces	
Figure D88 – City of Round Rock DMS Interfaces	
Figure D89 – City of Round Rock EOC Interfaces	
Figure D90 - City of Round Rock Equipment Repair Facility Interfaces	
Figure D91 – City of Round Rock Fire Vehicles Interfaces	D-141
Figure D92 – City of Round Rock Flood Closure Gates Interfaces	D-142
Figure D93 – City of Round Rock Flood Detectors Interfaces	D-143
Figure D94 – City of Round Rock ITS Field Equipment Interfaces	D-144
Figure D95 - City of Round Rock Pavement Management System Interfaces	
Figure D96 – City of Round Rock Permitting System Interfaces	
Figure D97 – City of Round Rock Police Vehicles Interfaces	
Figure D98 – City of Round Rock Public Information Office Interfaces	
Figure D99 – City of Round Rock Public Works Dispatch Interfaces	
Figure D100 – City of Round Rock Public Works Vehicles Interfaces	
Figure D101 – City of Round Rock School Programmable Flasher Systems Interfaces	
Figure D102 – City of Round Rock TMC Interfaces	D-155
0 ··· · · · · · · · · · · · · · · · · ·	





Figure D103 – City of Round Rock Traffic Signals Interfaces.	D-160
Figure D104 – City of Round Rock Website Interfaces	
Figure D105 – City of San Marcos CCTV Interfaces	
Figure D106 - City of San Marcos DMS Interfaces	
Figure D107 – City of San Marcos Flood Detectors Interfaces	
Figure D108 - City of San Marcos ITS Field Equipment Interfaces	
Figure D109 - City of San Marcos Public Information Office Interfaces	
Figure D110 - City of San Marcos School Programmable Flasher Systems Interfaces	
Figure D111 – City of San Marcos TOC Interfaces	
Figure D112 – City of San Marcos Traffic Signals Interfaces	
Figure D113 – Commercial Vehicles Interfaces	
Figure D114 – County Asset Management System Interfaces	
Figure D115 – County EOC Interfaces.	D-175
Figure D116 – County Equipment Repair Garage Interfaces	
Figure D117 – County ITS Field Equipment Interfaces	
Figure D118 – County Maintenance and Construction Operations Dispatch Interfaces	D-183
Figure D119 – County Maintenance and Construction Vehicles Interfaces	
Figure D120 – County Public Safety Dispatch and PSAP Interfaces	
Figure D121 – County Public Safety Vehicles Interfaces	
Figure D122 – CTRMA CCTV Interfaces.	
Figure D122 – CTRMA DMS Interfaces	
Figure D124 – CTRMA Field Sensors Interfaces.	
Figure D125 – CTRMA Operations Center Interfaces	
Figure D126 – CTRMA Toll Collection SmartHUB Interfaces	
Figure D127 – CTRMA Toll Plazas Interfaces	
Figure D128 – CTRMA Toll Reconciliation Office Interfaces	
Figure D129 – CTRMA Website Interfaces	
Figure D129 – DPS and Other Public Safety Spectrum Systems Interfaces	
Figure D131 – DPS Communications Interfaces	
Figure D132 – DPS Emergency Vehicles Interfaces	
Figure D132 – D13 Enlegency veneces interfaces	
Figure D134 – Hays County Radio Systems Interfaces.	
Figure D135 – Independent School District Buses Interfaces	
Figure D136 – Independent School District Duses interfaces	
Figure D137 – Independent School District Police Interfaces	
Figure D138 – Intercity Buses Interfaces	
Figure D139 – Intercity Duses Interfaces.	
Figure D140 – LCRA Flood Monitoring Center Interfaces	
Figure D141 – LCRA Flood Monitoring Field Equipment Interfaces	
Figure D142 – LCRA Radio Systems Interfaces	
Figure D142 – Local Print and Broadcast Media Interfaces	
Figure D144 – Municipal Asset Management System Interfaces	
Figure D145 – Municipal Convention and Visitors Bureau Interfaces	D-226
Figure D146 – Municipal EOCs Interfaces	
Figure D140 – Municipal Equipment Repair Garage Interfaces	
Figure D147 – Municipal Equipment Repair Garage Interfaces	
Figure D148 – Municipal ITS Field Equipment Interfaces	
Figure D149 – Municipal or County Permitting System Interfaces	
Figure D150 – Municipal Or County Fernituing System Interfaces	
Figure D151 – Municipal Public Information Office Interfaces	
Figure D152 – Municipal Public Information Office Interfaces	
Figure D155 – Municipal Fublic Safety Dispatch and FSAF Interfaces	D-243





Figure D154 – Municipal Public Safety Vehicles Interfaces	D-249
Figure D155 – Municipal PWD Interfaces	
Figure D156 – Municipal PWD Vehicles Interfaces	
Figure D157 – Municipal School Programmable Flasher Systems Interfaces	
Figure D158 – Municipal Traffic Database Interfaces	
Figure D159 – Municipal Traffic Operations Center Interfaces	
Figure D160 – Municipal Website Interfaces	
Figure D161 – Municipal/County Crash Records Database Interfaces	
Figure D162 – National Weather Service Interfaces	
Figure D162 – National Weather Service interfaces	
Figure D164 – Other 900 MHz Communications Systems Interfaces	
Figure D165 – Private Concierge Service Provider Interfaces	
Figure D166 – Private Fleet Management Systems Interfaces	
Figure D100 – Private Freet Management Systems Interfaces	
Figure D168 – Private Tow/Wrecker Dispatch Interfaces	
Figure D169 – Private Tow/Wrecker Vehicles Interfaces	
Figure D170 – Private Transportation Provider Demand Response Vehicles Interfaces	
Figure D171 – Private Transportation Provider Fixed Route Vehicles Interfaces	
Figure D172 – Private Transportation Provider Kiosks Interfaces	
Figure D173 – Private Transportation Provider Operations Interfaces.	
Figure D174 – Private Transportation Provider Operations Website Interfaces	D-280
Figure D175 – Private Travelers Personal Computing Devices Interfaces	
Figure D176 – Private Vehicles Interfaces	
Figure D177 – Public/Private Ambulance Dispatch Interfaces	
Figure D178 – Public/Private Ambulance Vehicles Interfaces	
Figure D179 – Radio System Subscribers Interfaces	
Figure D180 – Rail Operations Centers Interfaces	
Figure D181 – Rail Operators Rail Cars Interfaces	
Figure D182 – Rail Operators Wayside Equipment Interfaces	
Figure D183 – Regional Medical Centers Interfaces	
Figure D184 – Regional Smart Card Interfaces	
Figure D185 – Regional Utility Companies Interfaces	
Figure D186 – Rural Fire Department Dispatch Interfaces	
Figure D187 – Rural Fire Department Vehicles Interfaces	
Figure D188 – Service Agencies Interfaces	D-297
Figure D189 – Special Event Sponsors and Promoters Interfaces	D-298
Figure D190 - State Office of Emergency Management Interfaces	D-299
Figure D191 – Statewide Crash Records Information System Interfaces	D-300
Figure D192 – Statewide EOC Interfaces	
Figure D193 – Statewide Toll Collection SmartHUB Interfaces	D-302
Figure D194 – TCEQ Field Emissions Monitors Interfaces	D-303
Figure D195 – TCEQ Monitoring Operations Section Interfaces	D-304
Figure D196 – TCEQ State Headquarters Interfaces	
Figure D197 – Texas DEM Disaster District Information System Interfaces	
Figure D198 – Toll Payment Device Interfaces.	
Figure D199 – Travis County Equipment Repair Garage Interfaces	
Figure D200 – Travis County Maintenance and Construction Operations Dispatch Interfaces	
Figure D201 – Travis County Maintenance and Construction Vehicles Interfaces	
Figure D202 – Travis County Public Safety Vehicles Interfaces	
Figure D203 – TxDOT 511 System Interfaces	
Figure D204 – TxDOT Austin District Area Engineers Office Interfaces	





Figure D205 – TxDOT Austin District CCTV Interfaces	D-319
Figure D206 – TxDOT Austin District DMS Interfaces.	D-320
Figure D207 – TxDOT Austin District Field Sensors Interfaces	D-321
Figure D208 – TxDOT Austin District Flood Detectors Interfaces	
Figure D209 – TxDOT Austin District HAR Interfaces	
Figure D210 – TxDOT Austin District HERO Vehicles Interfaces.	
Figure D211 – TxDOT Austin District Historical Traffic Database Interfaces	
Figure D212 – TxDOT Austin District ITS Field Equipment Interfaces	
Figure D213 – TxDOT Austin District Lane Control Signals Interfaces.	
Figure D214 - TxDOT Austin District Maintenance and Construction Vehicles Interfaces	D-328
Figure D215 – TxDOT Austin District Maintenance Office Interfaces.	
Figure D216 – TxDOT Austin District Maintenance Sections Dispatch Interfaces	
Figure D217 – TxDOT Austin District Mechanic Shop Interfaces	
Figure D218 – TxDOT Austin District Pavement Management System Interfaces	
Figure D219 – TxDOT Austin District Public Information Office Interfaces	
Figure D220 – TxDOT Austin District Public Transportation Management System (PTMS) Interfaces	
Figure D221 – TxDOT Austin District Roadway Data Collection System Interfaces	
Figure D222 – TxDOT Austin District RWIS Interfaces	
\Figure D223 – TxDOT Austin District Security Monitoring Field Equipment Interfaces	
Figure D224 – TxDOT Austin District Signal Server Interfaces	
Figure D225 – TxDOT Austin District Signals Interfaces.	
Figure D226 – TxDOT Austin District TMC (CTECC) Interfaces	
Figure D227 – TxDOT Austin District Website Interfaces	
Figure D228 – TxDOT Austin District Work Zone Equipment Interfaces	
Figure D229 – TxDOT BRINSAP Interfaces	
Figure D230 – TxDOT Central Permitting Office Interfaces	
Figure D231 – TxDOT Demand Response Transit Intake Center Interfaces	
Figure D232 – TxDOT Highway Conditions Reporting System Interfaces	
Figure D233 – TxDOT Motor Carrier Routing Information Interfaces	
Figure D234 – TxDOT Other District Maintenance Sections Dispatch Interfaces	
Figure D235 – TxDOT Other District TMCs Interfaces.	
Figure D236 – TxDOT Other Permitting Systems Interfaces	
Figure D237 – TxDOT Rest Area/Visitor Center/Truck Stop/Service Plaza Kiosks Interfaces	
Figure D238 – TxDOT San Antonio District TMC (TransGuide) Interfaces	
Figure D239 – TxDOT Statewide Emergency Management Coordinator Interfaces	
Figure D240 – TxDOT Statewide Pavement Management System Interfaces	
Figure D241 – TxDOT Statewide Roadway Data Collection System Interfaces	
Figure D242 – TxDOT TTA CCTV Interfaces	
Figure D243 – TxDOT TTA Customer Service Center Interfaces	
Figure D244 – TxDOT TTA DMS Interfaces	
Figure D245 – TxDOT TTA Field Sensors Interfaces.	
Figure D246 – TxDOT TTA Toll Collection SmartHUB Interfaces	
Figure D247 – TxDOT TTA Toll Collection Website Interfaces	
Figure D248 – TxDOT TTA Toll Plazas Interfaces	
Figure D249 – USGS Flood Monitoring Center Interfaces	
Figure D250 – USGS Flood Monitoring Devices Interfaces	
Figure D250 – USOS Flood Monitoring Devices interfaces	
Figure D252 – UT Police Dispatch Interfaces	
Figure D252 – UT Police Dispatch Interfaces	
Figure D253 – OT Fonce Vencies interfaces	
Figure D255 – Williamson County Emergency Communications Center Interfaces Figure D255 – Williamson County EOC Interfaces	
Figure D255 – williamson County EOC Interfaces	D-200

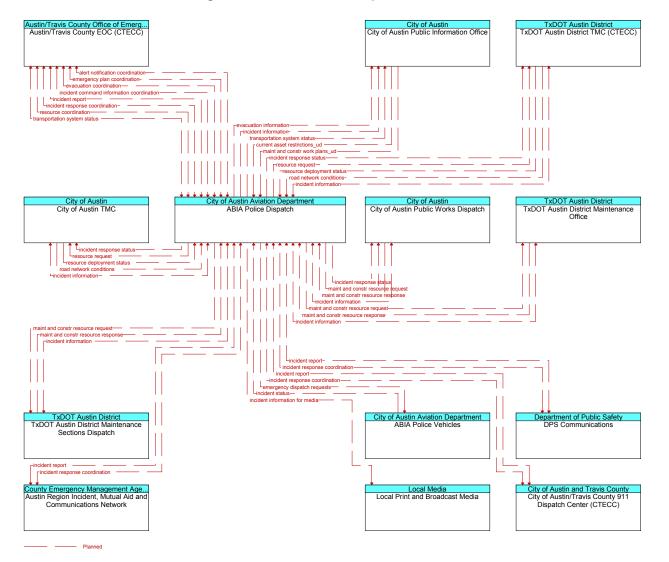




Figure D256 – Williamson County Equipment Repair Facility Interfaces	D-397
Figure D257 - Williamson County Maintenance and Construction Operations Interfaces	D-398
Figure D258 – Williamson County Maintenance and Construction Vehicles Interfaces	D-404
Figure D259 - Williamson County Public Safety Vehicles Interfaces	D-405
Figure D260 - Williamson County Radio Systems Interfaces	D-406





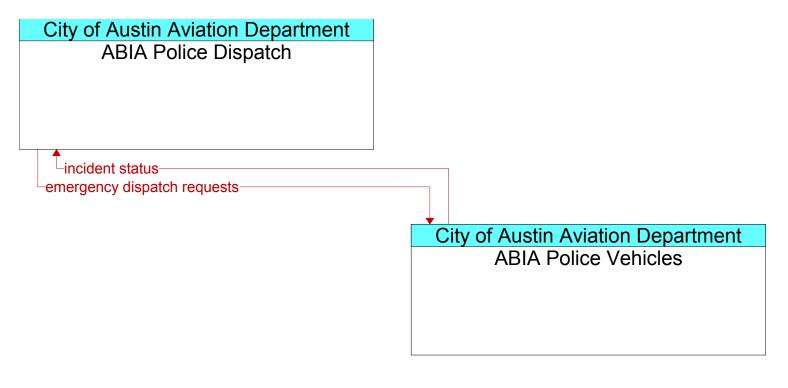


#### Figure D1 – ABIA Police Dispatch Interfaces





#### Figure D2 – ABIA Police Vehicles Interfaces

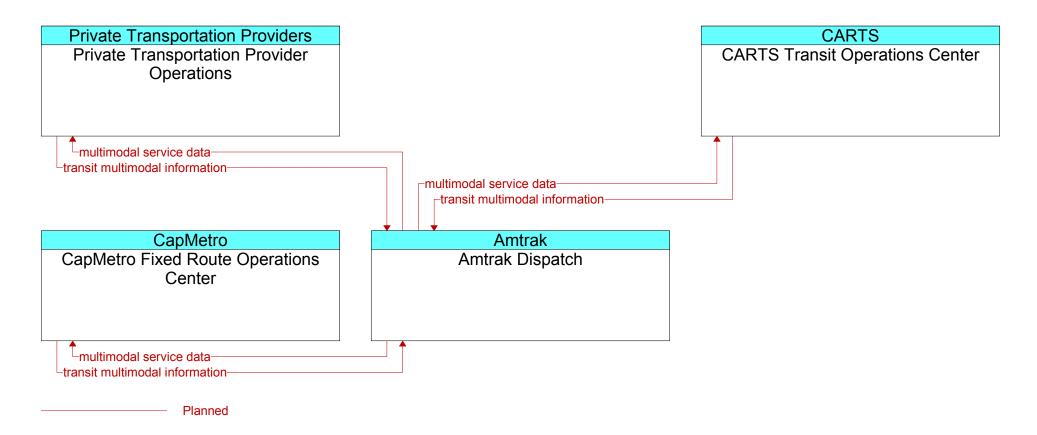


Planned





#### Figure D3 – Amtrak Dispatch Interfaces







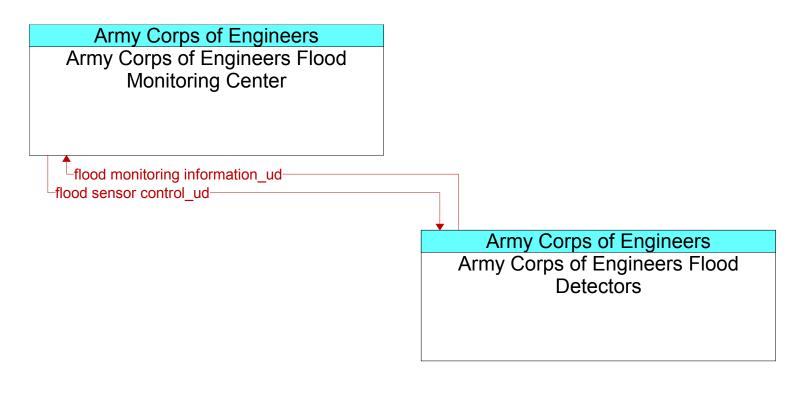
#### City of Austin City of Austin Traffic Database Capital Area MPO **TxDOT Austin District** TxDOT Austin District Roadway Data Capital Area MPO Archive Collection System archive analysis requests--archived data product requestsarchive analysis results--archive request confirmation -archived data productsarchived data product requests archived data products -archived data product requests -archived data products TxDOT Austin District TxDOT Austin District Public TxDOT Austin District TxDOT Austin District Pavement TxDOT Austin District TxDOT Austin District Historical Traffic Archive Data Users Archive Data Users Transportation Management System (PTMS) Database Management System Larchived data product requests archived data products Larchived data product requests -archived data productsarchived data product requests archived data products archived data product requests archived data productsarchived data product requests archived data product requests-Department of Public Safety City of Round Rock Statewide Crash Records Information City of Round Rock Pavement System Management System rarchived data product requests-City of Austin Municipalities City of Austin Pavement Management System Municipal Pavement Management System – — Planned

#### Figure D4 – Archive Data Users Interfaces





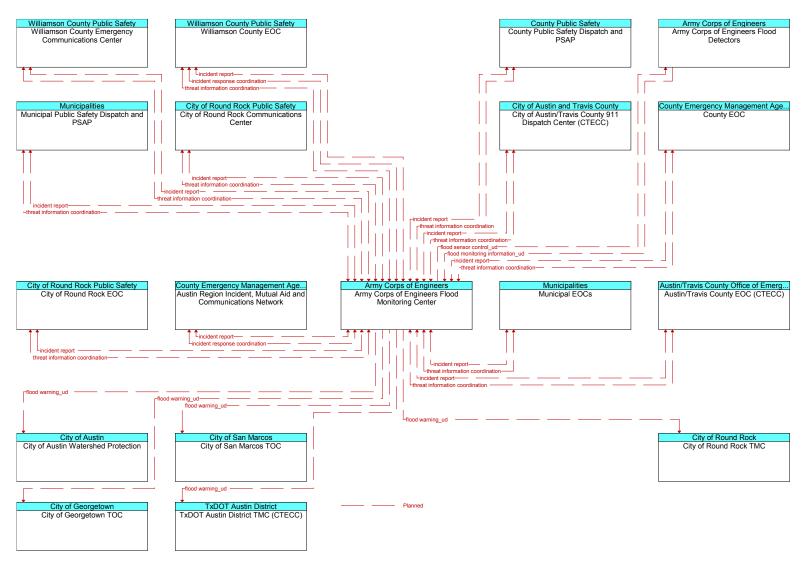
#### Figure D5 – Army Corps of Engineers Flood Detectors Interfaces



Planned





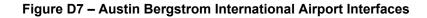


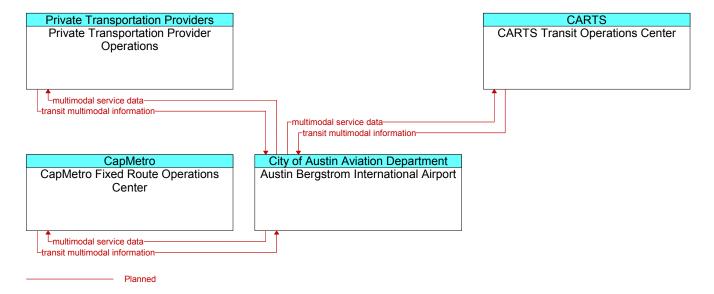
#### Figure D6 – Army Corps of Engineers Flood Monitoring Center Interfaces

01/31/07



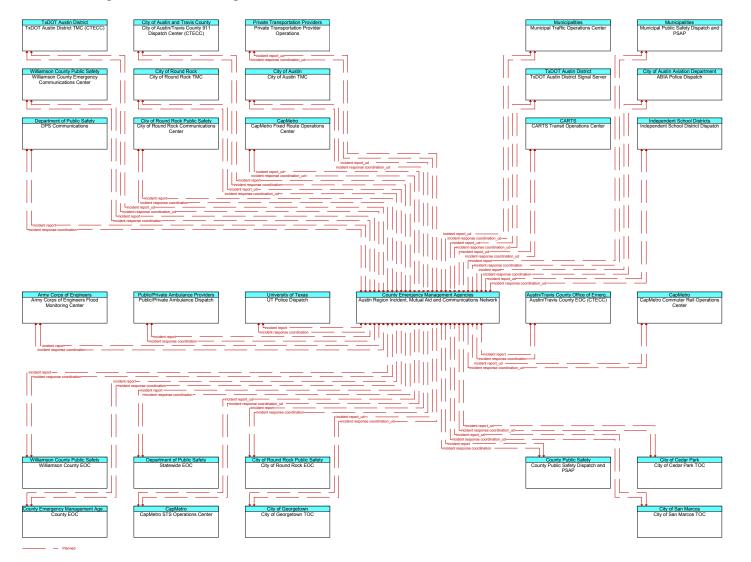










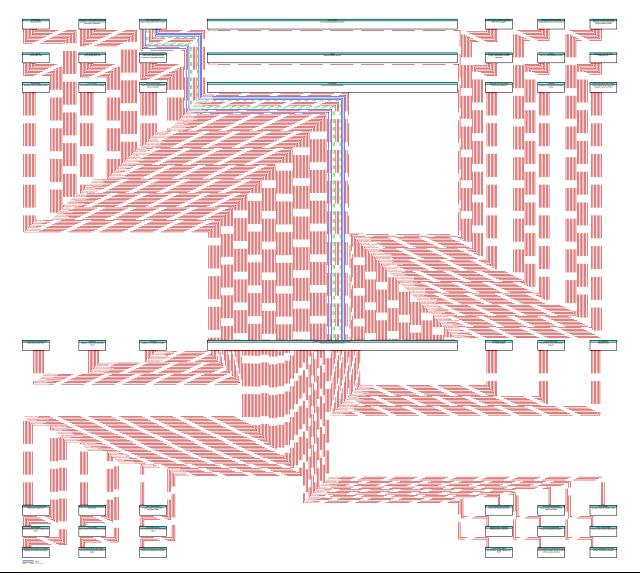


#### Figure D8 – Austin Region Incident, Mutual Aid and Communications Network Interfaces





### Figure D9 – Austin/Travis County EOC (CTECC) Interfaces







Source Element	Destination Element	Flow	Status
Austin/Travis County EOC (CTECC)	ABIA Police Dispatch	alert notification coordination	Planned
		emergency plan coordination	Planned
		evacuation coordination	Planned
		incident command information coordination	Planned
		incident report	Planned
		incident response coordination	Planned
		resource coordination	Planned
		transportation system status	Planned
	Army Corps of Engineers Flood Monitoring Center	incident report	Planned
		threat information coordination	Planned
	Austin Region Incident, Mutual Aid and	incident report	Planned
	Communications Network	incident response coordination	Planned
	CapMetro Commuter Rail Operations Center	emergency plan coordination	Planned
		emergency transit service request	Planned
		evacuation information	Planned
		incident response status	Planned
		transportation system status	Planned
	CapMetro Fixed Route Operations Center	emergency plan coordination	Planned
		emergency transit service request	Planned
		evacuation information	Planned
		incident response status	Planned
		transportation system status	Planned
	CapMetro STS Operations Center	emergency plan coordination	Planned
		emergency transit service request	Planned
		evacuation information	Planned
		incident response status	Planned
		transportation system status	Planned

01/31/07





Source Element	Destination Element	Flow	Status
Austin/Travis County EOC (CTECC) (continued)	CARTS Transit Operations Center	emergency plan coordination	Planned
		emergency transit service request	Planned
		evacuation information	Planned
		incident response status	Planned
		transportation system status	Planned
	City of Austin Public Information Office	evacuation information	Planned
		incident information	Planned
		transportation system status	Planned
	City of Austin Public Works Dispatch	alert notification	Planned
		emergency plan coordination	Planned
		evacuation information	Planned
		incident response status	Planned
		maint and constr resource request	Planned
		transportation system status	Planned
	City of Austin TMC	alert notification	Planned
		emergency plan coordination	Planned
		evacuation information	Planned
		resource request	Planned
		transportation system status	Planned
	City of Austin/Travis County 911 Dispatch Center	alert notification coordination	Planned
	(CTECC)	emergency plan coordination	Planned
		evacuation coordination	Planned
		incident command information coordination	Planned
		incident report	Planned
		incident response coordination	Planned
		resource coordination	Planned
		transportation system status	Planned





Source Element	Destination Element	Flow	Status
Austin/Travis County EOC (CTECC) (continued)	City of Round Rock Communications Center	alert notification coordination	Planned
		incident report	Planned
		incident response coordination	Planned
		transportation system status	Planned
	City of Round Rock EOC	alert notification coordination	Planned
		emergency plan coordination	Planned
		evacuation coordination	Planned
		incident command information coordination	Planned
		incident report	Planned
		incident response coordination	Planned
		resource coordination	Planned
		transportation system status	Planned
	City of Round Rock Public Information Office	evacuation information	Planned
		incident information	Planned
		transportation system status	Planned
	City of Round Rock Public Works Dispatch	alert notification	Planned
		emergency plan coordination	Planned
		evacuation information	Planned
		maint and constr resource request	Planned
	City of Round Rock TMC	alert notification	Planned
		emergency plan coordination	Planned
		evacuation information	Planned
		resource request	Planned
		transportation system status	Planned
	County EOC	emergency plan coordination	Planned
		incident command information coordination	Planned
		incident report	Planned
		incident response coordination	Planned





Source Element	Destination Element	Flow	Status
Austin/Travis County EOC (CTECC) (continued)	County EOC (continued)	resource coordination	Planned
		transportation system status	Planned
	County Public Safety Dispatch and PSAP	incident report	Planned
		incident response coordination	Planned
	DPS Communications	alert notification coordination	Planned
		emergency plan coordination	Planned
		evacuation coordination	Planned
		incident command information coordination	Planned
		incident report	Planned
		incident response coordination	Planned
		resource coordination	Planned
		transportation system status	Planned
	Independent School District Dispatch	emergency plan coordination	Planned
		emergency transit service request	Planned
		evacuation information	Planned
		incident response status	Planned
		transportation system status	Planned
	LCRA Flood Monitoring Center	incident report	Planned
		incident response coordination	Planned
	Local Print and Broadcast Media	incident information for media	Planned
	Municipal EOCs	alert notification coordination	Planned
		emergency plan coordination	Planned
		evacuation coordination	Planned
		incident command information coordination	Planned
		incident response coordination	Planned
		resource coordination	Planned
		transportation system status	Planned





Source Element	Destination Element	Flow	Status
Austin/Travis County EOC (CTECC) (continued)	Municipal Public Information Office	evacuation information	Planned
		incident information	Planned
		transportation system status	Planned
	Municipal Public Safety Dispatch and PSAP	alert notification coordination	Planned
		emergency plan coordination	Planned
		evacuation coordination	Planned
		incident report	Planned
		incident response coordination	Planned
		transportation system status	Planned
	Municipal PWD	alert notification	Planned
		emergency plan coordination	Planned
		evacuation information	Planned
		incident response status	Planned
		maint and constr resource request	Planned
		transportation system status	Planned
	Municipal Traffic Operations Center	alert notification	Planned
		emergency plan coordination	Planned
		evacuation information	Planned
		resource request	Planned
		transportation system status	Planned
	Private Concierge Service Provider	emergency plan coordination	Planned
		evacuation coordination	Planned
		transportation system status	Planned
	Private Tow/Wrecker Dispatch	incident report	Planned
		incident response coordination	Planned
	Private Transportation Provider Operations	emergency plan coordination	Planned
		emergency transit service request	Planned
		evacuation information	Planned





Source Element	Destination Element	Flow	Status
Austin/Travis County EOC (CTECC) (continued)	Private Transportation Provider Operations	incident response status	Planned
	(continued)	transportation system status	Planned
	Public/Private Ambulance Dispatch	emergency plan coordination	Planned
		incident command information coordination	Planned
		incident report	Planned
		incident response coordination	Planned
		resource coordination	Planned
		transportation system status	Planned
	Regional Utility Companies	incident information	Planned
		incident response status	Planned
	Rural Fire Department Dispatch	incident report	Planned
		incident response coordination	Planned
	Statewide EOC	alert notification coordination	Planned
		emergency plan coordination	Planned
		evacuation coordination	Planned
		incident command information coordination	Planned
		incident report	Planned
		incident response coordination	Planned
		resource coordination	Planned
		transportation system status	Planned
	Travis County Maintenance and Construction	alert notification	Planned
	Operations Dispatch	emergency plan coordination	Planned
		evacuation information	Planned
		incident response status	Planned
		maint and constr resource request	Planned
		transportation system status	Planned





Source Element	Destination Element	Flow	Status
Austin/Travis County EOC (CTECC) (continued)	TxDOT Austin District Maintenance Sections Dispatch	alert notification	Planned
		emergency plan coordination	Planned
		evacuation information	Planned
		incident response status	Planned
		maint and constr resource request	Planned
		transportation system status	Planned
	TxDOT Austin District Public Information Office	evacuation information	Planned
		incident information	Planned
		transportation system status	Planned
	TxDOT Austin District Signal Server	emergency plan coordination	Planned
		evacuation information	Planned
	TxDOT Austin District TMC (CTECC)	alert notification	Planned
		emergency plan coordination	Planned
		evacuation information	Planned
		incident information	Existing
		incident response status	Existing
		remote surveillance control	Existing
		resource request	Existing/ Planned
		transportation system status	Planned
	UT Police Dispatch	alert notification coordination	Planned
		emergency plan coordination	Planned
		evacuation coordination	Planned
		incident command information coordination	Planned
		incident report	Planned
		incident response coordination	Planned
		resource coordination	Planned
		transportation system status	Planned



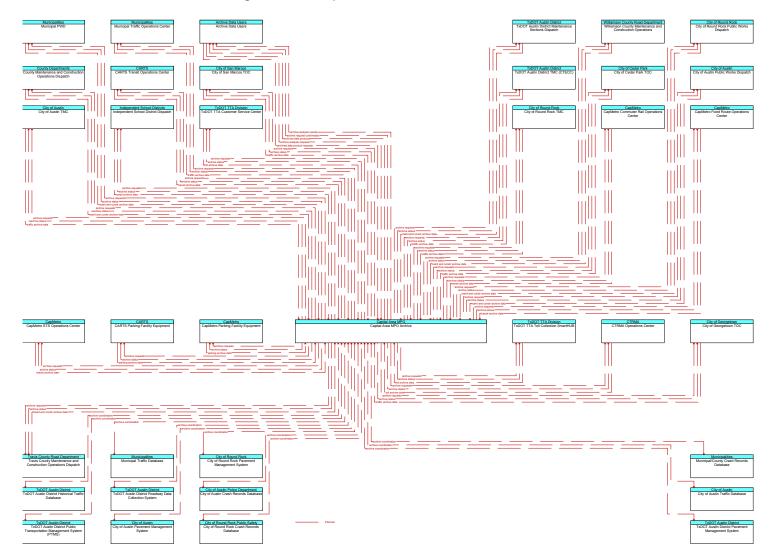


Source Element	Destination Element	Flow	Status
Austin/Travis County EOC (CTECC) (continued)	Williamson County Emergency Communications Center	alert notification coordination	Planned
		emergency plan coordination	Planned
		evacuation coordination	Planned
		incident command information coordination	Planned
		incident report	Planned
		incident response coordination	Planned
		resource coordination	Planned
		transportation system status	Planned
	Williamson County EOC	emergency plan coordination	Planned
		evacuation coordination	Planned
		incident command information coordination	Planned
		incident report	Planned
		incident response coordination	Planned
		resource coordination	Planned
		transportation system status	Planned
	Williamson County Maintenance and Construction Operations	alert notification	Planned
		emergency plan coordination	Planned
		evacuation information	Planned
		incident response status	Planned
		maint and constr resource request	Planned
		transportation system status	Planned





#### Figure D10 – Capital Area MPO Archive Interfaces



D-18

01/31/07





Source Element	Destination Element	Flow	Status
Capital Area MPO Archive	Archive Data Users	archive analysis results	Planned
		archive request confirmation	Planned
		archived data products	Planned
	CapMetro Commuter Rail Operations Center	archive requests	Planned
		archive status	Planned
	CapMetro Fixed Route Operations Center	archive requests	Planned
		archive status	Planned
	CapMetro Parking Facility Equipment	archive requests	Planned
		archive status	Planned
	CapMetro STS Operations Center	archive requests	Planned
		archive status	Planned
	CARTS Parking Facility Equipment	archive requests	Planned
		archive status	Planned
	CARTS Transit Operations Center	archive requests	Planned
		archive status	Planned
	City of Austin Crash Records Database	archive coordination	Planned
	City of Austin Pavement Management System	archive coordination	Planned
	City of Austin Public Works Dispatch	archive requests	Planned
		archive status	Planned
	City of Austin TMC	archive requests	Planned
		archive status	Planned
	City of Austin Traffic Database	archive coordination	Planned
	City of Cedar Park TOC	archive requests	Planned
		archive status	Planned
	City of Georgetown TOC	archive requests	Planned
		archive status	Planned
	City of Round Rock Crash Records Database	archive coordination	Planned





Source Element	Destination Element	Flow	Status
Capital Area MPO Archive (continued)	City of Round Rock Pavement Management System	archive coordination	Planned
	City of Round Rock Public Works Dispatch	archive requests	Planned
		archive status	Planned
	City of Round Rock TMC	archive requests	Planned
		archive status	Planned
	City of San Marcos TOC	archive requests	Planned
		archive status	Planned
	County Maintenance and Construction Operations	archive requests	Planned
	Dispatch	archive status	Planned
	CTRMA Operations Center	archive requests	Planned
		archive status	Planned
	Independent School District Dispatch	archive requests	Planned
		archive status	Planned
	Municipal PWD	archive requests	Planned
		archive status	Planned
	Municipal Traffic Database	archive coordination	Planned
	Municipal Traffic Operations Center	archive requests	Planned
		archive status	Planned
	Municipal/County Crash Records Database	archive coordination	Planned
	Travis County Maintenance and Construction	archive requests	Planned
	Operations Dispatch	archive status	Planned
	TxDOT Austin District Historical Traffic Database	archive coordination	Planned
	TxDOT Austin District Maintenance Sections	archive requests	Planned
	Dispatch	archive status	Planned
	TxDOT Austin District Pavement Management System	archive coordination	Planned
	TxDOT Austin District Public Transportation Management System (PTMS)	archive coordination	Planned



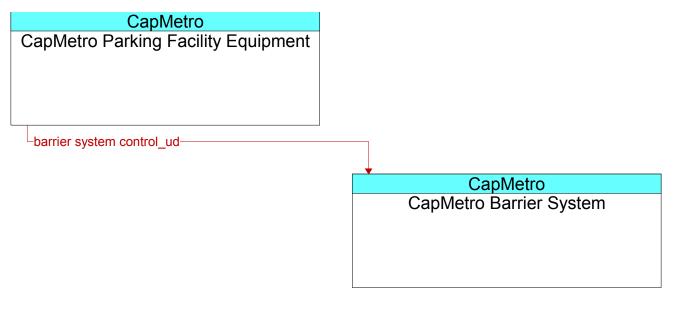


Source Element	Destination Element	Flow	Status
Capital Area MPO Archive (continued)	TxDOT Austin District Roadway Data Collection System	archive coordination	Planned
	TxDOT Austin District TMC (CTECC)	archive requests	Planned
		archive status	Planned
	TxDOT TTA Customer Service Center	archive requests	Planned
		archive status	Planned
	TxDOT TTA Toll Collection SmartHUB	archive requests	Planned
		archive status	Planned
	Williamson County Maintenance and Construction	archive requests	Planned
	Operations	archive status	Planned





#### Figure D11 – CapMetro Barrier System Interfaces

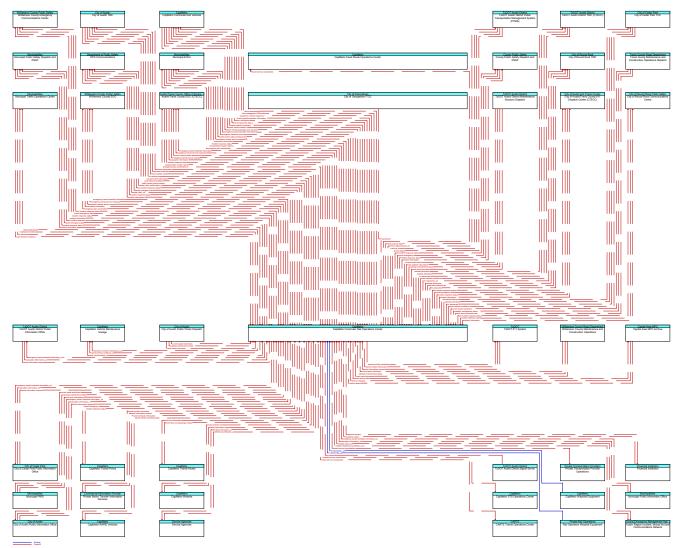


— Planned









Austin Region Regional ITS Architecture Appendix D





Source Element	Destination Element	Flow	Status
CapMetro Commuter Rail Operations Center	Austin Region Incident, Mutual Aid and Communications Network	incident report_ud	Planned
		incident response coordination_ud	Planned
	Austin/Travis County EOC (CTECC)	emergency plan coordination	Planned
		emergency transit schedule information	Planned
		emergency transit service response	Planned
		transit system status assessment	Planned
	Capital Area MPO Archive	transit archive data	Planned
	CapMetro Commuter Rail Vehicles	alarm acknowledge	Planned
		fare management information	Planned
		request for vehicle measures	Planned
		transit vehicle operator information	Planned
	CapMetro Fixed Route Operations Center	transit service coordination	Planned
	CapMetro RAPID Vehicles	transit schedule information	Planned
	CapMetro STS Operations Center	transit service coordination	Planned
	CapMetro Transit Kiosks	transit fare information	Planned
	CapMetro Transit Police	transit emergency data	Planned
	CapMetro Vehicle Maintenance Garage	request for vehicle maintenance_ud	Planned
		transit vehicle conditions_ud	Planned
	CapMetro Website	transit and fare schedules	Planned
	CARTS Transit Operations Center	transit service coordination	Planned
	City of Austin Public Information Office	emergency transit schedule information_ud	Planned
	City of Austin TMC	railroad advisories	Planned
		railroad schedules	Planned
		transit system data	Planned
	City of Austin/Travis County 911 Dispatch Center	incident information	Planned
	(CTECC)	rail incident response status	Planned
		transit emergency data	Planned





Source Element	Destination Element	Flow	Status
CapMetro Commuter Rail Operations Center (continued)	City of Cedar Park Public Information Office	emergency transit schedule information_ud	Planned
	City of Cedar Park TOC	railroad advisories	Planned
		railroad schedules	Planned
	City of Round Rock Communications Center	incident information	Planned
		rail incident response status	Planned
	City of Round Rock TMC	hri advisories_ud	Planned
		railroad advisories	Planned
		railroad schedules	Planned
	County Public Safety Dispatch and PSAP	incident information	Planned
		rail incident response status	Planned
		transit emergency data	Planned
	DPS Communications	amber alert confirmation_ud	Planned
		incident information	Planned
		rail incident response status	Planned
		transit emergency data	Planned
	Financial Institution	payment request	Planned
	Municipal EOCs	emergency plan coordination	Planned
		emergency transit schedule information	Planned
		emergency transit service response	Planned
		transit system status assessment	Planned
	Municipal Public Information Office	emergency transit schedule information_ud	Planned
	Municipal Public Safety Dispatch and PSAP	incident information	Planned
		rail incident response status	Planned
		transit emergency data	Planned
	Municipal Traffic Operations Center	railroad advisories	Planned
		railroad schedules	Planned
	Private Sector Traveler Information Services	transit and fare schedules	Planned
	Private Transportation Provider Operations	transit service coordination	Planned



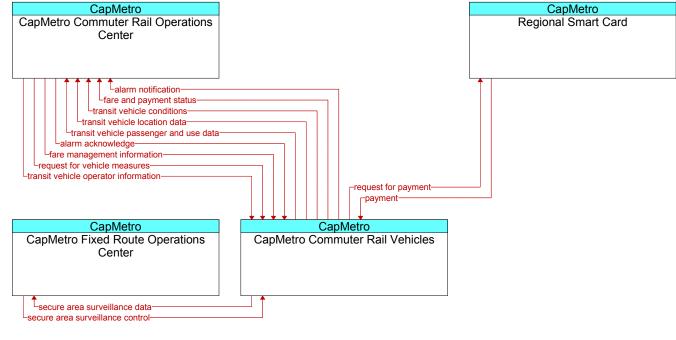


Source Element	Destination Element	Flow	Status
CapMetro Commuter Rail Operations Center	Service Agencies	ridership information_ud	Planned
(continued)	TxDOT 511 System	transit and fare schedules	Planned
		transit incident information	Planned
	TxDOT Austin District Public Information Office	emergency transit schedule information_ud	Planned
	TxDOT Austin District Public Transportation Management System (PTMS)	transit archive data	Planned
	TxDOT Austin District TMC (CTECC)	railroad advisories	Planned
		railroad schedules	Planned
	Williamson County Emergency Communications Center	incident information	Planned
		rail incident response status	Planned
		transit emergency data	Planned
	Williamson County EOC	emergency plan coordination	Planned
		emergency transit schedule information	Planned
		emergency transit service response	Planned







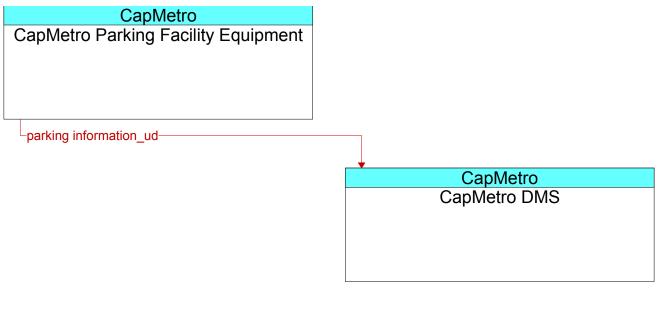


----- Planned





#### Figure D14 – CapMetro DMS Interfaces

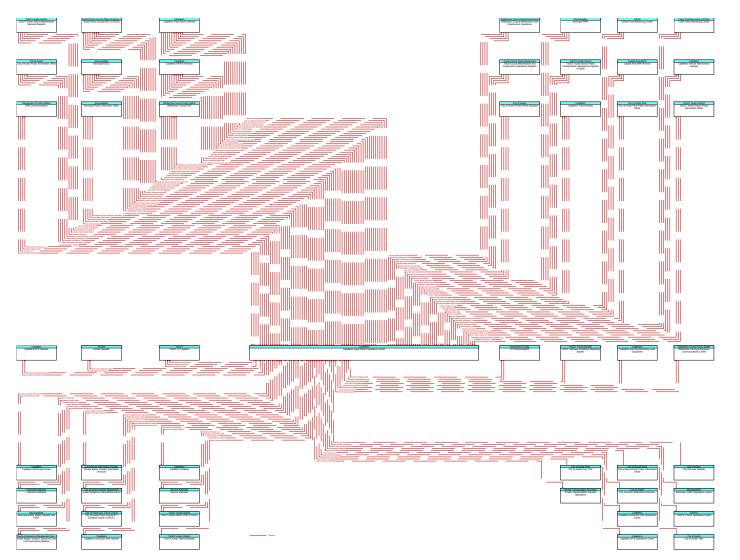


---- Planned













Source Element	Destination Element	Flow	Status
CapMetro Fixed Route Operations Center	Amtrak Dispatch	transit multimodal information	Planned
	Austin Bergstrom International Airport	transit multimodal information	Planned
	Austin Region Incident, Mutual Aid and Communications Network	incident report_ud	Planned
		incident response coordination_ud	Planned
	Austin/Travis County EOC (CTECC)	emergency plan coordination	Planned
		emergency transit schedule information	Planned
		emergency transit service response	Planned
		transit system status assessment	Planned
	Capital Area MPO Archive	transit archive data	Planned
	CapMetro Commuter Rail Operations Center	transit service coordination	Planned
	CapMetro Commuter Rail Vehicles	secure area surveillance control	Planned
	CapMetro Fixed Route Vehicles	alarm acknowledge	Planned
		fare management information	Planned
		request for vehicle measures	Planned
		secure area surveillance control	Planned
		transit vehicle operator information	Planned
	CapMetro Multimodal Center	transit multimodal information	Planned
	CapMetro RAPID Vehicles	alarm acknowledge	Planned
		fare management information	Planned
		request for vehicle measures	Planned
		secure area surveillance control	Planned
		transit vehicle operator information	Planned
	CapMetro Security Monitoring Field Equipment	secure area surveillance control	Planned
	CapMetro STS Operations Center	transit service coordination	Planned
	CapMetro STS Vehicles	secure area surveillance control	Planned
	CapMetro Transit Kiosks	transit fare information	Planned
		transit traveler information	Planned



01/31/07



Source Element	Destination Element	Flow	Status
CapMetro Fixed Route Operations Center (continued)	CapMetro Vehicle Maintenance Garage	request for vehicle maintenance_ud	Planned
		transit vehicle conditions_ud	Planned
	CapMetro Website	transit and fare schedules	Planned
	CARTS Transit Operations Center	transit service coordination	Planned
	City of Austin Public Information Office	emergency transit schedule information_ud	Planned
	City of Austin/Travis County 911 Dispatch Center (CTECC)	transit emergency data	Planned
	City of Cedar Park Public Information Office	emergency transit schedule information_ud	Planned
	DPS Communications	amber alert confirmation_ud	Planned
		transit emergency data	Planned
	Financial Institution	payment request	Planned
	LCRA Flood Monitoring Center	transit emergency data	Planned
	Municipal EOCs	emergency plan coordination	Planned
		emergency transit schedule information	Planned
		emergency transit service response	Planned
		transit system status assessment	Planned
	Municipal Public Information Office	emergency transit schedule information_ud	Planned
	Municipal Public Safety Dispatch and PSAP	transit emergency data	Planned
	Private Sector Traveler Information Services	transit and fare schedules	Planned
	Private Transportation Provider Operations	transit service coordination	Planned
	Service Agencies	ridership information_ud	Planned
	TxDOT 511 System	transit and fare schedules	Planned
		transit incident information	Planned
	TxDOT Austin District Public Information Office	emergency transit schedule information_ud	Planned
	TxDOT Austin District Public Transportation Management System (PTMS)	transit archive data	Planned
	USGS Flood Monitoring Center	transit emergency data	Planned
	UT Police Dispatch	transit emergency data	Planned



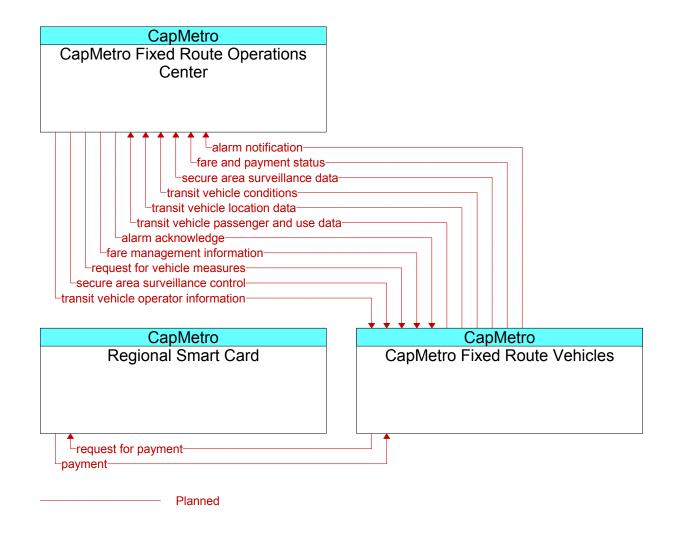


Source Element	Destination Element	Flow	Status
CapMetro Fixed Route Operations Center (continued)	Williamson County Emergency Communications Center	transit emergency data	Planned
	Williamson County EOC	emergency plan coordination	Planned
		emergency transit schedule information	Planned
		emergency transit service response	Planned
		transit system status assessment	Planned





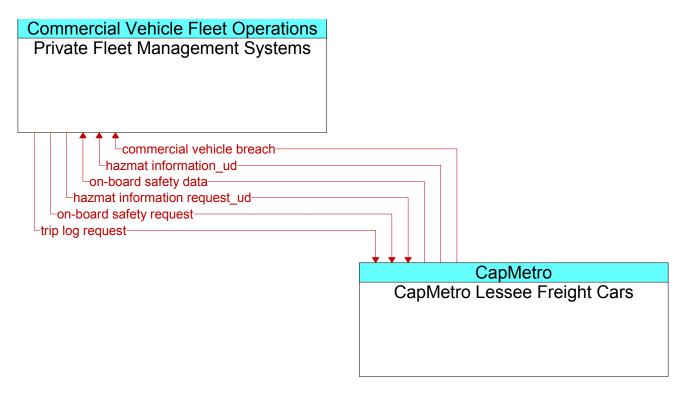
### Figure D16 – CapMetro Fixed Route Vehicles Interfaces







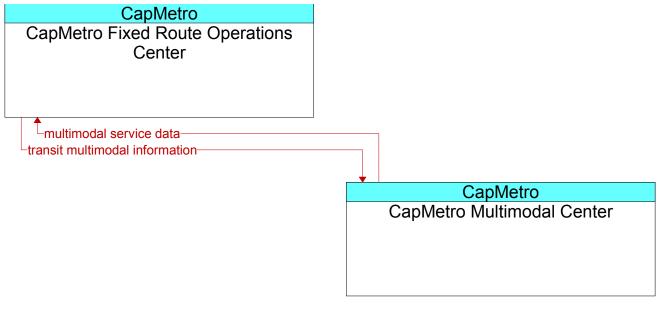
# Figure D17 – CapMetro Lessee Freight Cars Interfaces





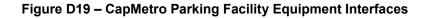


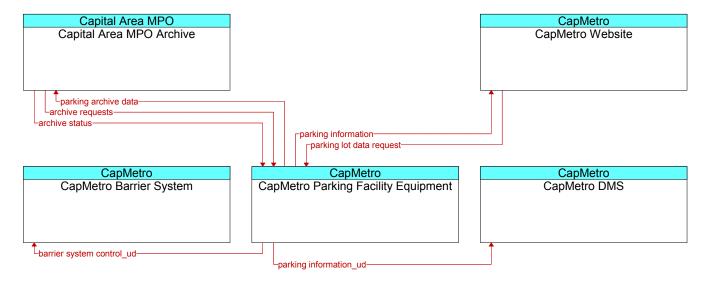
## Figure D18 – CapMetro Multimodal Center Interfaces







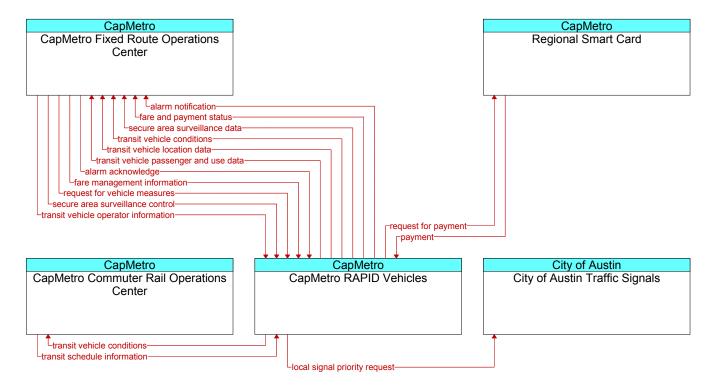








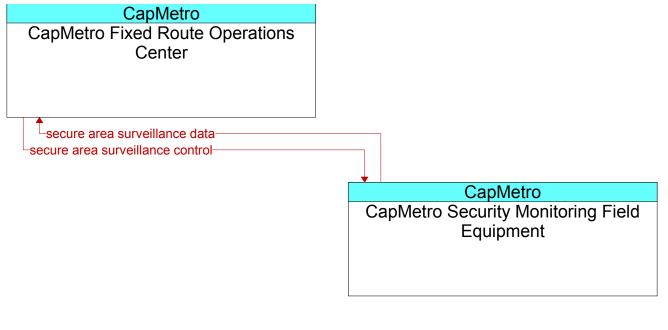








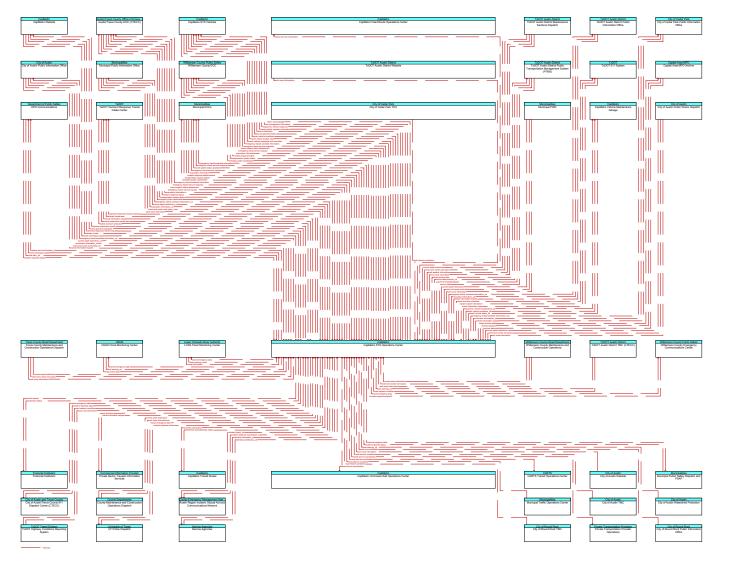
# Figure D21 – CapMetro Security Monitoring Field Equipment Interfaces















Source Element	Destination Element	Flow	Status
CapMetro STS Operations Center	Austin Region Incident, Mutual Aid and Communications Network	incident report_ud	Planned
		incident response coordination_ud	Planned
	Austin/Travis County EOC (CTECC)	emergency plan coordination	Planned
		emergency transit schedule information	Planned
		emergency transit service response	Planned
		transit system status assessment	Planned
	Capital Area MPO Archive	transit archive data	Planned
	CapMetro Commuter Rail Operations Center	transit service coordination	Planned
	CapMetro Fixed Route Operations Center	transit service coordination	Planned
	CapMetro STS Vehicles	alarm acknowledge	Planned
		fare management information	Planned
		request for vehicle measures	Planned
		transit vehicle operator information	Planned
	CapMetro Transit Kiosks	transit fare information	Planned
	CapMetro Vehicle Maintenance Garage	request for vehicle maintenance_ud	Planned
		transit vehicle conditions_ud	Planned
	CapMetro Website	demand responsive transit plan	Planned
		transit and fare schedules	Planned
	CARTS Transit Operations Center	transit service coordination	Planned
	City of Austin Public Information Office	emergency transit schedule information_ud	Planned
	City of Austin/Travis County 911 Dispatch Center (CTECC)	transit emergency data	Planned
	City of Cedar Park Public Information Office	emergency transit schedule information_ud	Planned
	DPS Communications	amber alert confirmation_ud	Planned
		transit emergency data	Planned
	Financial Institution	payment request	Planned
	LCRA Flood Monitoring Center	transit emergency data	Planned



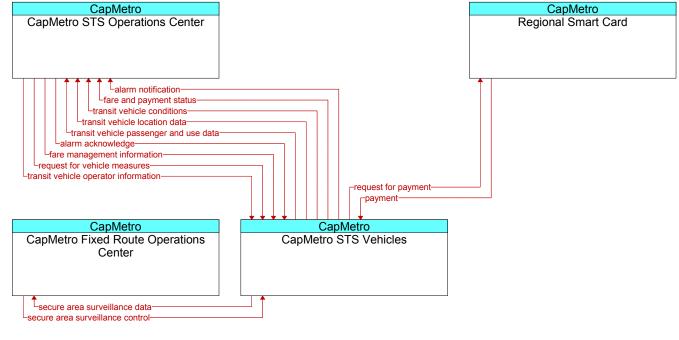


Source Element	Destination Element	Flow	Status
CapMetro STS Operations Center (continued)	Municipal EOCs	emergency plan coordination	Planned
		emergency transit schedule information	Planned
		emergency transit service response	Planned
		transit system status assessment	Planned
	Municipal Public Information Office	emergency transit schedule information_ud	Planned
	Municipal Public Safety Dispatch and PSAP	transit emergency data	Planned
	Private Sector Traveler Information Services	transit and fare schedules	Planned
	Private Transportation Provider Operations	transit service coordination	Planned
	Service Agencies	ridership information_ud	Planned
	TxDOT 511 System	transit and fare schedules	Planned
		transit incident information	Planned
	TxDOT Austin District Public Information Office	emergency transit schedule information_ud	Planned
	TxDOT Austin District Public Transportation Management System (PTMS)	transit archive data	Planned
	TxDOT Demand Response Transit Intake Center	demand responsive transit request	Planned
		selected routes	Planned
		transit information request	Planned
	USGS Flood Monitoring Center	transit emergency data	Planned
	UT Police Dispatch	transit emergency data	Planned
	Williamson County Emergency Communications Center	transit emergency data	Planned
	Williamson County EOC	emergency plan coordination	Planned
		emergency transit schedule information	Planned
		emergency transit service response	Planned
		transit system status assessment	Planned



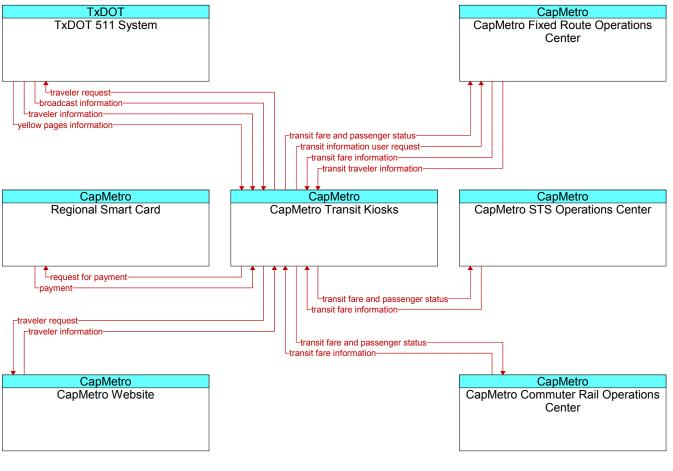


#### Figure D23 – CapMetro STS Vehicles Interfaces







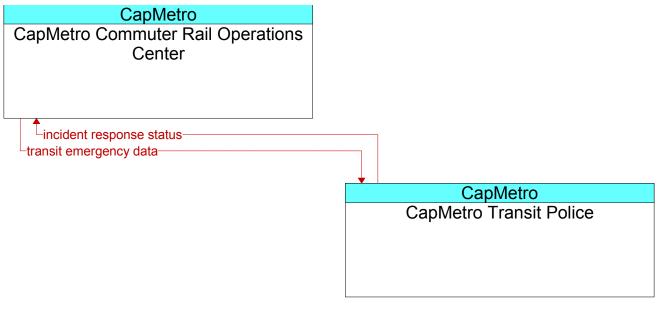


#### Figure D24 – CapMetro Transit Kiosks Interfaces





### Figure D25 – CapMetro Transit Police Interfaces

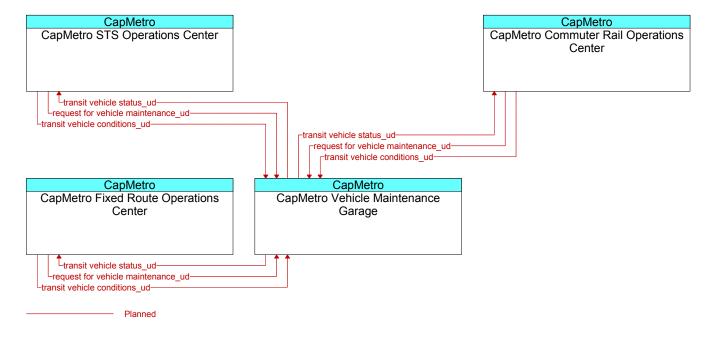


— Planned



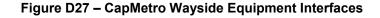


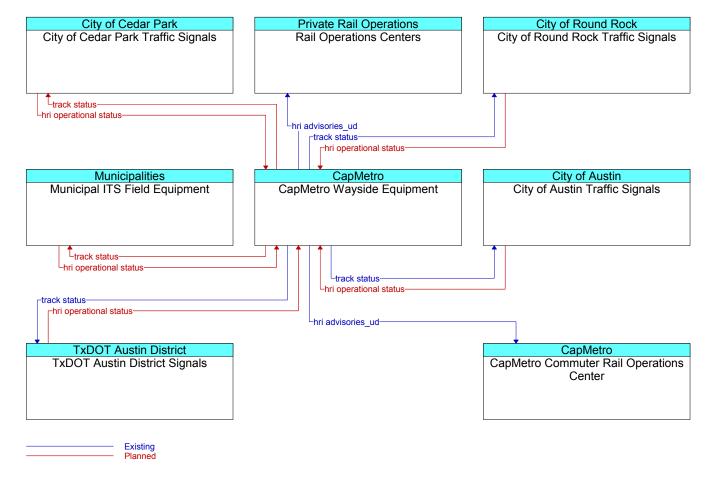








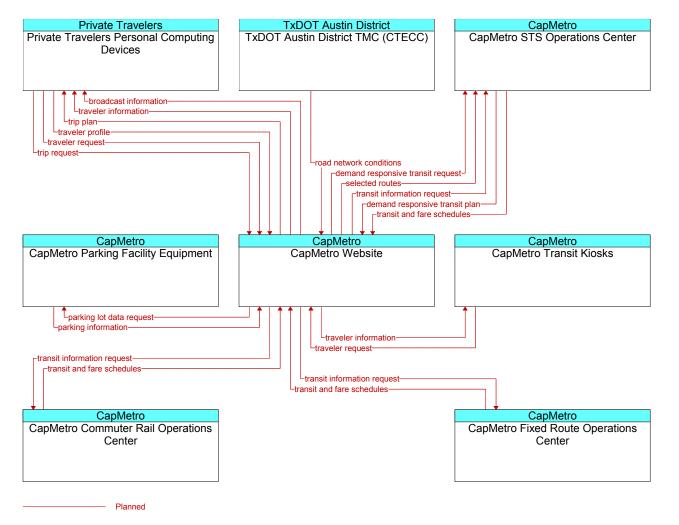








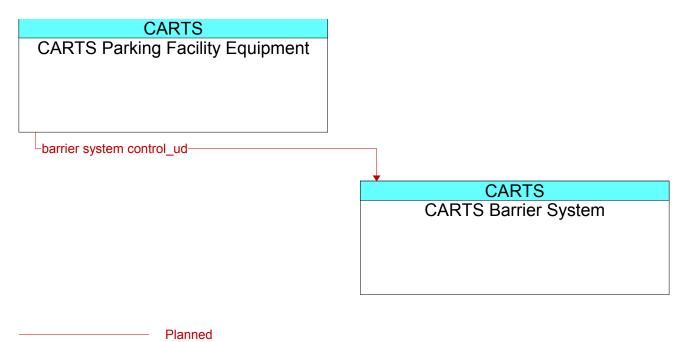
### Figure D28 – CapMetro Website Interfaces







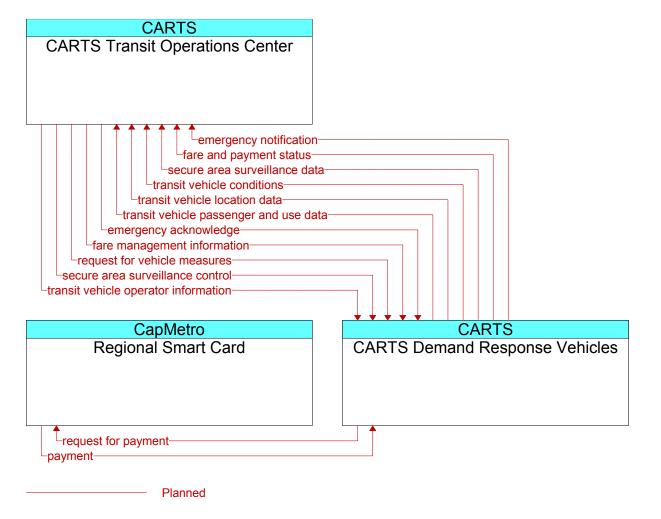
# Figure D29 – CARTS Barrier System Interfaces







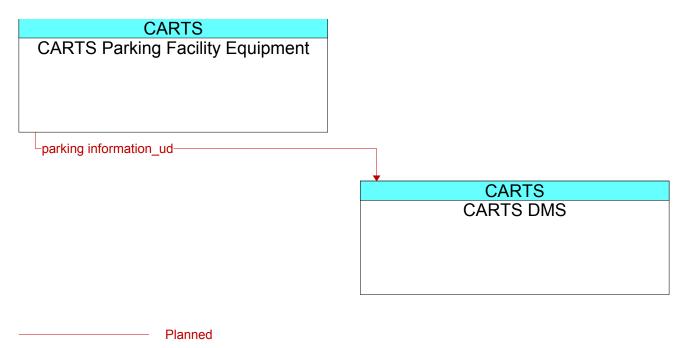
#### Figure D30 – CARTS Demand Response Vehicles Interfaces







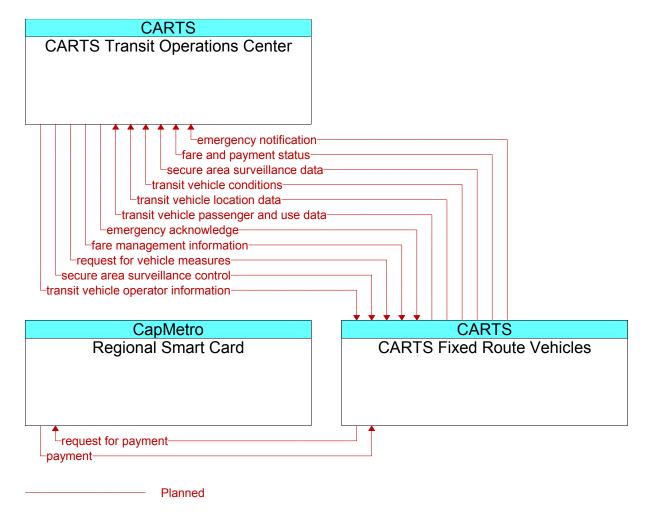
# Figure D31 – CARTS DMS Interfaces







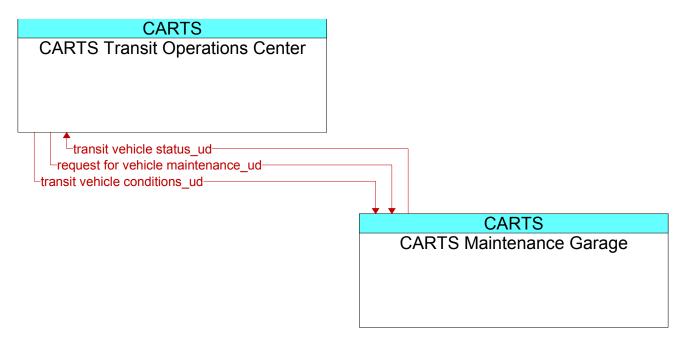
#### Figure D32 – CARTS Fixed Route Vehicles Interfaces







### Figure D33 – CARTS Maintenance Garage Interfaces

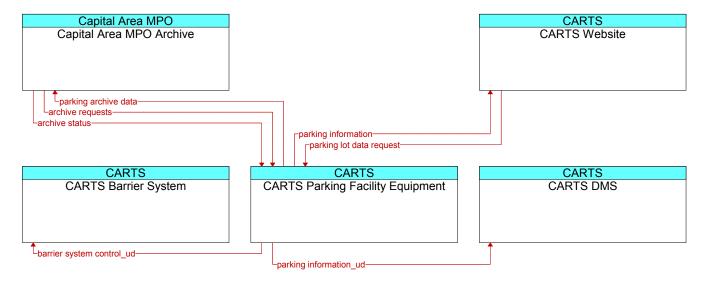


— Planned





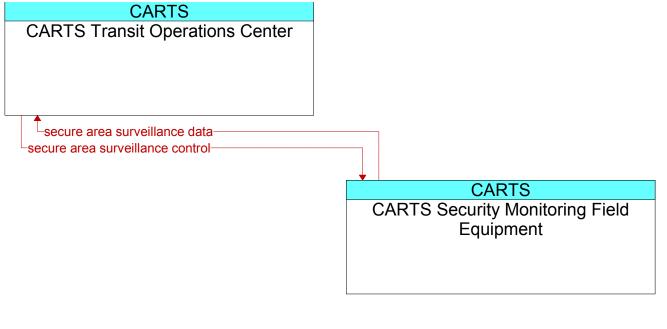








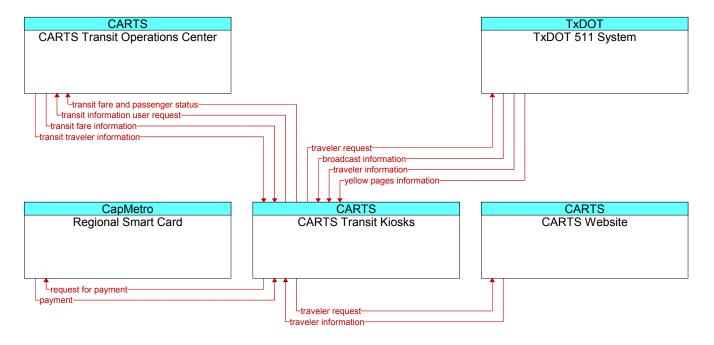
# Figure D35 – CARTS Security Monitoring Field Equipment Interfaces







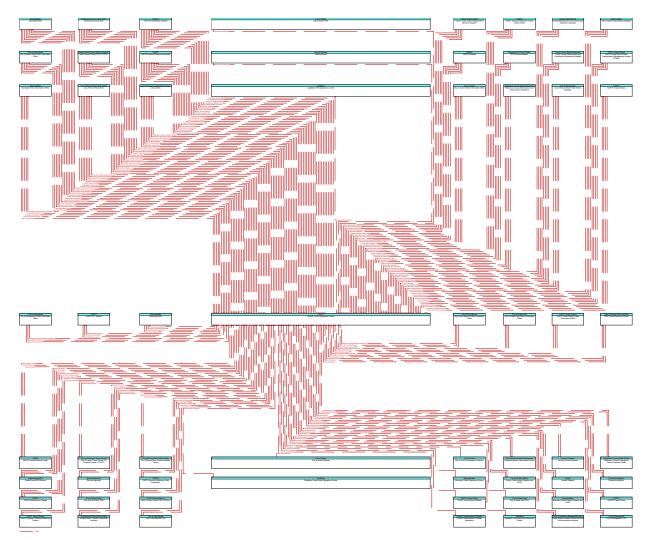
















Source Element	Destination Element	Flow	Status
CARTS Transit Operations Center	Amtrak Dispatch	transit multimodal information	Planned
	Austin Bergstrom International Airport	transit multimodal information	Planned
	Austin Region Incident, Mutual Aid and	incident report_ud	Planned
	Communications Network	incident response coordination_ud	Planned
	Austin/Travis County EOC (CTECC)	emergency plan coordination	Planned
		emergency transit schedule information	Planned
		emergency transit service response	Planned
		transit system status assessment	Planned
	Capital Area MPO Archive	transit archive data	Planned
	CapMetro Commuter Rail Operations Center	transit service coordination	Planned
	CapMetro Fixed Route Operations Center	transit service coordination	Planned
	CapMetro STS Operations Center	transit service coordination	Planned
	CARTS Demand Response Vehicles	emergency acknowledge	Planned
		fare management information	Planned
		request for vehicle measures	Planned
		secure area surveillance control	Planned
		transit vehicle operator information	Planned
	CARTS Fixed Route Vehicles	emergency acknowledge	Planned
		fare management information	Planned
		request for vehicle measures	Planned
		secure area surveillance control	Planned
		transit vehicle operator information	Planned
	CARTS Maintenance Garage	request for vehicle maintenance_ud	Planned
		transit vehicle conditions_ud	Planned
	CARTS Security Monitoring Field Equipment	secure area surveillance control	Planned
	CARTS Transit Kiosks	transit fare information	Planned
		transit traveler information	Planned





Source Element	Destination Element	Flow	Status
CARTS Transit Operations Center (continued)	CARTS Transit Police	transit emergency data	Planned
	CARTS Website	demand responsive transit plan	Planned
		transit and fare schedules	Planned
	City of Austin Public Information Office	emergency transit schedule information_ud	Planned
	City of Austin/Travis County 911 Dispatch Center (CTECC)	transit emergency data	Planned
	City of Cedar Park Public Information Office	emergency transit schedule information_ud	Planned
	City of Georgetown Public Information Office	emergency transit schedule information_ud	Planned
	City of Round Rock Communications Center	transit emergency data	Planned
	City of Round Rock EOC	emergency plan coordination	Planned
		emergency transit schedule information	Planned
		emergency transit service response	Planned
		transit system status assessment	Planned
	City of Round Rock Public Information Office	emergency transit schedule information_ud	Planned
		emergency transit schedule information_ud	Planned
	County EOC	emergency plan coordination	Planned
		emergency transit schedule information	Planned
		emergency transit service response	Planned
		transit system status assessment	Planned
	County Public Safety Dispatch and PSAP	transit emergency data	Planned
	DPS Communications	amber alert confirmation_ud	Planned
		transit emergency data	Planned
	Financial Institution	payment request	Planned
	Intercity Carrier Dispatch	transit multimodal information	Planned
	LCRA Flood Monitoring Center	transit emergency data	Planned



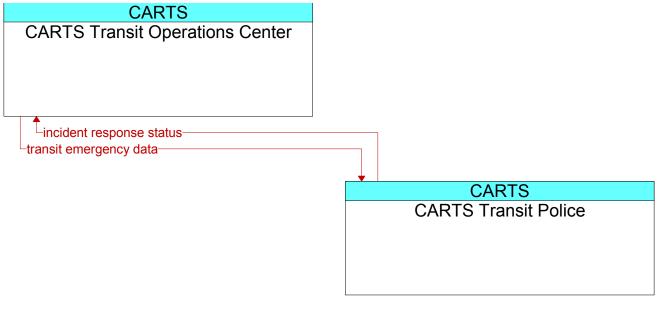


Source Element	Destination Element	Flow	Status
CARTS Transit Operations Center (continued)	Municipal EOCs	emergency plan coordination	Planned
		emergency transit schedule information	Planned
		emergency transit service response	Planned
		transit system status assessment	Planned
	Municipal Public Information Office	emergency transit schedule information_ud	Planned
	Municipal Public Safety Dispatch and PSAP	transit emergency data	Planned
	Private Sector Traveler Information Services	transit and fare schedules	Planned
	Private Transportation Provider Operations	transit service coordination	Planned
	Service Agencies	ridership information_ud	Planned
	TxDOT 511 System	transit and fare schedules	Planned
		transit incident information	Planned
	TxDOT Austin District Public Information Office	emergency transit schedule information_ud	Planned
	TxDOT Austin District Public Transportation Management System (PTMS)	transit archive data	Planned
	TxDOT Demand Response Transit Intake Center	demand responsive transit request	Planned
		selected routes	Planned
		transit information request	Planned
	USGS Flood Monitoring Center	transit emergency data	Planned
	Williamson County Emergency Communications Center	transit emergency data	Planned
	Williamson County EOC	emergency plan coordination	Planned
		emergency transit schedule information	Planned
		emergency transit service response	Planned
		transit system status assessment	Planned





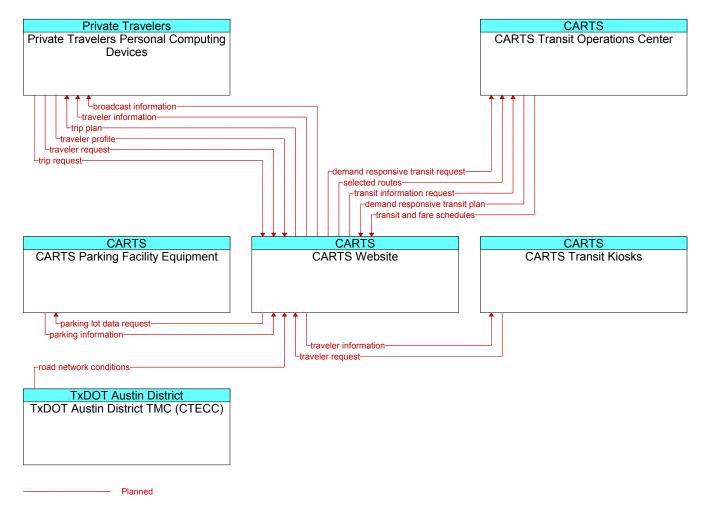
### Figure D38 – CARTS Transit Police Interfaces







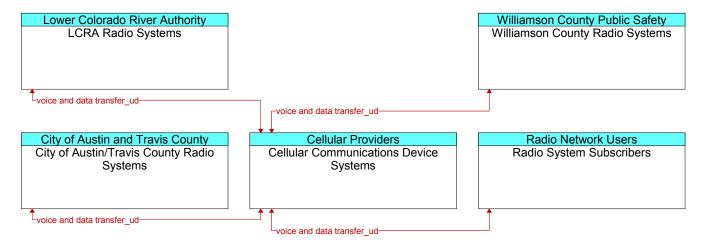








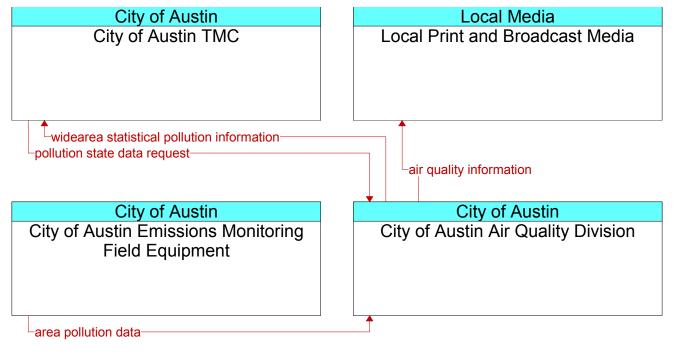








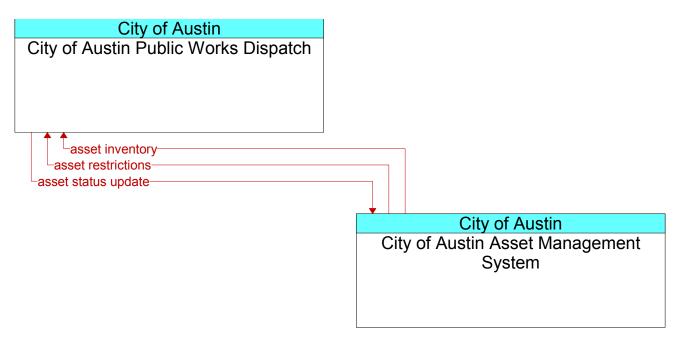








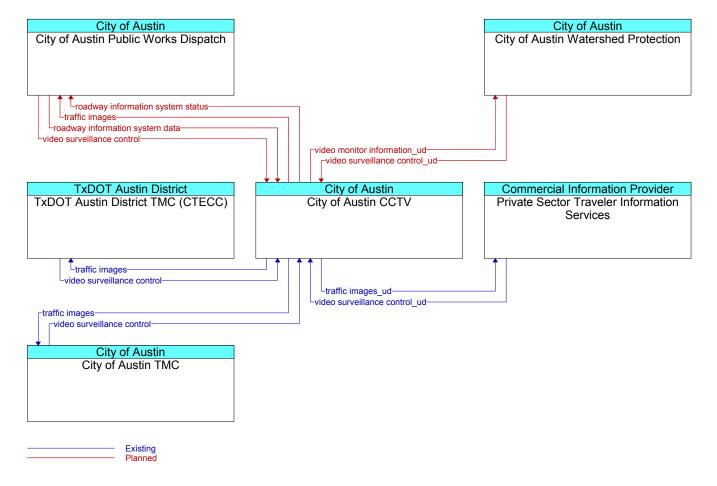
## Figure D42 – City of Austin Asset Management System Interfaces







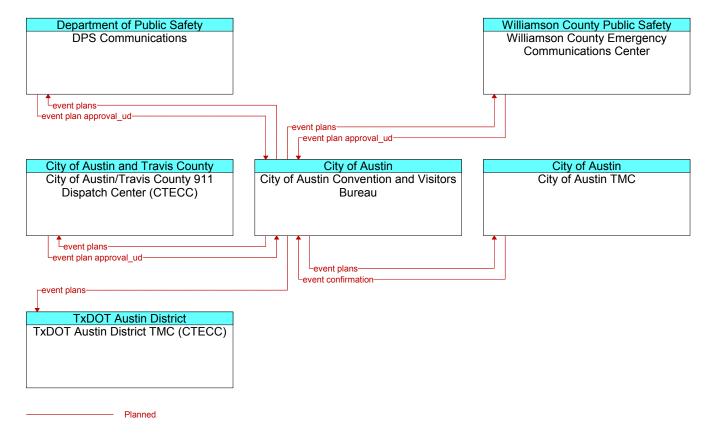
### Figure D43 – City of Austin CCTV Interfaces







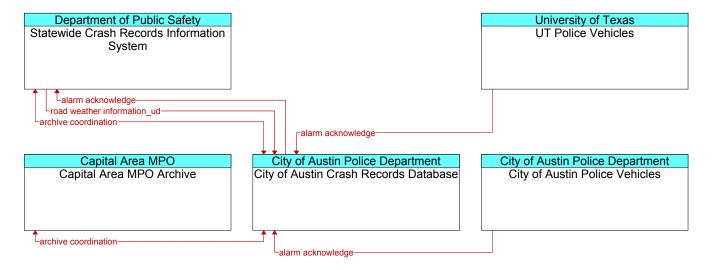










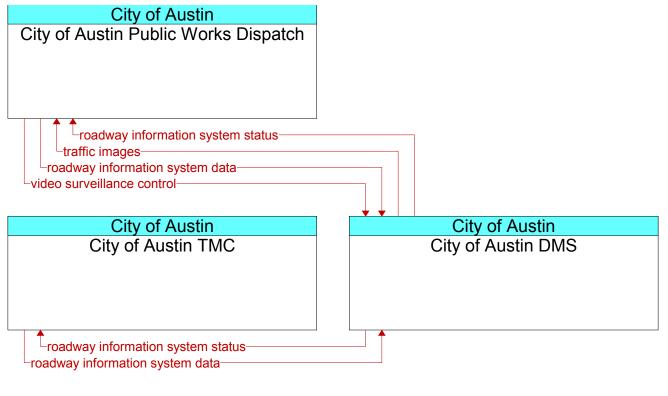


----- Planned





### Figure D46 – City of Austin DMS Interfaces

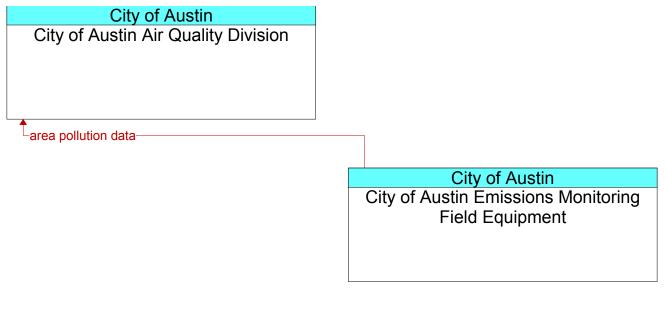


----- Planned





## Figure D47 – City of Austin Emissions Monitoring Field Equipment Interfaces

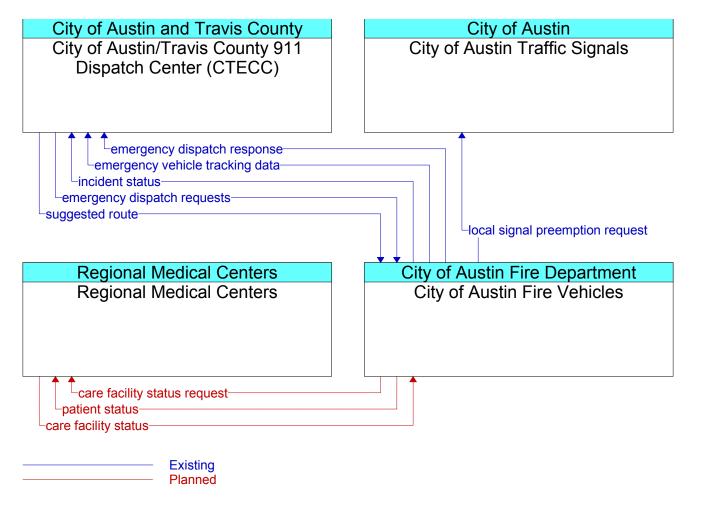


---- Planned





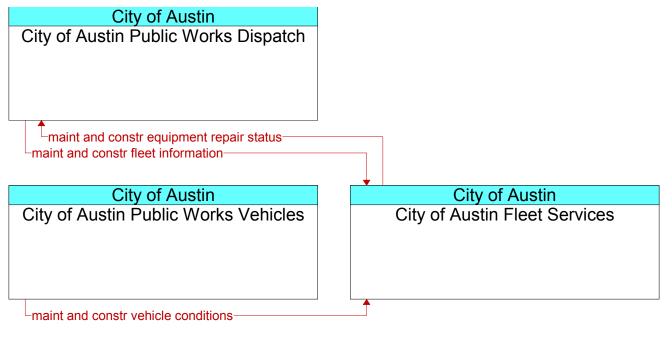
#### Figure D48 – City of Austin Fire Vehicles Interfaces







#### Figure D49 – City of Austin Fleet Services Interfaces

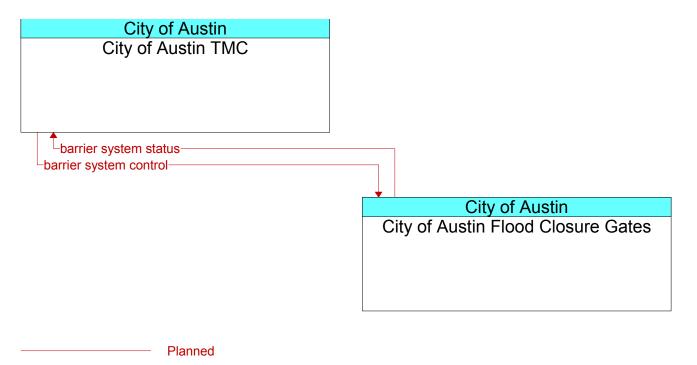


– Planned





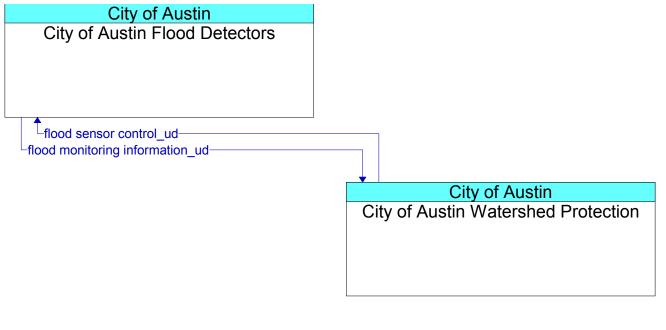
### Figure D50 – City of Austin Flood Closure Gates Interfaces







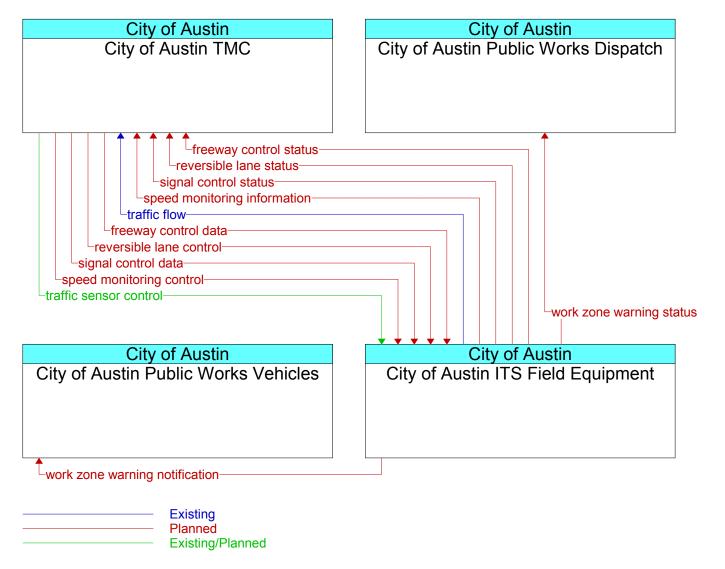
### Figure D51 – City of Austin Flood Detectors Interfaces



----- Existing





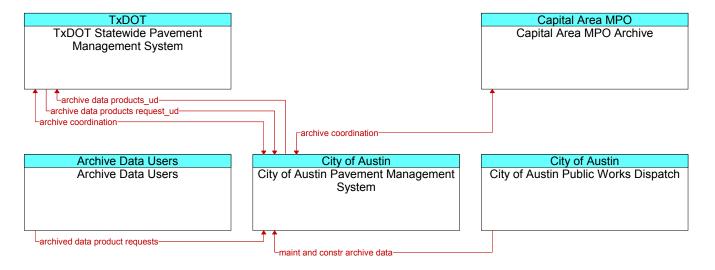


### Figure D52 – City of Austin ITS Field Equipment Interfaces





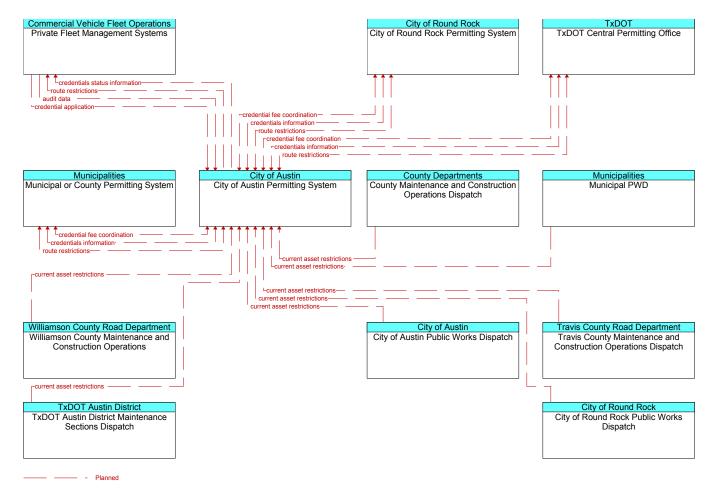




----- Planned



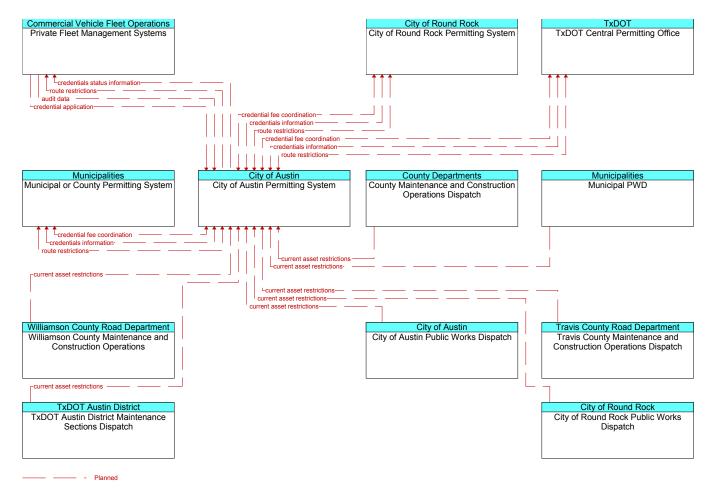




#### Figure D54 – City of Austin Permit Issuing Department Interfaces





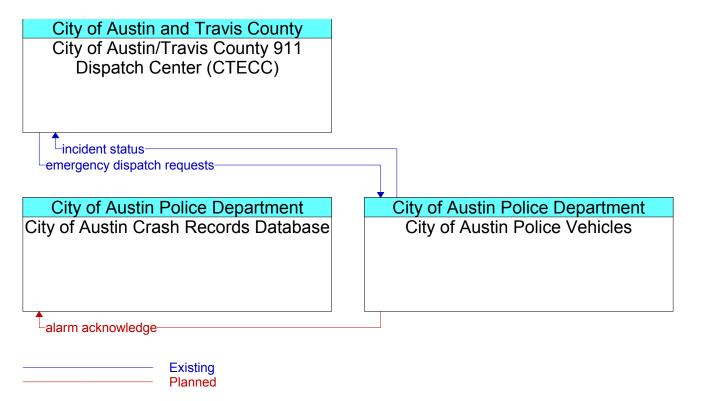


#### Figure D55 – City of Austin Permitting System Interfaces





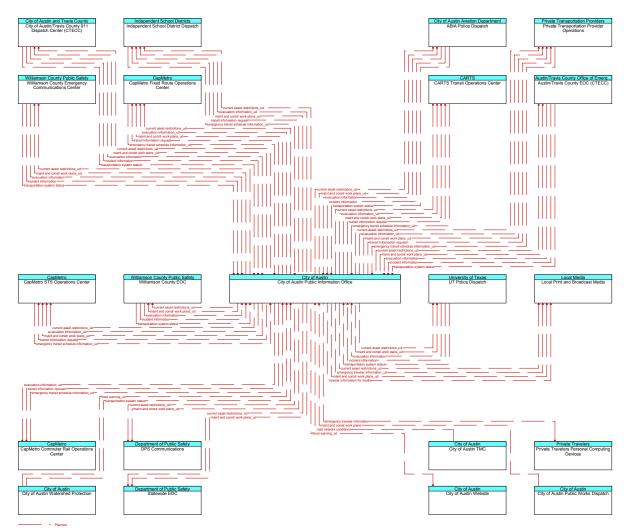
#### Figure D56 – City of Austin Police Vehicles Interfaces







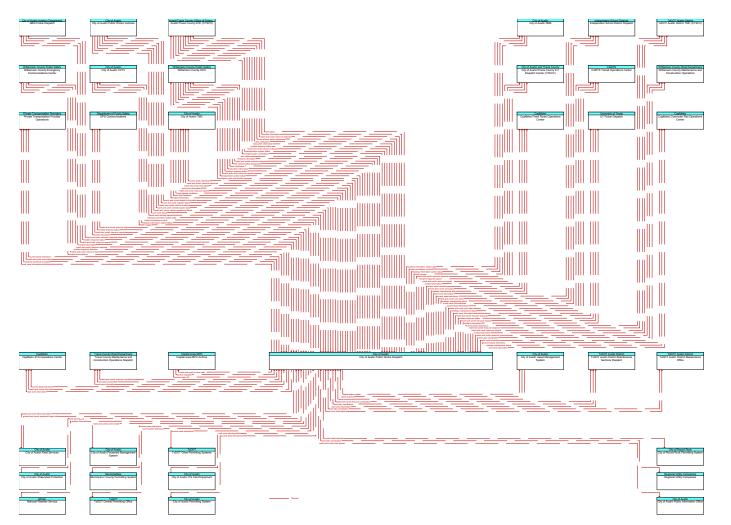








# Figure D58 – City of Austin Public Works Dispatch Interfaces







Source Element	Destination Element	Flow	Status
City of Austin Public Works Dispatch	ABIA Police Dispatch	incident information	Planned
		maint and constr resource response	Planned
	Austin/Travis County EOC (CTECC)	alert status	Planned
		emergency plan coordination	Planned
		incident information	Planned
		maint and constr resource response	Planned
		road network status assessment	Planned
	Capital Area MPO Archive	maint and constr archive data	Planned
	CapMetro Commuter Rail Operations Center	current asset restrictions	Planned
		roadway maintenance status	Planned
		work zone information	Planned
	CapMetro Fixed Route Operations Center	current asset restrictions	Planned
		maint and constr work plans	Planned
		roadway maintenance status	Planned
		work zone information	Planned
	CapMetro STS Operations Center	current asset restrictions	Planned
		maint and constr work plans	Planned
		work zone information	Planned
	CARTS Transit Operations Center	current asset restrictions	Planned
		maint and constr work plans	Planned
		roadway maintenance status	Planned
		work zone information	Planned
	City of Austin Asset Management System	asset status update	Planned
	City of Austin CCTV	roadway information system data	Planned
		video surveillance control	Planned
	City of Austin DMS	roadway information system data	Planned
		video surveillance control	Planned





Source Element	Destination Element	Flow	Status
City of Austin Public Works Dispatch (continued)	City of Austin Fleet Services	maint and constr fleet information	Planned
	City of Austin Pavement Management System	maint and constr archive data	Planned
	City of Austin Permitting System	current asset restrictions	Planned
	City of Austin Public Information Office	maint and constr work plans	Planned
	City of Austin Public Works Vehicles	maint and constr dispatch information	Planned
	City of Austin TMC	current asset restrictions	Planned
		incident information	Planned
		maint and constr resource response	Planned
		maint and constr work plans	Planned
		work zone information	Planned
	City of Austin/Travis County 911 Dispatch Center (CTECC)	incident information	Planned
		maint and constr resource response	Planned
	City of Round Rock Permitting System	current asset restrictions	Planned
	DPS Communications	incident information	Planned
		maint and constr resource response	Planned
	Independent School District Dispatch	current asset restrictions	Planned
		maint and constr work plans	Planned
		roadway maintenance status	Planned
		work zone information	Planned
	Municipal or County Permitting System	current asset restrictions	Planned
	Private Transportation Provider Operations	current asset restrictions	Planned
		maint and constr work plans	Planned
		roadway maintenance status	Planned
		work zone information	Planned
	Regional Utility Companies	work plan coordination	Planned



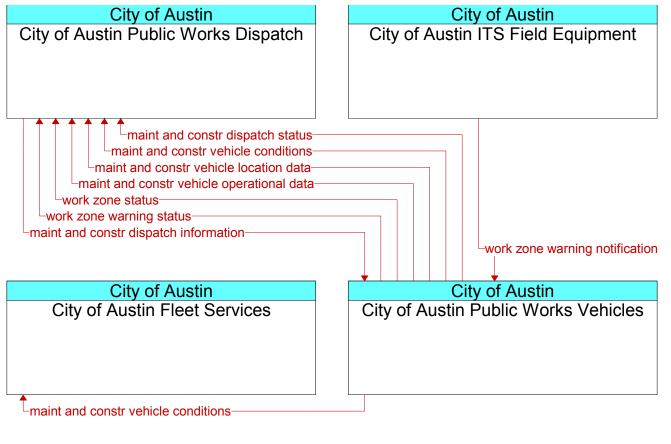


Source Element	Destination Element	Flow	Status
City of Austin Public Works Dispatch (continued)	Travis County Maintenance and Construction	maint and constr resource coordination	Planned
	Operations Dispatch	work plan coordination	Planned
		work zone information	Planned
	TxDOT Austin District Maintenance Office	work plan coordination	Planned
		work zone information	Planned
	TxDOT Austin District Maintenance Sections	maint and constr resource coordination	Planned
	Dispatch	work plan coordination	Planned
		work zone information	Planned
	TxDOT Austin District TMC (CTECC)	current asset restrictions	Planned
		incident information	Planned
		maint and constr resource response	Planned
	TxDOT Central Permitting Office	current asset restrictions	Planned
	TxDOT Other Permitting Systems	current asset restrictions	Planned
	UT Police Dispatch	incident information	Planned
		maint and constr resource response	Planned
	Williamson County Emergency Communications	incident information	Planned
	Center	maint and constr resource response	Planned
	Williamson County EOC	alert status	Planned
		emergency plan coordination	Planned
		incident information	Planned
		maint and constr resource response	Planned
		road network status assessment	Planned
	Williamson County Maintenance and Construction	maint and constr resource coordination	Planned
	Operations	work plan coordination	Planned
		work zone information	Planned





### Figure D59 – City of Austin Public Works Vehicles Interfaces

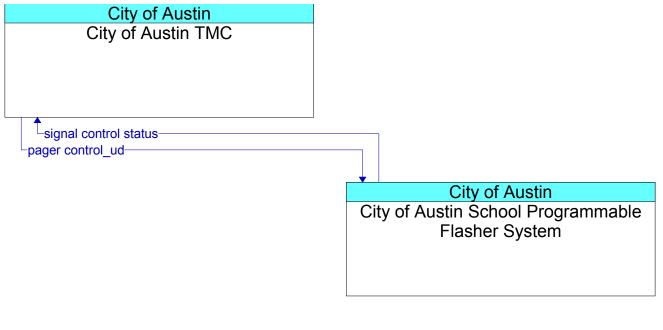


- Planned





### Figure D60 – City of Austin School Programmable Flasher System Interfaces

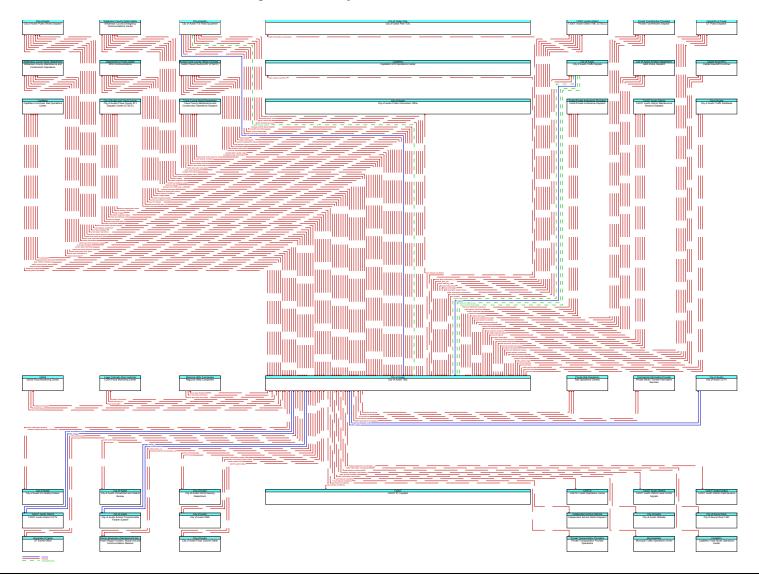


----- Existing





# Figure D61 – City of Austin TMC Interfaces



01/31/07





Source Element	Destination Element	Flow	Status
City of Austin TMC	ABIA Police Dispatch	incident information	Planned
		resource deployment status	Planned
		road network conditions	Planned
	Austin Region Incident, Mutual Aid and	incident report_ud	Planned
	Communications Network	incident response coordination_ud	Planned
	Austin/Travis County EOC (CTECC)	alert status	Planned
		emergency plan coordination	Planned
		incident information	Planned
		resource deployment status	Planned
		road network status assessment	Planned
	Capital Area MPO Archive	traffic archive data	Planned
	CapMetro Commuter Rail Operations Center	hri advisories	Planned
		request transit information	Planned
		road network conditions	Planned
		traffic control priority status	Planned
	CapMetro Fixed Route Operations Center	road network conditions	Planned
	CapMetro STS Operations Center	road network conditions	Planned
	CARTS Transit Operations Center	road network conditions	Planned
	City of Austin Air Quality Division	pollution state data request	Planne
	City of Austin CCTV	video surveillance control	Existing
	City of Austin Convention and Visitors Bureau	event confirmation	Planned
	City of Austin DMS	roadway information system data	Planneo
	City of Austin Flood Closure Gates	barrier system control	Planneo
	City of Austin ITS Field Equipment	freeway control data	Planne
		reversible lane control	Planne
		signal control data	Planned



01/31/07



Source Element	Destination Element	Flow	Status
City of Austin TMC (continued)	City of Austin ITS Field Equipment (continued)	speed monitoring control	Planned
		traffic sensor control	Existing/ Planned
	City of Austin Permit Issuing Department	event confirmation	Planned
	City of Austin Public Information Office	road network conditions	Planned
	City of Austin Public Works Dispatch	incident information	Planned
		maint and constr resource request	Planned
		road network conditions	Planned
		work plan feedback	Planned
	City of Austin School Programmable Flasher System	pager control_ud	Existing
	City of Austin Traffic Database	traffic archive data	Planned
	City of Austin Traffic Signals	hri control data	Planned
		hri request	Planned
		signal control data	Existing Planned
	City of Austin Website	road network conditions	Planned
	City of Austin/Travis County 911 Dispatch Center (CTECC)	incident information	Planneo
		resource deployment status	Planneo
		road network conditions	Planneo
		traffic images	Planned
	City of Cedar Park TOC	traffic information coordination	Planned
	City of Round Rock TMC	traffic information coordination	Planned
	DPS Communications	incident information	Planneo
		resource deployment status	Planned
		road network conditions	Planne
		traffic images	Planned
	Independent School District Dispatch	road network conditions	Planneo
	LCRA Flood Monitoring Center	incident information	Planneo
	Municipal Traffic Operations Center	traffic information coordination	Planned





Source Element	Destination Element	Flow	Status
City of Austin TMC (continued)	Private Sector Traveler Information Services	road network conditions	Planned
		traffic information coordination	Planned
	Private Tow/Wrecker Dispatch	incident information	Planned
		resource deployment status	Planned
		road network conditions	Planned
	Private Transportation Provider Operations	road network conditions	Planned
	Public/Private Ambulance Dispatch	incident information	Planned
		resource deployment status	Planned
		road network conditions	Planned
	Rail Operations Centers	hri advisories	Planned
		railroad advisories	Planned
		railroad schedules	Planned
	Regional Utility Companies	work plan feedback	Planned
	Travis County Maintenance and Construction Operations Dispatch	incident information	Planned
		maint and constr resource request	Planned
		road network conditions	Planned
		work plan feedback	Planned
	TxDOT 511 System	road network conditions	Planned
	TxDOT Austin District CCTV	video surveillance control	Existing
	TxDOT Austin District Field Sensors	roadway equipment coordination_ud	Planned
	TxDOT Austin District Lane Control Signals	roadway equipment coordination_ud	Planned
	TxDOT Austin District Maintenance Sections	incident information	Planned
	Dispatch	maint and constr resource request	Planned
	TxDOT Austin District TMC (CTECC)	amber alert confirmation_ud	Planned
		traffic information coordination	Planned
	USGS Flood Monitoring Center	incident information	Planned
	UT Events Office	event confirmation	Planned






Source Element	Destination Element	Flow	Status
City of Austin TMC (continued)	UT Police Dispatch	incident information	Planned
		resource deployment status	Planned
		road network conditions	Planned
	Williamson County Emergency Communications	incident information	Planned
	Center	resource deployment status	Planned
		road network conditions	Planned
		traffic images	Planned
	Williamson County Maintenance and Construction	incident information	Planned
	Operations	maint and constr resource request	Planned
		work plan feedback	Planned







Larchive coordination-

#### Figure D62 – City of Austin Traffic Database Interfaces

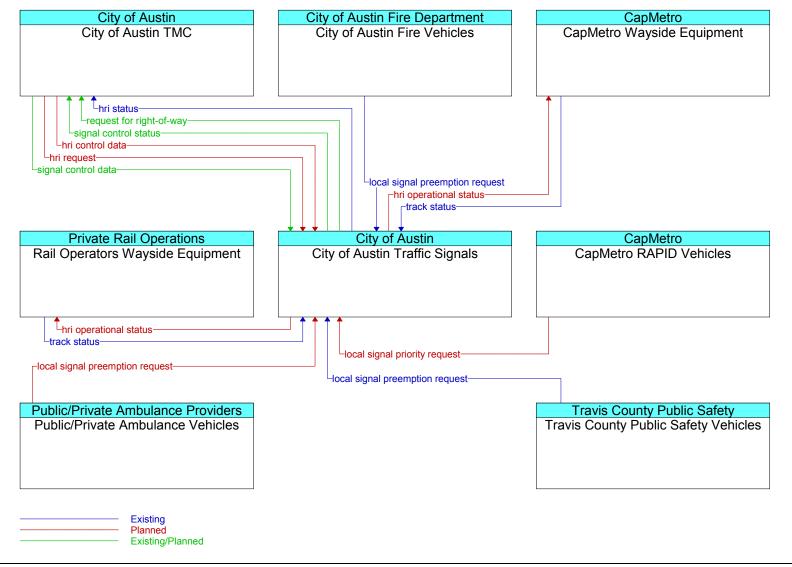
----- Planned

Larchived data products -archived data product requests-



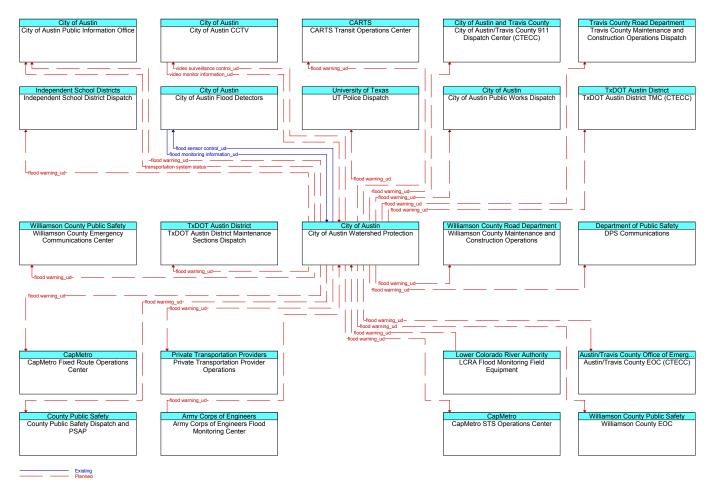


### Figure D63 – City of Austin Traffic Signals Interfaces







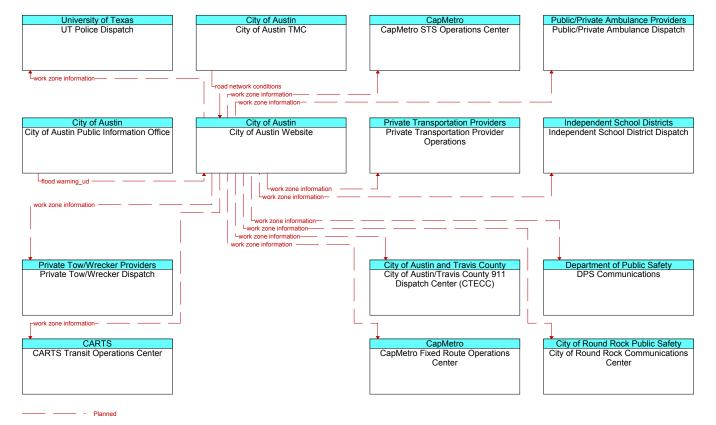


### Figure D64 – City of Austin Watershed Protection Interfaces



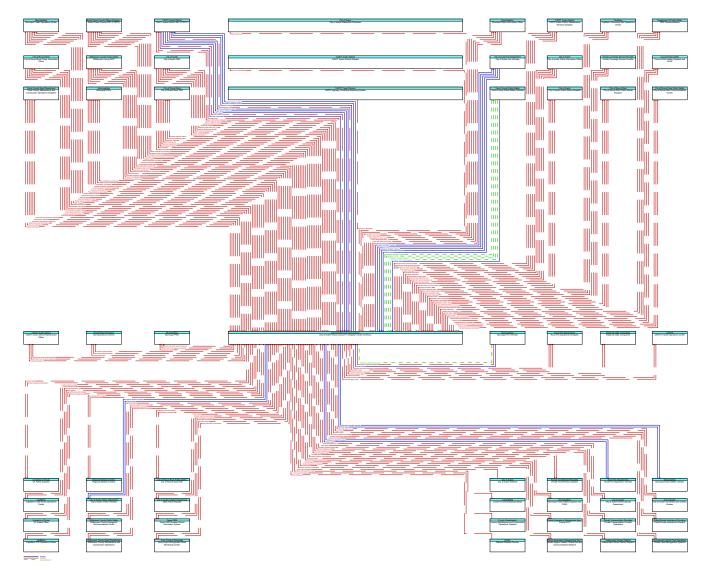


















Source Element	Destination Element	Flow	Status
City of Austin/Travis County 911 Dispatch Center (CTECC)	ABIA Police Dispatch	incident report	Planned
		incident response coordination	Planned
	Army Corps of Engineers Flood Monitoring Center	incident report	Planned
		threat information coordination	Planned
	Austin Region Incident, Mutual Aid and	incident report	Planned
	Communications Network	incident response coordination	Planned
	Austin/Travis County EOC (CTECC)	alert notification coordination	Planned
		emergency plan coordination	Planned
		evacuation coordination	Planned
		incident command information coordination	Planned
		incident report	Planned
		incident response coordination	Planned
		resource coordination	Planned
		transportation system status	Planned
	CapMetro Commuter Rail Operations Center	incident information	Planned
		incident response status	Planned
	CapMetro Fixed Route Operations Center	incident response status	Planned
	CapMetro STS Operations Center	incident response status	Planned
	CARTS Transit Operations Center	incident response status	Planned
	City of Austin Convention and Visitors Bureau	event plan approval_ud	Planned
	City of Austin Fire Vehicles	emergency dispatch requests	Existing
		suggested route	Existing
	City of Austin Permit Issuing Department	event plan approval_ud	Planned
	City of Austin Police Vehicles	emergency dispatch requests	Existing
	City of Austin Public Information Office	evacuation information	Planned
		incident information	Planned
		transportation system status	Planned



01/31/07



Source Element	Destination Element	Flow	Status
City of Austin/Travis County 911 Dispatch Center	City of Austin Public Works Dispatch	incident information	Planned
(CTECC) (continued)		incident response status	Planned
		maint and constr resource request	Planned
	City of Austin TMC	incident information	Planned
		incident response status	Planned
		remote surveillance control	Planned
		resource request	Planned
		special event traffic plan_ud	Planned
	City of Round Rock Communications Center	incident command information coordination	Planned
		incident report	Planned
		incident response coordination	Planned
	City of Round Rock EOC	emergency plan coordination	Planned
		evacuation coordination	Planned
	City of Round Rock Public Information Office	evacuation information	Planned
		incident information	Planned
		transportation system status	Planned
	City of Round Rock Public Works Dispatch	incident information	Planned
		incident response status	Planned
		maint and constr resource request	Planned
	City of Round Rock TMC	incident information	Planned
		incident response status	Planned
		remote surveillance control	Planned
		resource request	Planned
	County EOC	incident report	Planned
		incident response coordination	Planned
	County Public Safety Dispatch and PSAP	incident command information coordination	Planned
		incident report	Planned
		incident response coordination	Planned





Source Element	Destination Element	Flow	Status
City of Austin/Travis County 911 Dispatch Center (CTECC) (continued)	DPS Communications	amber alert confirmation_ud	Planned
		amber alert_ud	Planned
		incident report	Planned
		incident response coordination	Planned
	Independent School District Dispatch	incident response status	Planned
	Local Print and Broadcast Media	incident information for media	Planned
	Municipal EOCs	alert notification coordination	Planned
		emergency plan coordination	Planned
		evacuation coordination	Planned
		incident command information coordination	Planned
		incident response coordination	Planned
		resource coordination	Planned
		transportation system status	Planned
	Municipal Fire Vehicles	emergency dispatch requests	Existing/ Planned
	Municipal Public Information Office	evacuation information	Planned
		incident information	Planned
		transportation system status	Planned
	Municipal Public Safety Dispatch and PSAP	incident report	Planned
		incident response coordination	Planned
	Municipal Public Safety Vehicles	emergency dispatch requests	Existing
	Municipal PWD	incident information	Planned
		maint and constr resource request	Planned
	Municipal Traffic Operations Center	incident information	Planned
		incident response status	Planned
		remote surveillance control	Planned
		resource request	Planned





Source Element	Destination Element	Flow	Status
City of Austin/Travis County 911 Dispatch Center	Private Concierge Service Provider	emergency plan coordination	Planned
(CTECC) (continued)		evacuation coordination	Planned
		transportation system status	Planned
	Private Fleet Management Systems	hazmat information request	Planned
	Private Tow/Wrecker Dispatch	incident report	Planned
		incident response coordination	Planned
	Private Transportation Provider Operations	incident response status	Planned
	Public/Private Ambulance Dispatch	incident report	Planned
		incident response coordination	Planned
	Rail Operations Centers	incident information	Planned
		incident response status	Planned
	Regional Medical Centers	care facility status request	Planned
	Regional Utility Companies	incident information	Planned
		incident response status	Planned
	Rural Fire Department Dispatch	incident command information coordination	Planned
		incident report	Planned
		incident response coordination	Planned
	Rural Fire Department Vehicles	emergency dispatch requests	Existing
	Texas DEM Disaster District Information System	alert notification coordination	Planned
		evacuation coordination	Planned
	Travis County Maintenance and Construction	incident information	Planned
	Operations Dispatch	maint and constr resource request	Planned
	Travis County Public Safety Vehicles	emergency dispatch requests	Existing/ Planned
		suggested route	Existing/ Planned
	TxDOT Austin District Maintenance Office	incident information	Planned
		maint and constr resource request	Planned



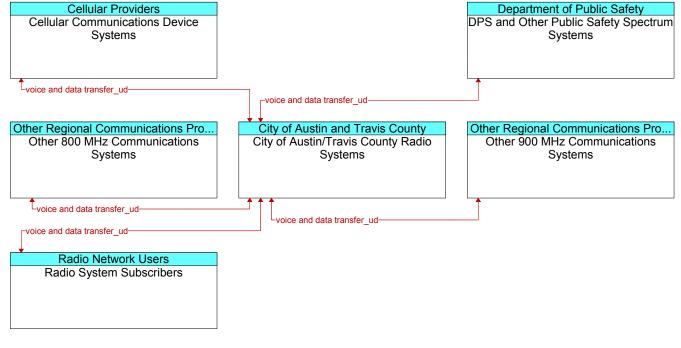


Source Element	Destination Element	Flow	Status
City of Austin/Travis County 911 Dispatch Center (CTECC) (continued)	TxDOT Austin District Maintenance Sections	incident information	Planned
	Dispatch	maint and constr resource request	Planned
	TxDOT Austin District TMC (CTECC)	incident information	Existing
		incident report	Planned
		incident response status	Existing
		remote surveillance control	Existing
		resource request	Existing
		threat information coordination	Planned
	UT Events Office	event plan approval_ud	Planned
	UT Police Dispatch	incident report	Planned
		incident response coordination	Planned
	Williamson County Emergency Communications Center	incident report	Planned
		incident response coordination	Planned
	Williamson County EOC	alert notification coordination	Planned
		emergency plan coordination	Planned
		evacuation coordination	Planned
		incident command information coordination	Planned
		incident report	Planned
		incident response coordination	Planned
		resource coordination	Planned
		transportation system status	Planned







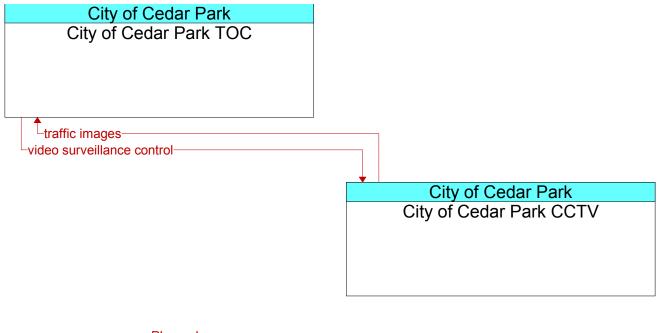


------ Planned





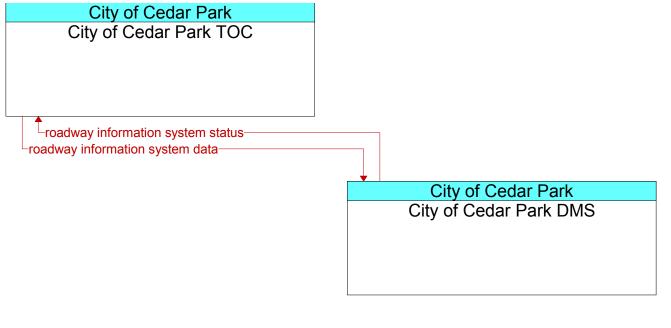
# Figure D68 – City of Cedar Park CCTV Interfaces







# Figure D69 – City of Cedar Park DMS Interfaces

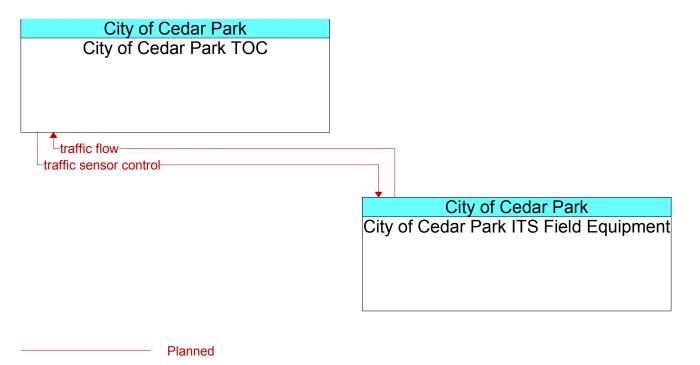


— Planned



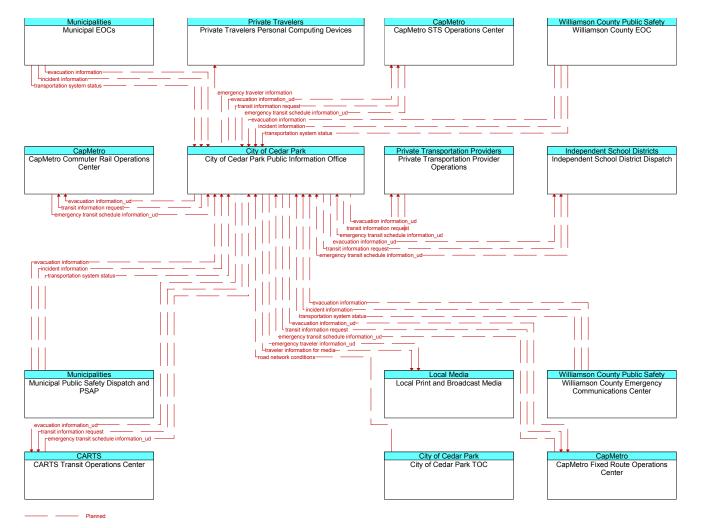


# Figure D70 – City of Cedar Park ITS Field Equipment Interfaces







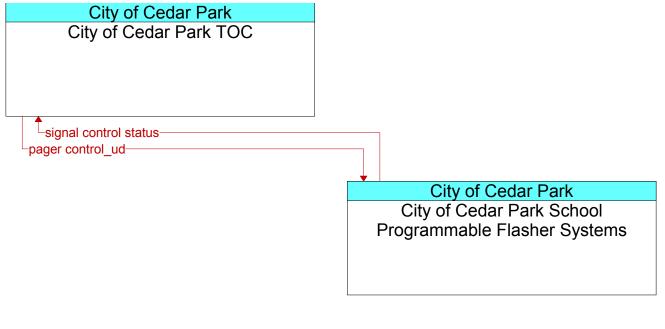


# Figure D71 – City of Cedar Park Public Information Office Interfaces





#### Figure D72 – City of Cedar Park School Programmable Flasher Systems Interfaces



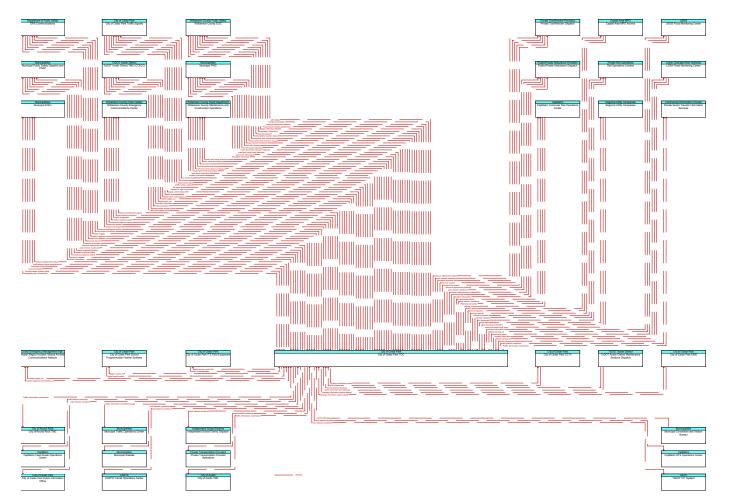
---- Planned

D-106





# Figure D73 – City of Cedar Park TOC Interfaces







Source Element	Destination Element	Flow	Status
City of Cedar Park TOC	Austin Region Incident, Mutual Aid and Communications Network	incident report_ud	Planned
		incident response coordination_ud	Planned
	Capital Area MPO Archive	traffic archive data	Planned
	CapMetro Commuter Rail Operations Center	hri advisories	Planned
		road network conditions	Planned
	CapMetro Fixed Route Operations Center	road network conditions	Planned
	CapMetro STS Operations Center	road network conditions	Planned
	CARTS Transit Operations Center	road network conditions	Planned
	City of Austin TMC	traffic information coordination	Planned
	City of Cedar Park CCTV	video surveillance control	Planned
	City of Cedar Park DMS	roadway information system data	Planned
	City of Cedar Park ITS Field Equipment	traffic sensor control	Planned
	City of Cedar Park Public Information Office	road network conditions	Planned
	City of Cedar Park School Programmable Flasher Systems	pager control_ud	Planned
	City of Cedar Park Traffic Signals	hri control data	Planned
		hri request	Planned
		signal control data	Planned
		traffic sensor control	Planned
	City of Round Rock TMC	traffic information coordination	Planned
	DPS Communications	incident information	Planned
		resource deployment status	Planned
		road network conditions	Planned
		traffic images	Planned
	Independent School District Dispatch	road network conditions	Planned
	LCRA Flood Monitoring Center	incident information	Planned





Source Element	Destination Element	Flow	Status
City of Cedar Park TOC (continued)	Municipal EOCs	emergency plan coordination	Planned
		resource deployment status	Planned
		road network status assessment	Planned
	Municipal Public Safety Dispatch and PSAP	incident information	Planned
		resource deployment status	Planned
		road network conditions	Planned
		traffic images	Planned
	Municipal PWD	incident information	Planned
		maint and constr resource request	Planned
		road network conditions	Planned
		work plan feedback	Planned
	Municipal Traffic Operations Center	traffic information coordination	Planned
	Municipal Website	road network conditions	Planned
	Private Sector Traveler Information Services	road network conditions	Planned
		traffic information coordination	Planned
	Private Tow/Wrecker Dispatch	incident information	Planned
		resource deployment status	Planned
		road network conditions	Planned
	Private Transportation Provider Operations	road network conditions	Planned
	Public/Private Ambulance Dispatch	incident information	Planned
		resource deployment status	Planned
		road network conditions	Planned
	Rail Operations Centers	hri advisories	Planned
		railroad advisories	Planned
		railroad schedules	Planned
	Regional Utility Companies	work plan feedback	Planned
	TxDOT 511 System	road network conditions	Planned



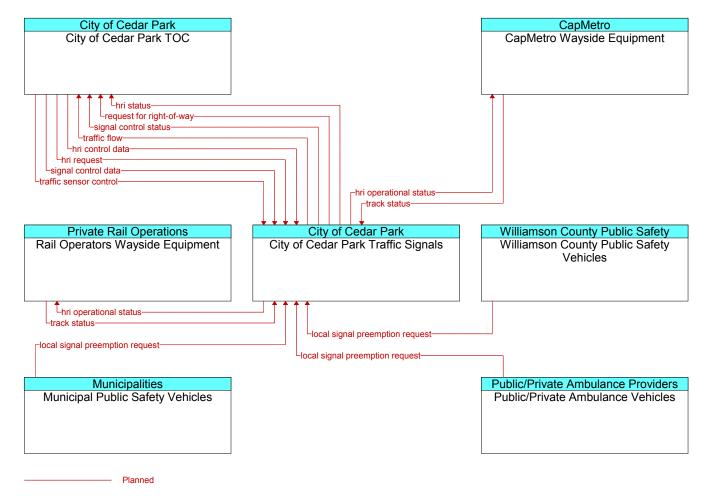


Source Element	Destination Element	Flow	Status
City of Cedar Park TOC (continued)	TxDOT Austin District TMC (CTECC)	amber alert confirmation_ud	Planned
		traffic images_ud	Planned
		traffic information coordination	Planned
	USGS Flood Monitoring Center	incident information	Planned
	Williamson County Emergency Communications	incident information	Planned
	Center	resource deployment status	Planned
		road network conditions	Planned
		traffic images	Planned
	Williamson County EOC	alert status	Planned
		emergency plan coordination	Planned
		incident information	Planned
		resource deployment status	Planned
		road network status assessment	Planned
	Williamson County Maintenance and Construction	incident information	Planned
	Operations	maint and constr resource request	Planned
		road network conditions	Planned
		work plan feedback	Planned





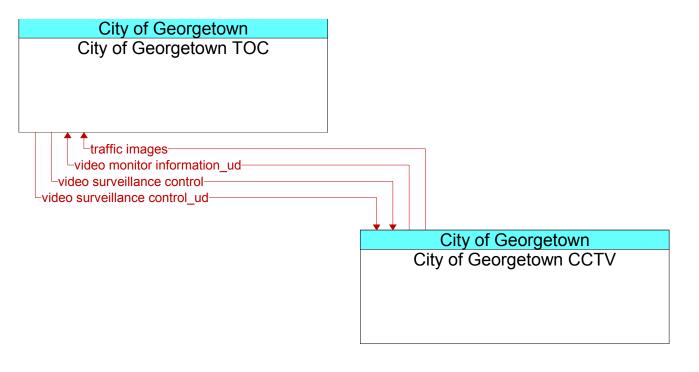








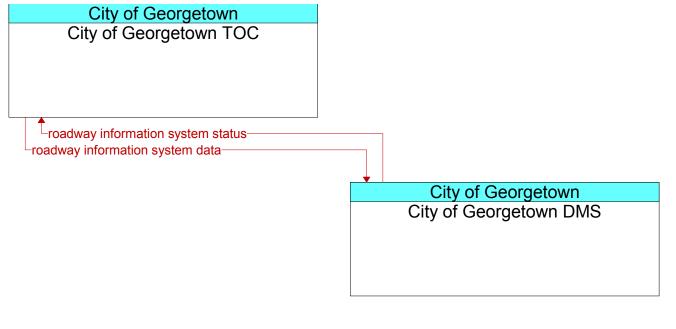
#### Figure D75 – City of Georgetown CCTV Interfaces







# Figure D76 – City of Georgetown DMS Interfaces

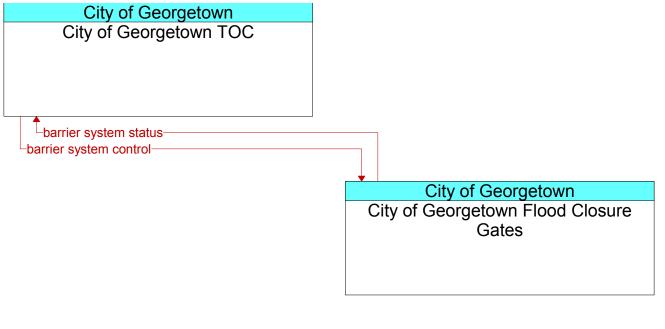


— Planned





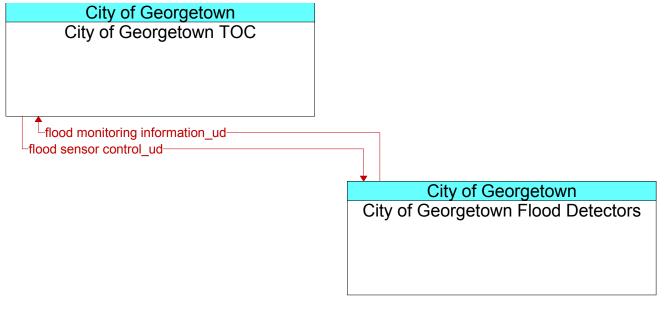
# Figure D77 – City of Georgetown Flood Closure Gates Interfaces







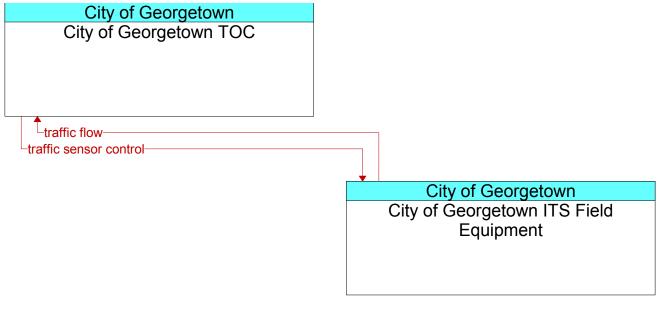
# Figure D78 – City of Georgetown Flood Detectors Interfaces





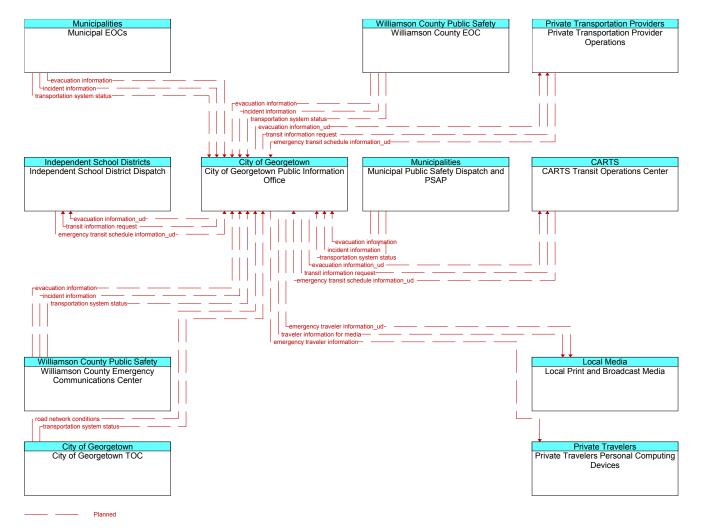


# Figure D79 – City of Georgetown ITS Field Equipment Interfaces







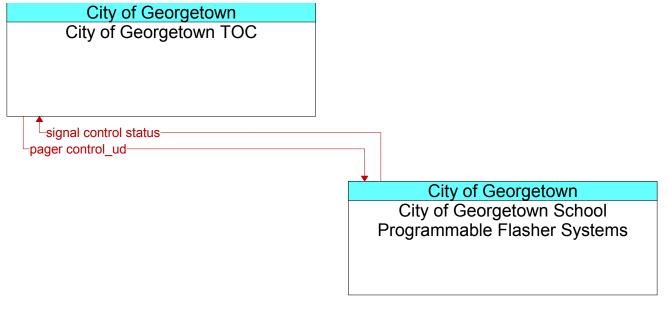


#### Figure D80 – City of Georgetown Public Information Office Interfaces





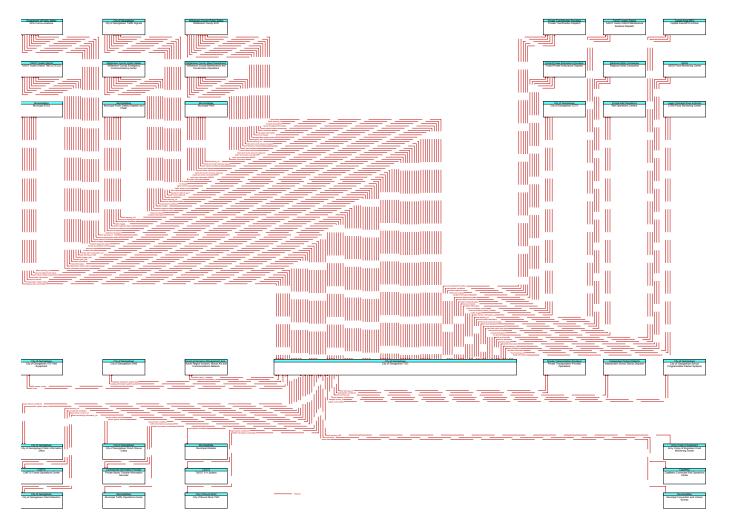
### Figure D81 – City of Georgetown School Programmable Flasher Systems Interfaces







# Figure D82 – City of Georgetown TOC Interfaces







Source Element	Destination Element	Flow	Status
City of Georgetown TOC	Austin Region Incident, Mutual Aid and	incident report_ud	Planned
	Communications Network	incident response coordination_ud	Planned
	Capital Area MPO Archive	traffic archive data	Planned
	CapMetro Commuter Rail Operations Center	hri advisories	Planned
	CARTS Transit Operations Center	flood warning_ud	Planned
		road network conditions	Planned
	City of Georgetown CCTV	video surveillance control	Planned
		video surveillance control_ud	Planned
	City of Georgetown DMS	roadway information system data	Planned
	City of Georgetown Flood Closure Gates	barrier system control	Planned
	City of Georgetown Flood Detectors	flood sensor control_ud	Planned
	City of Georgetown ITS Field Equipment	traffic sensor control	Planned
	City of Georgetown Public Information Office	road network conditions	Planned
		transportation system status	Planned
	City of Georgetown School Programmable Flasher Systems	pager control_ud	Planned
	City of Georgetown Traffic Signals	hri control data	Planned
		hri request	Planned
		signal control data	Planned
		traffic sensor control	Planned
	City of Round Rock TMC	traffic information coordination	Planned
	DPS Communications	flood warning_ud	Planned
		incident information	Planned
		resource deployment status	Planned
		road network conditions	Planned
		traffic images	Planned





Source Element	Destination Element	Flow	Status
City of Georgetown TOC (continued)	Independent School District Dispatch	flood warning_ud	Planned
		road network conditions	Planned
	LCRA Flood Monitoring Center	incident information	Planned
	Municipal EOCs	emergency plan coordination	Planned
		flood warning_ud	Planned
		resource deployment status	Planned
		road network status assessment	Planned
	Municipal Public Safety Dispatch and PSAP	flood warning_ud	Planned
		incident information	Planned
		resource deployment status	Planned
		road network conditions	Planned
		traffic images	Planned
	Municipal PWD	flood warning_ud	Planned
		incident information	Planned
		maint and constr resource request	Planned
		road network conditions	Planned
		work plan feedback	Planned
	Municipal Traffic Operations Center	traffic information coordination	Planned
	Municipal Website	road network conditions	Planned
	Private Sector Traveler Information Services	road network conditions	Planned
		traffic information coordination	Planned
	Private Tow/Wrecker Dispatch	incident information	Planned
		resource deployment status	Planned
		road network conditions	Planned
	Private Transportation Provider Operations	flood warning_ud	Planned
		road network conditions	Planned





Source Element	Destination Element	Flow	Status
City of Georgetown TOC (continued)	Public/Private Ambulance Dispatch	incident information	Planned
		resource deployment status	Planned
		road network conditions	Planned
	Rail Operations Centers	hri advisories	Planned
		railroad advisories	Planned
		railroad schedules	Planned
	Regional Utility Companies	work plan feedback	Planned
	TxDOT 511 System	road network conditions	Planned
	TxDOT Austin District Maintenance Sections Dispatch	flood warning_ud	Planned
	TxDOT Austin District TMC (CTECC)	amber alert confirmation_ud	Planned
		flood warning_ud	Planned
		traffic images_ud	Planned
		traffic information coordination	Planned
	USGS Flood Monitoring Center	incident information	Planned
	Williamson County Emergency Communications Center	flood warning_ud	Planned
		incident information	Planned
		resource deployment status	Planned
		road network conditions	Planned
		traffic images	Planned
	Williamson County EOC	alert status	Planned
		emergency plan coordination	Planned
		flood warning_ud	Planned
		incident information	Planned
		resource deployment status	Planned
		road network status assessment	Planned



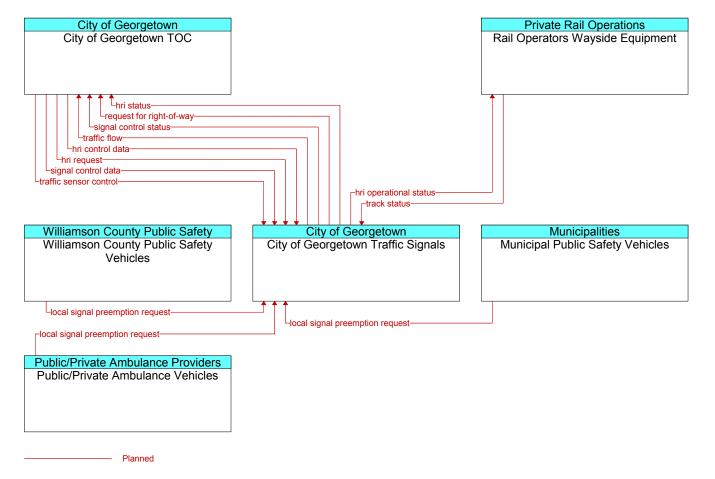


Source Element	Destination Element	Flow	Status
City of Georgetown TOC (continued)	Operations	flood warning_ud	Planned
		incident information	Planned
		maint and constr resource request	Planned
		road network conditions	Planned
		work plan feedback	Planned





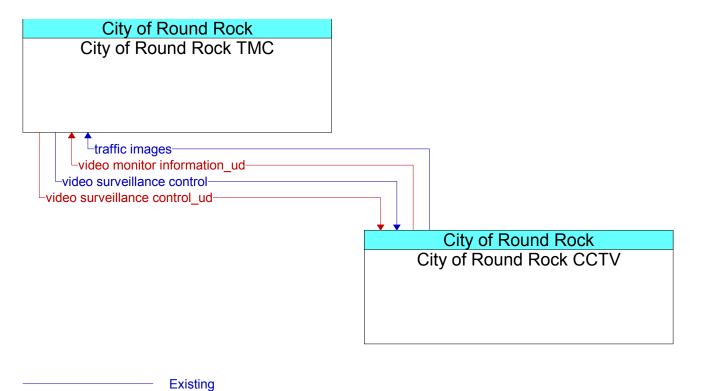








#### Figure D84 – City of Round Rock CCTV Interfaces

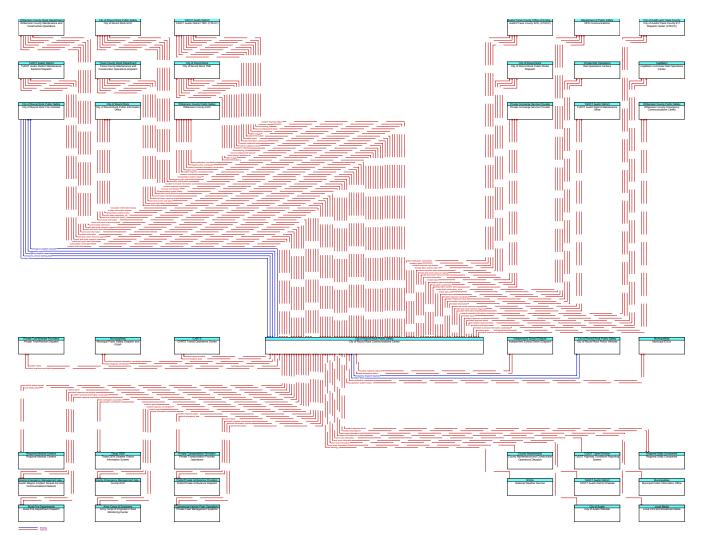


Planned





# Figure D85 – City of Round Rock Communications Center Interfaces



01/31/07





Source Element	Destination Element	Flow	Status
City of Round Rock Communications Center	Army Corps of Engineers Flood Monitoring Center	incident report	Planned
		threat information coordination	Planned
	Austin Region Incident, Mutual Aid and	incident report	Planned
	Communications Network	incident response coordination	Planned
	Austin/Travis County EOC (CTECC)	alert notification coordination	Planned
		incident report	Planned
		incident response coordination	Planned
		transportation system status	Planned
	CapMetro Commuter Rail Operations Center	incident information	Planned
		incident response status	Planned
	CARTS Transit Operations Center	incident response status	Planned
	City of Austin/Travis County 911 Dispatch Center (CTECC)	incident command information coordination	Planned
		incident report	Planned
		incident response coordination	Planned
	City of Round Rock EOC	emergency plan coordination	Planned
		evacuation coordination	Planned
		incident command information coordination	Planned
		incident response coordination	Planned
		resource coordination	Planned
		transportation system status	Planned
	City of Round Rock Fire Vehicles	emergency dispatch requests	Existing
		suggested route	Existing
	City of Round Rock Police Vehicles	emergency dispatch requests	Existing
	City of Round Rock Public Information Office	evacuation information	Planned
		incident information	Planned
		transportation system status	Planned





Source Element	Destination Element	Flow	Status
City of Round Rock Communications Center	City of Round Rock Public Works Dispatch	incident information	Planned
(continued)		incident response status	Planned
		maint and constr resource request	Planned
	City of Round Rock TMC	incident information	Planned
		incident response status	Planned
		remote surveillance control	Planned
		resource request	Planned
	County EOC	incident report	Planned
		incident response coordination	Planned
	DPS Communications	amber alert confirmation_ud	Planned
		amber alert_ud	Planned
		incident report	Planned
		incident response coordination	Planned
	Independent School District Dispatch	incident response status	Planned
	Local Print and Broadcast Media	incident information for media	Planned
	Municipal EOCs	alert notification coordination	Planned
		transportation system status	Planned
	Municipal Public Safety Dispatch and PSAP	incident command information coordination	Planned
		incident response coordination	Planned
	Private Concierge Service Provider	emergency plan coordination	Planned
		evacuation coordination	Planned
		transportation system status	Planned
	Private Fleet Management Systems	hazmat information request	Planned
	Private Tow/Wrecker Dispatch	incident report	Planned
		incident response coordination	Planned
	Private Transportation Provider Operations	incident response status	Planned
	Public/Private Ambulance Dispatch	incident report	Planned
		incident response coordination	Planned





Source Element	Destination Element	Flow	Status
City of Round Rock Communications Center (continued)	Rail Operations Centers	incident information	Planned
		incident response status	Planned
	Regional Medical Centers	care facility status request	Planned
	Regional Utility Companies	incident information	Planned
		incident response status	Planned
	Rural Fire Department Dispatch	incident command information coordination	Planned
		incident response coordination	Planned
	Texas DEM Disaster District Information System	alert notification coordination	Planned
		evacuation coordination	Planned
	Travis County Maintenance and Construction	incident information	Planned
	Operations Dispatch	maint and constr resource request	Planned
	TxDOT Austin District Maintenance Office	incident information	Planned
		maint and constr resource request	Planned
	TxDOT Austin District Maintenance Sections Dispatch	incident information	Planned
		maint and constr resource request	Planned
	TxDOT Austin District TMC (CTECC)	incident information	Planned
		incident report	Planned
		incident response status	Planned
		resource request	Planned
		threat information coordination	Planned
	Williamson County Emergency Communications	incident command information coordination	Planned
	Center	incident report	Planned
		incident response coordination	Planned
	Williamson County EOC	alert notification coordination	Planned
		emergency plan coordination	Planned
		incident command information coordination	Planned
		incident report	Planned
		incident response coordination	Planned



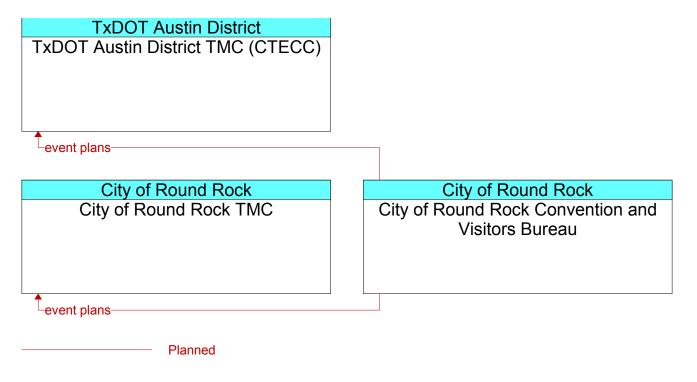


Source Element	Destination Element	Flow	Status
City of Round Rock Communications Center	s Center Williamson County EOC (continued) r	resource coordination	Planned
(continued)		transportation system status	Planned
	Williamson County Maintenance and Construction	incident information	Planned
	Operations	maint and constr resource request	Planned





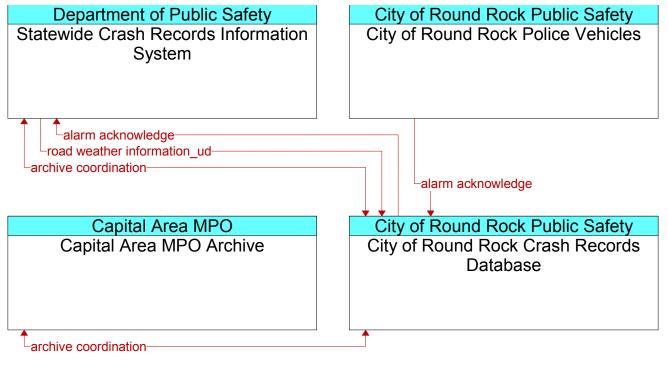
#### Figure D86 – City of Round Rock Convention and Visitors Bureau Interfaces







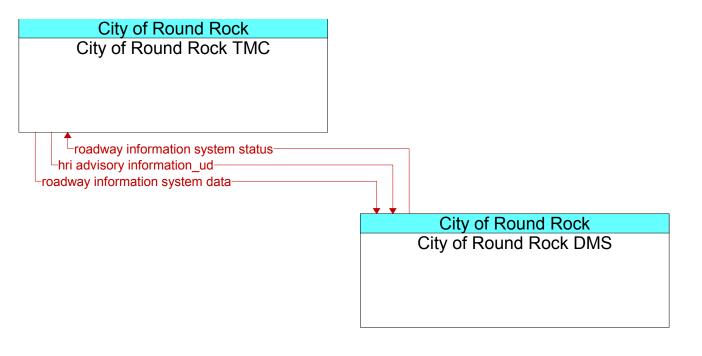
### Figure D87 – City of Round Rock Crash Records Database Interfaces







### Figure D88 – City of Round Rock DMS Interfaces

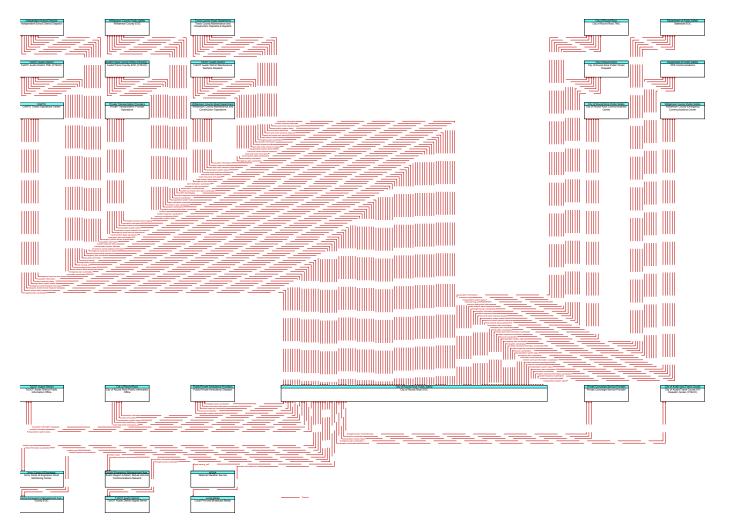


- Planned





# Figure D89 – City of Round Rock EOC Interfaces







Source Element	Destination Element	Flow	Status
City of Round Rock EOC	Army Corps of Engineers Flood Monitoring Center	incident report	Planned
		threat information coordination	Planned
	Austin Region Incident, Mutual Aid and	incident report	Planned
	Communications Network	incident response coordination	Planned
	Austin/Travis County EOC (CTECC)	alert notification coordination	Planned
		emergency plan coordination	Planned
		evacuation coordination	Planned
		incident command information coordination	Planned
		incident report	Planned
		incident response coordination	Planned
		resource coordination	Planned
		transportation system status	Planned
	CARTS Transit Operations Center	emergency plan coordination	Planned
		emergency transit service request	Planned
		evacuation information	Planned
		incident response status	Planned
		transportation system status	Planned
	City of Austin/Travis County 911 Dispatch Center (CTECC)	emergency plan coordination	Planned
		evacuation coordination	Planned
	City of Round Rock Communications Center	emergency plan coordination	Planned
		evacuation coordination	Planned
		incident command information coordination	Planned
		incident response coordination	Planned
		resource coordination	Planned
		transportation system status	Planned





Source Element	Destination Element	Flow	Status
City of Round Rock EOC (continued)	City of Round Rock Public Information Office	evacuation information	Planned
		incident information	Planned
		transportation system status	Planned
	City of Round Rock Public Works Dispatch	emergency plan coordination	Planned
		evacuation information	Planned
		incident response status	Planned
		maint and constr resource request	Planned
		transportation system status	Planned
	City of Round Rock TMC	emergency plan coordination	Planned
		evacuation information	Planned
		resource request	Planned
		transportation system status	Planned
	County EOC	incident report	Planned
		incident response coordination	Planned
	DPS Communications	emergency plan coordination	Planned
		evacuation coordination	Planned
		incident command information coordination	Planned
		incident response coordination	Planned
		resource coordination	Planned
		transportation system status	Planned
	Independent School District Dispatch	emergency plan coordination	Planned
		emergency transit service request	Planned
		evacuation information	Planned
		incident response status	Planned
		transportation system status	Planned
	Local Print and Broadcast Media	incident information for media	Planned





Source Element	Destination Element	Flow	Status
City of Round Rock EOC (continued)	Private Concierge Service Provider	emergency plan coordination	Planned
		evacuation coordination	Planned
		transportation system status	Planned
	Private Transportation Provider Operations	emergency plan coordination	Planned
		emergency transit service request	Planned
		evacuation information	Planned
		incident response status	Planned
		transportation system status	Planned
	Public/Private Ambulance Dispatch	emergency plan coordination	Planned
		incident command information coordination	Planned
		incident response coordination	Planned
		resource coordination	Planned
		transportation system status	Planned
	Statewide EOC	emergency plan coordination	Planned
		evacuation coordination	Planned
		incident command information coordination	Planned
		incident response coordination	Planned
		resource coordination	Planned
		transportation system status	Planned
	Travis County Maintenance and Construction Operations Dispatch	emergency plan coordination	Planned
		evacuation information	Planned
		incident response status	Planned
		maint and constr resource request	Planned
		transportation system status	Planned
	TxDOT Austin District Maintenance Sections Dispatch	emergency plan coordination	Planned
		evacuation information	Planned
		incident response status	Planned





Source Element	Destination Element	Flow	Status
City of Round Rock EOC (continued)	TxDOT Austin District Maintenance Sections Dispatch (continued)	maint and constr resource request	Planned
		transportation system status	Planned
	TxDOT Austin District Public Information Office	evacuation information	Planned
		incident information	Planned
		transportation system status	Planned
	TxDOT Austin District Signal Server	emergency plan coordination	Planned
		evacuation information	Planned
	TxDOT Austin District TMC (CTECC)	emergency plan coordination	Planned
		evacuation coordination	Planned
		evacuation information	Planned
		resource request	Planned
		transportation system status	Planned
	Williamson County Emergency Communications Center	emergency plan coordination	Planned
		evacuation coordination	Planned
		incident command information coordination	Planned
		incident response coordination	Planned
		resource coordination	Planned
		transportation system status	Planned
	Williamson County EOC	alert notification coordination	Planned
		emergency plan coordination	Planned
		evacuation coordination	Planned
		incident command information coordination	Planned
		incident report	Planned
		incident response coordination	Planned
		resource coordination	Planned
		transportation system status	Planned



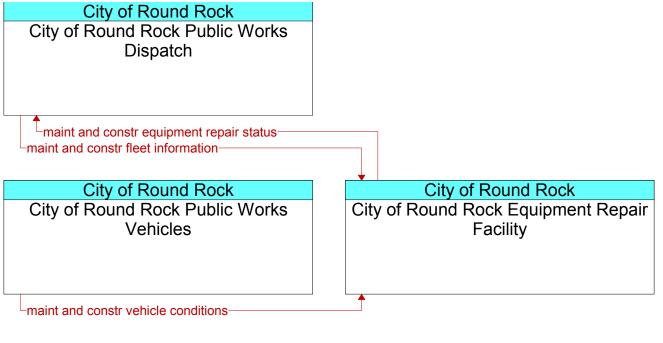


Source Element	Destination Element	Flow	Status
City of Round Rock EOC (continued)	Operations	emergency plan coordination	Planned
		evacuation information	Planned
		incident response status	Planned
		maint and constr resource request	Planned
		transportation system status	Planned





## Figure D90 – City of Round Rock Equipment Repair Facility Interfaces



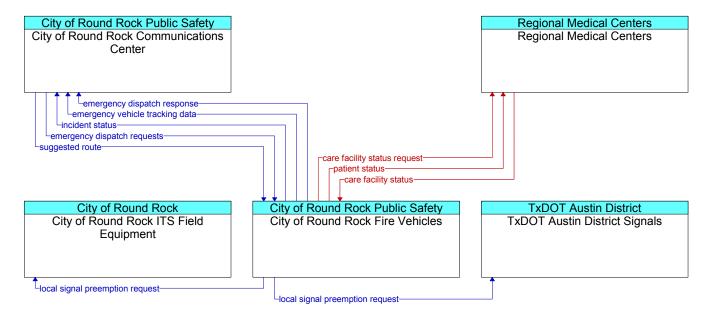
- Planned

D-140







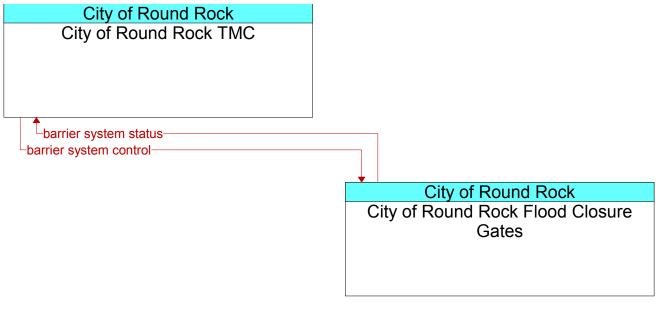








## Figure D92 – City of Round Rock Flood Closure Gates Interfaces

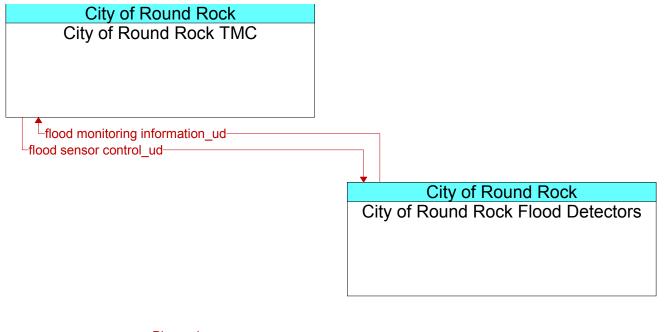


---- Planned





## Figure D93 – City of Round Rock Flood Detectors Interfaces

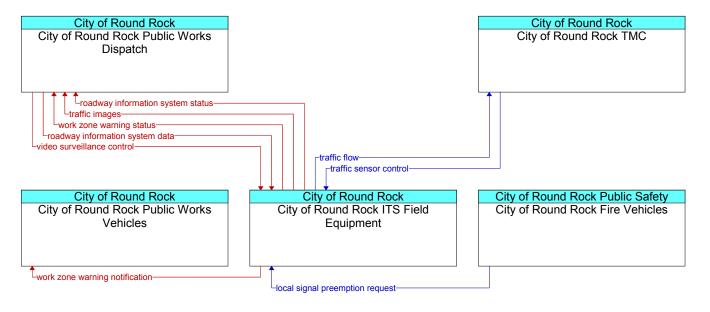


----- Planned







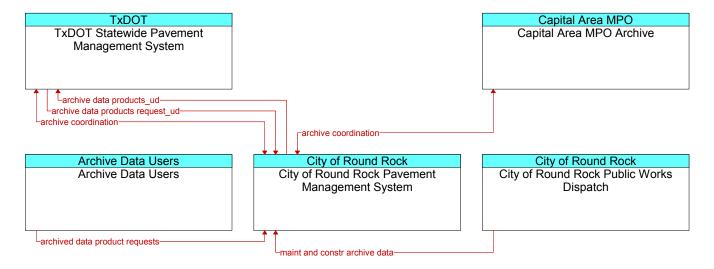








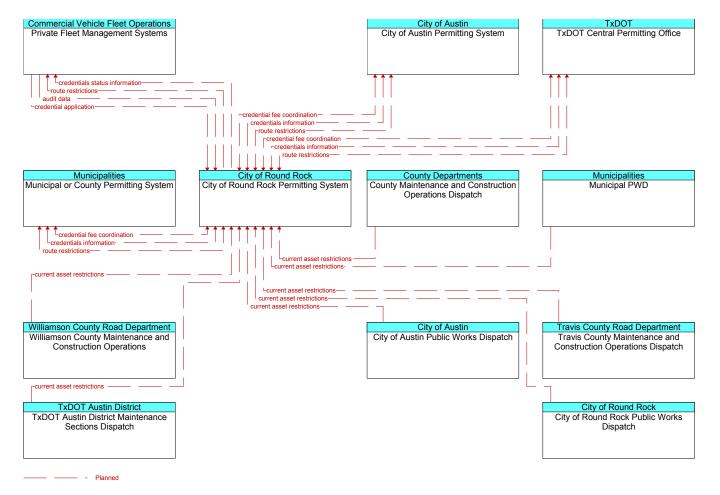




----- Planned





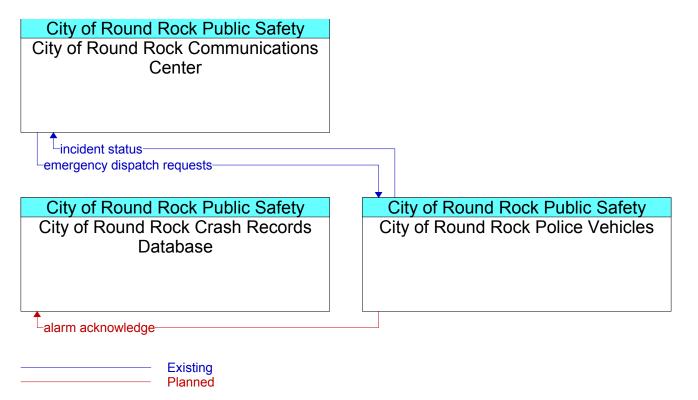


#### Figure D96 – City of Round Rock Permitting System Interfaces



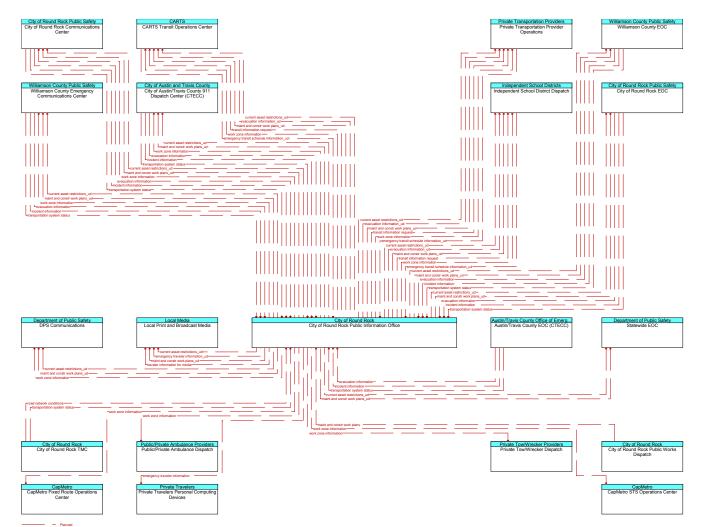


#### Figure D97 – City of Round Rock Police Vehicles Interfaces







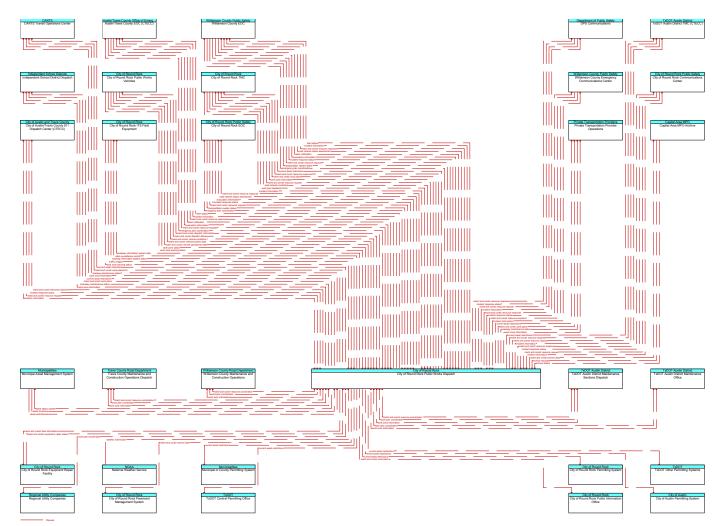


## Figure D98 – City of Round Rock Public Information Office Interfaces





# Figure D99 – City of Round Rock Public Works Dispatch Interfaces







Source Element	Destination Element	Flow	Status
City of Round Rock Public Works Dispatch	Works Dispatch Austin/Travis County EOC (CTECC)	alert status	Planned
		emergency plan coordination	Planned
		incident information	Planned
		maint and constr resource response	Planned
	Capital Area MPO Archive	maint and constr archive data	Planned
	CARTS Transit Operations Center	current asset restrictions	Planned
		maint and constr work plans	Planned
		roadway maintenance status	Planned
		work zone information	Planned
	City of Austin Permitting System	current asset restrictions	Planned
	City of Austin/Travis County 911 Dispatch Center	incident information	Planned
	(CTECC)	maint and constr resource response	Planned
	City of Round Rock Communications Center	incident information	Planned
		maint and constr resource response	Planned
	City of Round Rock EOC	emergency plan coordination	Planned
		maint and constr resource response	Planned
		road network status assessment	Planned
	City of Round Rock Equipment Repair Facility	maint and constr fleet information	Planned
	City of Round Rock ITS Field Equipment	roadway information system data	Planned
		video surveillance control	Planned
	City of Round Rock Pavement Management System	maint and constr archive data	Planned
	City of Round Rock Permitting System	current asset restrictions	Planned
	City of Round Rock Public Information Office	maint and constr work plans	Planned
	City of Round Rock Public Works Vehicles	maint and constr dispatch information	Planned
	City of Round Rock TMC	current asset restrictions	Planned
		incident information	Planned
		maint and constr resource response	Planned





Source Element	Destination Element	Flow	Status
City of Round Rock Public Works Dispatch (continued)	Dispatch City of Round Rock TMC (continued)	maint and constr work plans	Planned
		work zone information	Planned
	DPS Communications	incident information	Planned
		maint and constr resource response	Planned
	Independent School District Dispatch	current asset restrictions	Planned
		maint and constr work plans	Planned
		roadway maintenance status	Planned
		work zone information	Planned
	Municipal Asset Management System	asset status update	Planned
	Municipal or County Permitting System	current asset restrictions	Planned
	Private Transportation Provider Operations	current asset restrictions	Planned
		maint and constr work plans	Planned
		roadway maintenance status	Planned
		work zone information	Planned
	Regional Utility Companies	work plan coordination	Planned
	Travis County Maintenance and Construction Operations Dispatch	maint and constr resource coordination	Planned
		work plan coordination	Planned
		work zone information	Planned
	TxDOT Austin District Maintenance Office	work plan coordination	Planned
		work zone information	Planned
	TxDOT Austin District Maintenance Sections	maint and constr resource coordination	Planned
	Dispatch	work plan coordination	Planned
		work zone information	Planned
	TxDOT Austin District TMC (CTECC)	current asset restrictions	Planned
		incident information	Planned
		maint and constr resource response	Planned
	TxDOT Central Permitting Office	current asset restrictions	Planned
	TxDOT Other Permitting Systems	current asset restrictions	Planned



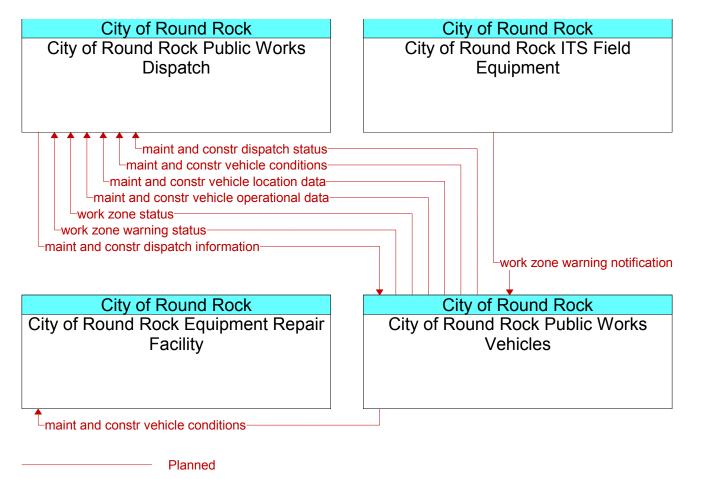


Source Element	Destination Element	Flow	Status
City of Round Rock Public Works Dispatch	Williamson County Emergency Communications	incident information	Planned
(continued)	Center	maint and constr resource response	Planned
	Williamson County EOC	alert status	Planned
		emergency plan coordination	Planned
		incident information	Planned
		maint and constr resource response	Planned
		road network status assessment	Planned
	Williamson County Maintenance and Construction	maint and constr resource coordination	Planned
	Operations	work plan coordination	Planned
		work zone information	Planned





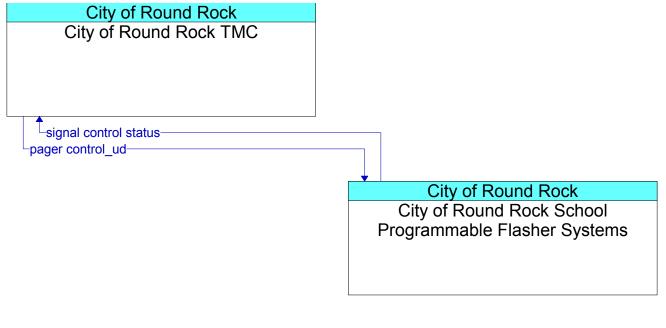
#### Figure D100 – City of Round Rock Public Works Vehicles Interfaces







## Figure D101 – City of Round Rock School Programmable Flasher Systems Interfaces



— Existing

Austin Region

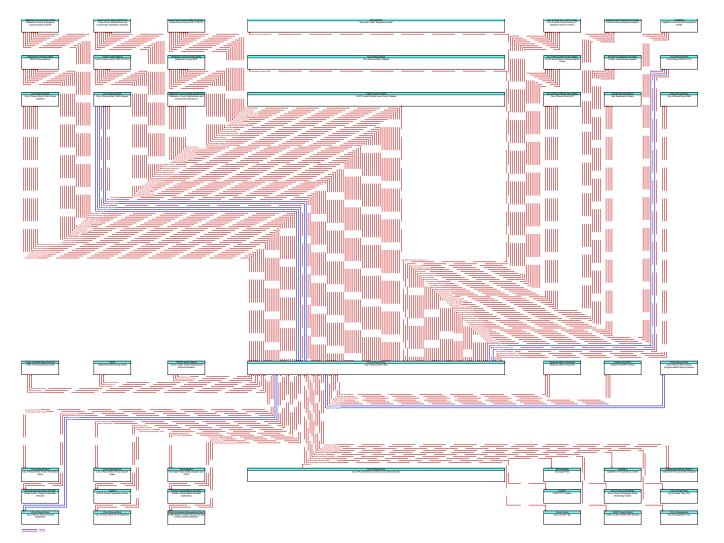
Appendix D

Regional ITS Architecture





## Figure D102 – City of Round Rock TMC Interfaces







Source Element	Destination Element	Flow	Status
City of Round Rock TMC	Austin Region Incident, Mutual Aid and	incident report_ud	Planned
	Communications Network	incident response coordination_ud	Planned
	Austin/Travis County EOC (CTECC)	alert status	Planned
		emergency plan coordination	Planned
		flood warning_ud	Planned
		incident information	Planned
		resource deployment status	Planned
		road network status assessment	Planned
	Capital Area MPO Archive	traffic archive data	Planned
	CapMetro Commuter Rail Operations Center	hri advisories	Planned
	CapMetro STS Operations Center	road network conditions	Planned
	CARTS Transit Operations Center	flood warning_ud	Planned
		road network conditions	Planned
	City of Austin TMC	traffic information coordination	Planned
	City of Austin/Travis County 911 Dispatch Center	flood warning_ud	Planned
	(CTECC)	incident information	Planned
		resource deployment status	Planned
		road network conditions	Planned
		traffic images	Planned
	City of Cedar Park TOC	traffic information coordination	Planned
	City of Georgetown TOC	traffic information coordination	Planned
	City of Round Rock CCTV	video surveillance control	Existing
		video surveillance control_ud	Planned
	City of Round Rock Communications Center	flood warning_ud	Planned
		incident information	Planned
		resource deployment status	Planned





Source Element	Destination Element	Flow	Status
City of Round Rock TMC (continued)	City of Round Rock Communications Center	road network conditions	Planned
	(continued)	traffic images	Planned
	City of Round Rock DMS	hri advisory information_ud	Planned
		roadway information system data	Planned
	City of Round Rock EOC	emergency plan coordination	Planned
		flood warning_ud	Planned
		resource deployment status	Planned
		road network status assessment	Planned
	City of Round Rock Flood Closure Gates	barrier system control	Planned
	City of Round Rock Flood Detectors	flood sensor control_ud	Planned
	City of Round Rock ITS Field Equipment	traffic sensor control	Existing
	City of Round Rock Public Information Office	road network conditions	Planned
		transportation system status	Planned
	City of Round Rock Public Works Dispatch	incident information	Planned
		maint and constr resource request	Planned
		road network conditions	Planned
		work plan feedback	Planned
	City of Round Rock School Programmable Flasher Systems	pager control_ud	Existing
	City of Round Rock Traffic Signals	hri control data	Planned
		hri request	Planned
		signal control data	Existing
		traffic sensor control	Existing
	City of Round Rock Website	road network conditions	Planned
	DPS Communications	flood warning_ud	Planned
		incident information	Planned
		resource deployment status	Planned
		road network conditions	Planned





Source Element	Destination Element	Flow	Status
City of Round Rock TMC (continued)	DPS Communications (continued)	traffic images	Planned
	Independent School District Dispatch	flood warning_ud	Planned
		road network conditions	Planned
	LCRA Flood Monitoring Center	incident information	Planned
	Municipal Public Safety Dispatch and PSAP	road network conditions	Planned
		traffic images	Planned
	Municipal PWD	flood warning_ud	Planned
	Municipal Traffic Operations Center	traffic information coordination	Planned
	Private Sector Traveler Information Services	road network conditions	Planned
		traffic information coordination	Planned
	Private Tow/Wrecker Dispatch	incident information	Planned
		resource deployment status	Planned
		road network conditions	Planned
	Private Transportation Provider Operations	flood warning_ud	Planned
		road network conditions	Planned
	Public/Private Ambulance Dispatch	incident information	Planned
		resource deployment status	Planned
		road network conditions	Planned
	Rail Operations Centers	hri advisories	Planned
		railroad advisories	Planned
		railroad schedules	Planned
	Regional Utility Companies	work plan feedback	Planned
	Travis County Maintenance and Construction	flood warning_ud	Planned
	Operations Dispatch	incident information	Planned
		maint and constr resource request	Planned
		road network conditions	Planned
		work plan feedback	Planned
	TxDOT 511 System	road network conditions	Planned



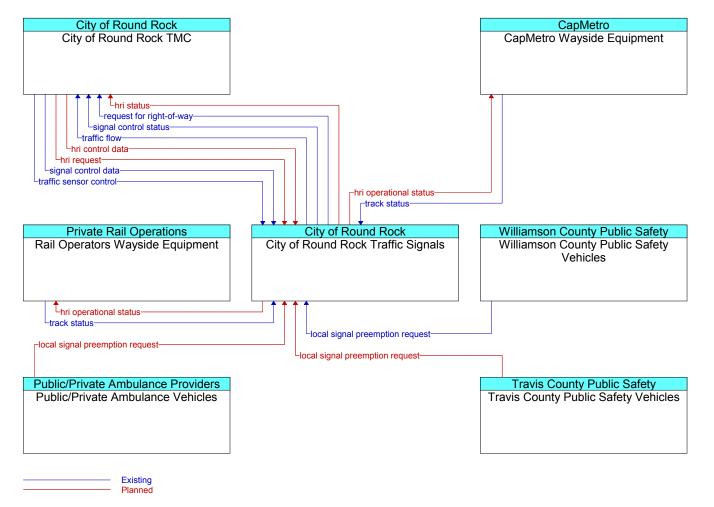


Source Element	Destination Element	Flow	Status
City of Round Rock TMC (continued)	TxDOT Austin District Field Sensors	roadway equipment coordination_ud	Planned
	TxDOT Austin District Lane Control Signals	roadway equipment coordination_ud	Planned
	TxDOT Austin District Maintenance Sections Dispatch	flood warning_ud	Planned
	TxDOT Austin District TMC (CTECC)	amber alert confirmation_ud	Planned
		flood warning_ud	Planned
		traffic images_ud	Planned
		traffic information coordination	Planned
	USGS Flood Monitoring Center	incident information	Planned
	Williamson County Emergency Communications	flood warning_ud	Planned
	Center	incident information	Planned
		resource deployment status	Planned
		road network conditions	Planned
		traffic images	Planned
	Williamson County EOC	alert status	Planned
		emergency plan coordination	Planned
		flood warning_ud	Planned
		incident information	Planned
		resource deployment status	Planned
		road network status assessment	Planned
	Williamson County Maintenance and Construction	flood warning_ud	Planned
	Operations	incident information	Planned
		maint and constr resource request	Planned
		road network conditions	Planned
		work plan feedback	Planned





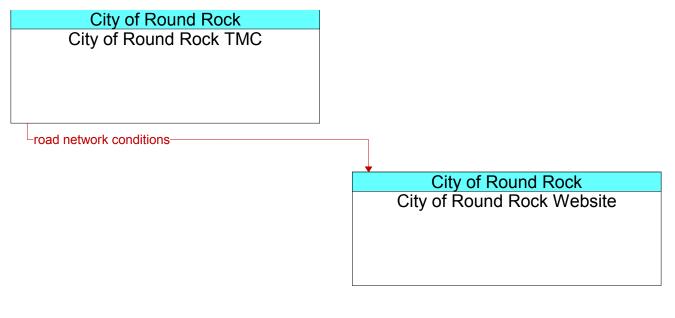








## Figure D104 – City of Round Rock Website Interfaces

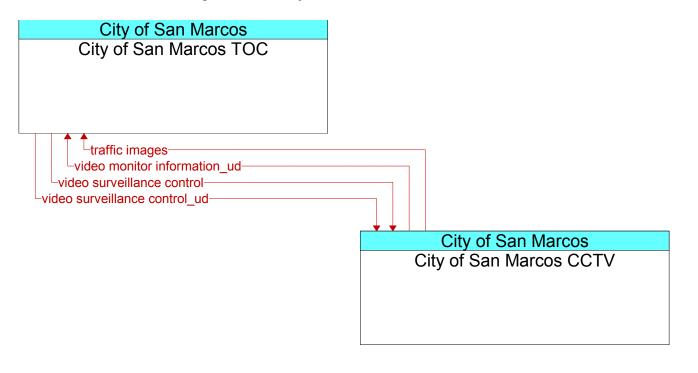


— Planned





#### Figure D105 – City of San Marcos CCTV Interfaces

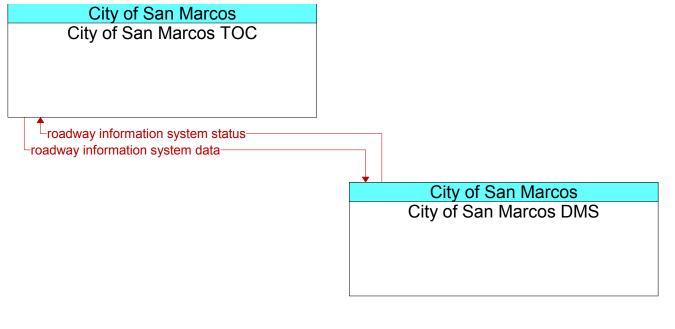


----- Planned





### Figure D106 – City of San Marcos DMS Interfaces

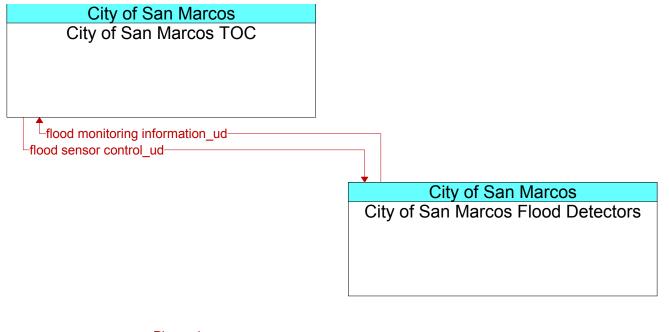


— Planned





## Figure D107 – City of San Marcos Flood Detectors Interfaces

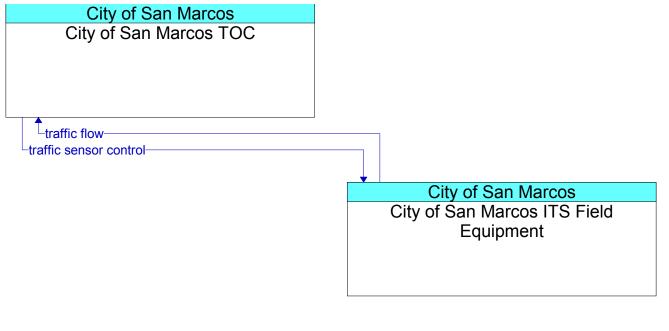


----- Planned





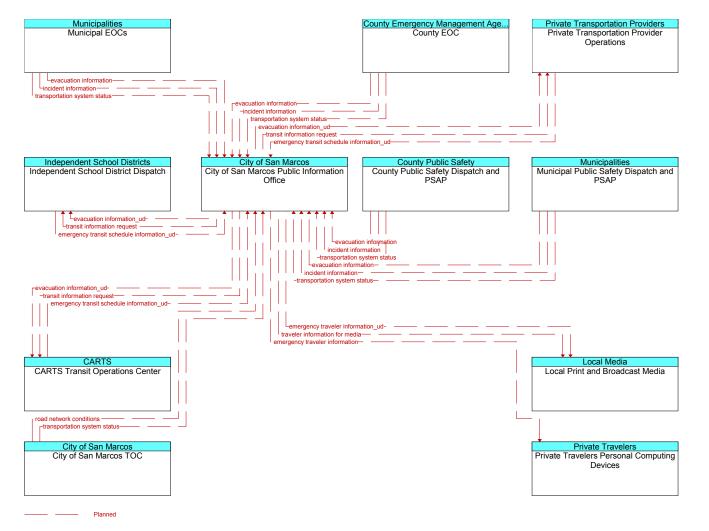
### Figure D108 – City of San Marcos ITS Field Equipment Interfaces



----- Existing





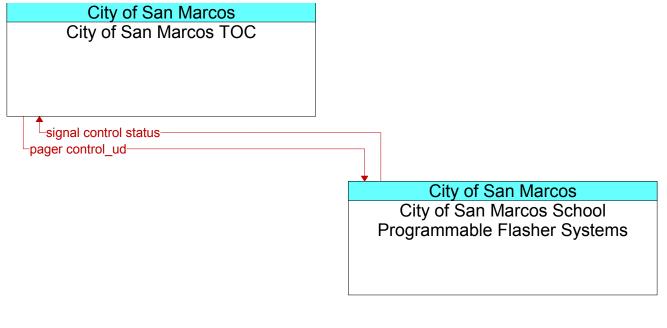


#### Figure D109 – City of San Marcos Public Information Office Interfaces





#### Figure D110 – City of San Marcos School Programmable Flasher Systems Interfaces

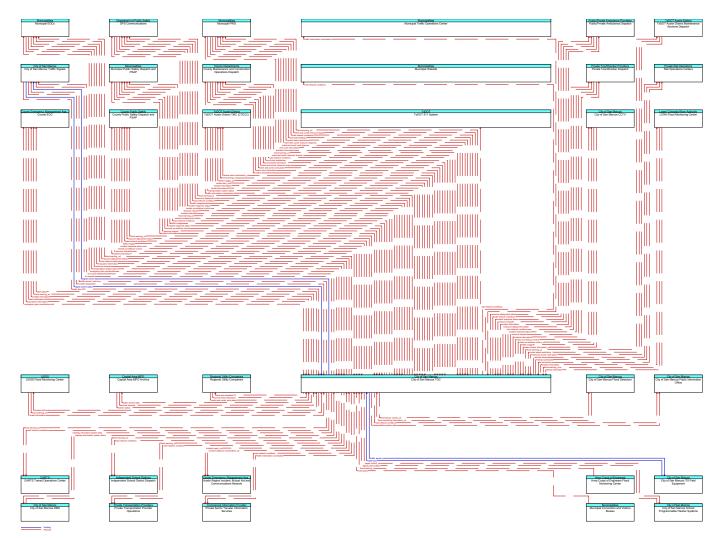


---- Planned





# Figure D111 – City of San Marcos TOC Interfaces







Source Element	Destination Element	Flow	Status
City of San Marcos TOC	Austin Region Incident, Mutual Aid and	incident report_ud	Planned
	Communications Network	incident response coordination_ud	Planned
	Capital Area MPO Archive	traffic archive data	Planned
	CARTS Transit Operations Center	flood warning_ud	Planned
		road network conditions	Planned
	City of San Marcos CCTV	video surveillance control	Planned
		video surveillance control_ud	Planned
	City of San Marcos DMS	roadway information system data	Planned
	City of San Marcos Flood Detectors	flood sensor control_ud	Planned
	City of San Marcos ITS Field Equipment	traffic sensor control	Existing
	City of San Marcos Public Information Office	road network conditions	Planned
		transportation system status	Planned
	City of San Marcos School Programmable Flasher Systems	pager control_ud	Planned
	City of San Marcos Traffic Signals	hri control data	Planned
		hri request	Planned
		signal control data	Existing
		traffic sensor control	Planned
	County EOC	alert status	Planned
		emergency plan coordination	Planned
		flood warning_ud	Planned
		incident information	Planned
	County Maintenance and Construction Operations	flood warning_ud	Planned
	Dispatch	incident information	Planned
		maint and constr resource request	Planned
		road network conditions	Planned
		work plan feedback	Planned





Source Element	Destination Element	Flow	Status
City of San Marcos TOC (continued)	County Public Safety Dispatch and PSAP	flood warning_ud	Planned
		incident information	Planned
		resource deployment status	Planned
		road network conditions	Planned
		traffic images	Planned
	DPS Communications	flood warning_ud	Planned
		incident information	Planned
		resource deployment status	Planned
		road network conditions	Planned
		traffic images	Planned
	Independent School District Dispatch	flood warning_ud	Planned
		road network conditions	Planned
	LCRA Flood Monitoring Center	incident information	Planned
	Municipal EOCs	emergency plan coordination	Planned
		flood warning_ud	Planned
		resource deployment status	Planned
		road network status assessment	Planned
	Municipal Public Safety Dispatch and PSAP	flood warning_ud	Planned
		incident information	Planned
		resource deployment status	Planned
		road network conditions	Planned
		traffic images	Planned
	Municipal PWD	flood warning_ud	Planned
		incident information	Planned
		maint and constr resource request	Planned
		road network conditions	Planned
		work plan feedback	Planned
	Municipal Traffic Operations Center	traffic information coordination	Planned

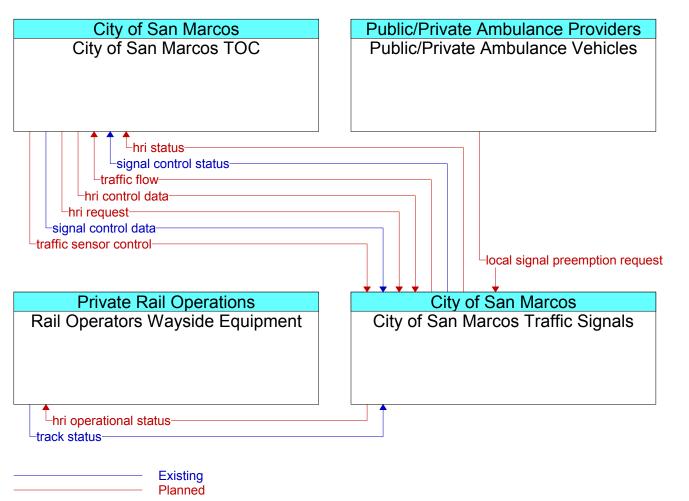




Source Element	Destination Element	Flow	Status
City of San Marcos TOC (continued)	Municipal Website	road network conditions	Planned
	Private Sector Traveler Information Services	road network conditions	Planned
		traffic information coordination	Planned
	Private Tow/Wrecker Dispatch	incident information	Planned
		resource deployment status	Planned
		road network conditions	Planned
	Private Transportation Provider Operations	flood warning_ud	Planned
		road network conditions	Planned
	Public/Private Ambulance Dispatch	incident information	Planned
		resource deployment status	Planned
		road network conditions	Planned
	Rail Operations Centers	hri advisories	Planned
		railroad advisories	Planned
		railroad schedules	Planned
	Regional Utility Companies	work plan feedback	Planned
	TxDOT 511 System	road network conditions	Planned
	TxDOT Austin District Maintenance Sections Dispatch	flood warning_ud	Planned
	TxDOT Austin District TMC (CTECC)	amber alert confirmation_ud	Planned
		flood warning_ud	Planned
		traffic images_ud	Planned
		traffic information coordination	Planned
	USGS Flood Monitoring Center	incident information	Planned





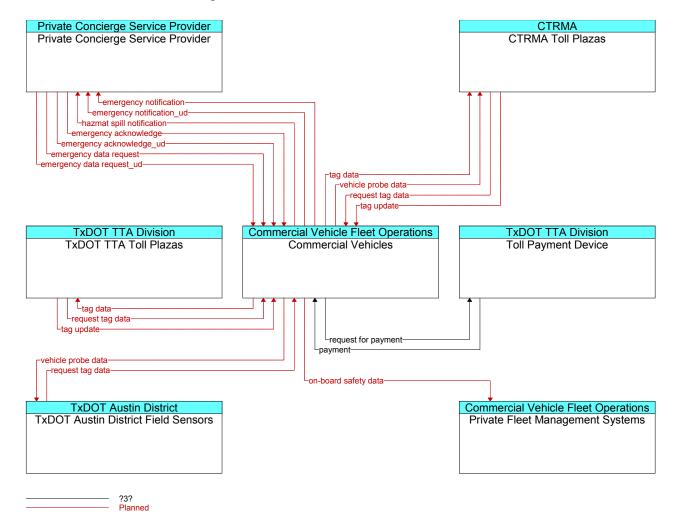


#### Figure D112 – City of San Marcos Traffic Signals Interfaces





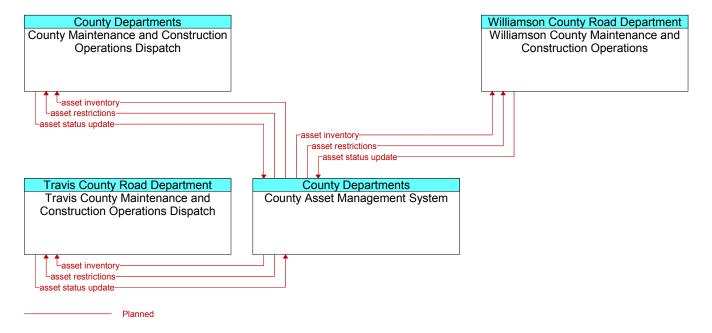
#### Figure D113 – Commercial Vehicles Interfaces







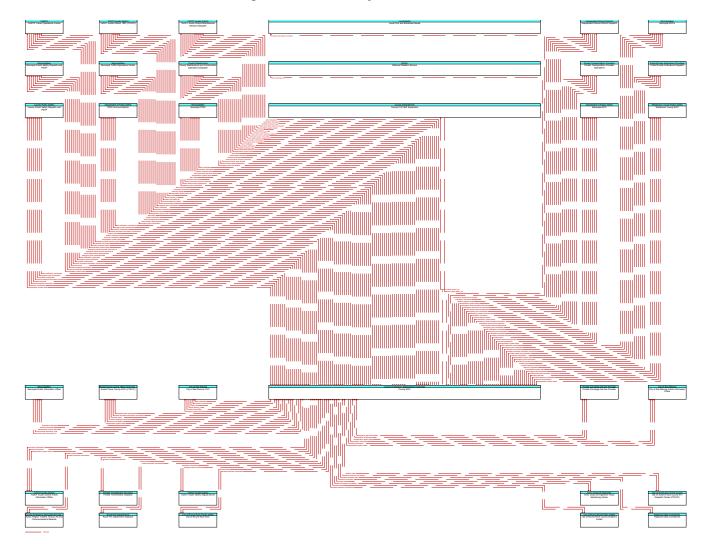








# Figure D115 – County EOC Interfaces







Source Element	Destination Element	Flow	Status
County EOC	Army Corps of Engineers Flood Monitoring Center	incident report	Planned
		threat information coordination	Planned
	Austin Region Incident, Mutual Aid and	incident report	Planned
	Communications Network	incident response coordination	Planned
	Austin/Travis County EOC (CTECC)	emergency plan coordination	Planned
		incident command information coordination	Planned
		incident report	Planned
		incident response coordination	Planned
		resource coordination	Planned
		transportation system status	Planned
	CARTS Transit Operations Center	emergency plan coordination	Planned
		emergency transit service request	Planned
		evacuation information	Planned
		incident response status	Planned
		transportation system status	Planned
	City of Austin/Travis County 911 Dispatch Center (CTECC)	incident report	Planned
		incident response coordination	Planned
	City of Round Rock Communications Center	incident report	Planned
		incident response coordination	Planned
	City of Round Rock EOC	incident report	Planned
		incident response coordination	Planned
	City of San Marcos Public Information Office	evacuation information	Planned
		incident information	Planned
		transportation system status	Planned
	City of San Marcos TOC	alert notification	Planned
		emergency plan coordination	Planned
		evacuation information	Planned





Source Element	Destination Element	Flow	Status
County EOC (continued)	County ITS Field Equipment	barrier system control_ud	Planned
	County Maintenance and Construction Operations	alert notification	Planned
	Dispatch	emergency plan coordination	Planned
		evacuation information	Planned
		incident response status	Planned
		maint and constr resource request	Planned
		transportation system status	Planned
	County Public Safety Dispatch and PSAP	alert notification coordination	Planned
		emergency plan coordination	Planned
		evacuation coordination	Planned
		incident command information coordination	Planned
		incident report	Planned
		incident response coordination	Planned
		resource coordination	Planned
		transportation system status	Planned
	DPS Communications	alert notification coordination	Planned
		emergency plan coordination	Planned
		evacuation coordination	Planned
		incident command information coordination	Planned
		incident report	Planned
		incident response coordination	Planned
		resource coordination	Planned
		transportation system status	Planned
	Independent School District Dispatch	emergency plan coordination	Planned
		emergency transit service request	Planned
		evacuation information	Planned
		incident response status	Planned
		transportation system status	Planned

01/31/07





Source Element	Destination Element	Flow	Status
County EOC (continued)	Local Print and Broadcast Media	incident information for media	Planned
	Municipal EOCs	alert notification coordination	Planned
		emergency plan coordination	Planned
		evacuation coordination	Planned
		incident command information coordination	Planned
		incident response coordination	Planned
		resource coordination	Planned
		transportation system status	Planned
	Municipal Public Information Office	evacuation information	Planned
		incident information	Planned
		transportation system status	Planned
	Municipal Public Safety Dispatch and PSAP	alert notification coordination	Planned
		emergency plan coordination	Planned
		evacuation coordination	Planned
		incident command information coordination	Planned
		incident report	Planned
		incident response coordination	Planned
		resource coordination	Planned
		transportation system status	Planned
	Municipal PWD	alert notification	Planned
		emergency plan coordination	Planned
		evacuation information	Planned
		incident response status	Planned
		maint and constr resource request	Planned
		transportation system status	Planned
	Municipal Traffic Operations Center	alert notification	Planned
		emergency plan coordination	Planned
		evacuation information	Planned

01/31/07





Source Element	Destination Element	Flow	Status
County EOC (continued)	Municipal Traffic Operations Center (continued)	resource request	Planned
		transportation system status	Planned
	Private Concierge Service Provider	emergency plan coordination	Planned
		evacuation coordination	Planned
		transportation system status	Planned
	Private Tow/Wrecker Dispatch	incident report	Planned
		incident response coordination	Planned
	Private Transportation Provider Operations	emergency plan coordination	Planned
		emergency transit service request	Planned
		evacuation information	Planned
		incident response status	Planned
		transportation system status	Planned
	Public/Private Ambulance Dispatch	emergency plan coordination	Planned
		incident command information coordination	Planned
		incident report	Planned
		incident response coordination	Planned
		resource coordination	Planned
		transportation system status	Planned
	Regional Utility Companies	incident information	Planned
		incident response status	Planned
	Rural Fire Department Dispatch	incident report	Planned
		incident response coordination	Planned
	Statewide EOC	alert notification coordination	Planned
		emergency plan coordination	Planned
		evacuation coordination	Planned
		incident command information coordination	Planned
		incident report	Planned
		incident response coordination	Planned



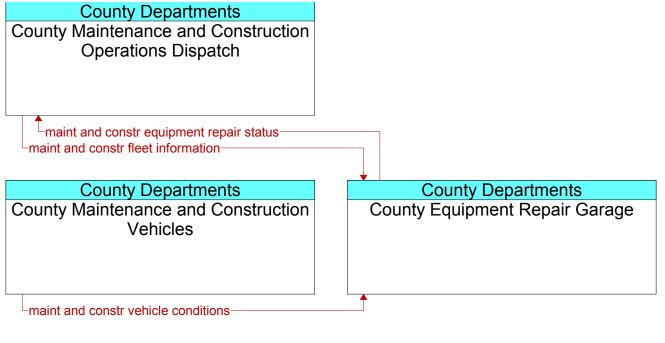


Source Element	Destination Element	Flow	Status
County EOC (continued)	Statewide EOC (continued)	resource coordination	Planned
		transportation system status	Planned
	TxDOT Austin District Maintenance Sections	alert notification	Planned
	Dispatch	emergency plan coordination	Planned
		evacuation information	Planned
		incident response status	Planned
		maint and constr resource request	Planned
		transportation system status	Planned
	TxDOT Austin District Public Information Office	evacuation information	Planned
		incident information	Planned
		transportation system status	Planned
	TxDOT Austin District Signal Server	emergency plan coordination	Planned
		evacuation information	Planned
	TxDOT Austin District TMC (CTECC)	alert notification	Planned
		emergency plan coordination	Planned
		evacuation information	Planned
		resource request	Planned
		transportation system status	Planned
	Williamson County EOC	emergency plan coordination	Planned
		incident command information coordination	Planned
		incident report	Planned
		incident response coordination	Planned
		resource coordination	Planned
		transportation system status	Planned





## Figure D116 – County Equipment Repair Garage Interfaces

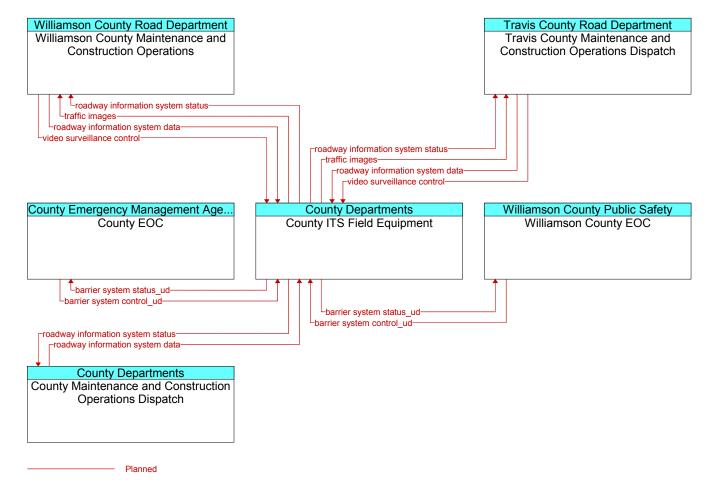


- Planned





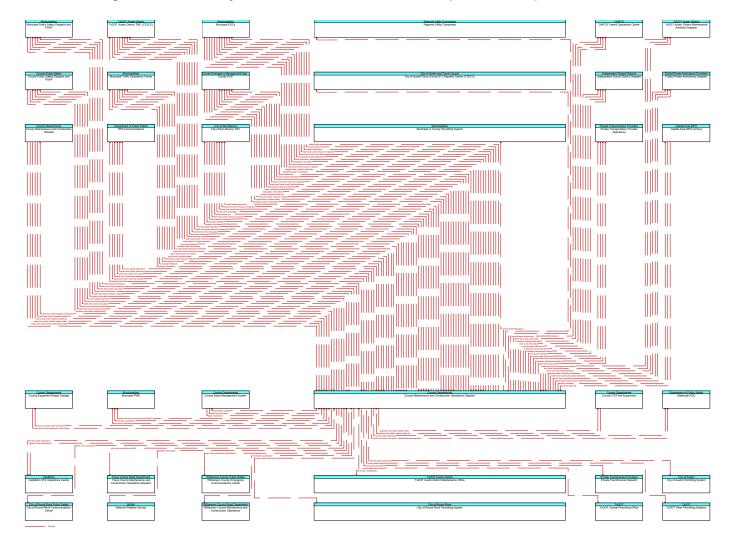




01/31/07







## Figure D118 – County Maintenance and Construction Operations Dispatch Interfaces





Source Element	Destination Element	Flow	Status
County Maintenance and Construction Operations Dispatch	Capital Area MPO Archive	maint and constr archive data	Planned
	CapMetro STS Operations Center	current asset restrictions	Planned
		work zone information	Planned
	CARTS Transit Operations Center	current asset restrictions	Planned
		maint and constr work plans	Planned
		roadway maintenance status	Planned
		work zone information	Planned
	City of Austin Permitting System	current asset restrictions	Planned
	City of Austin/Travis County 911 Dispatch Center (CTECC)	work zone information	Planned
	City of Round Rock Communications Center	work zone information	Planned
	City of Round Rock Permitting System	current asset restrictions	Planned
	City of San Marcos TOC	current asset restrictions	Planned
		incident information	Planned
		maint and constr resource response	Planned
		maint and constr work plans	Planned
		work zone information	Planned
	County Asset Management System	asset status update	Planned
	County EOC	alert status	Planned
		current asset restrictions	Planned
		emergency plan coordination	Planned
		incident information	Planned
		maint and constr resource response	Planned
		maint and constr work plans	Planned
		road network status assessment	Planned
	County Equipment Repair Garage	maint and constr fleet information	Planned
	County ITS Field Equipment	roadway information system data	Planned





Source Element	Destination Element	Flow	Status
County Maintenance and Construction Operations Dispatch (continued)	County Maintenance and Construction Vehicles	maint and constr dispatch information	Planned
	County Public Safety Dispatch and PSAP	current asset restrictions	Planned
		incident information	Planned
		maint and constr resource response	Planned
		maint and constr work plans	Planned
		work zone information	Planned
	DPS Communications	current asset restrictions	Planned
		incident information	Planned
		maint and constr resource response	Planned
		maint and constr work plans	Planned
		work zone information	Planned
	Independent School District Dispatch	current asset restrictions	Planned
		maint and constr work plans	Planned
		roadway maintenance status	Planned
		work zone information	Planned
	Municipal EOCs	alert status	Planned
		current asset restrictions	Planned
		emergency plan coordination	Planned
		incident information	Planned
		maint and constr resource response	Planned
		maint and constr work plans	Planned
		road network status assessment	Planned
	Municipal or County Permitting System	current asset restrictions	Planned
	Municipal Public Safety Dispatch and PSAP	current asset restrictions	Planned
		incident information	Planned
		maint and constr resource response	Planned
		maint and constr work plans	Planned
		work zone information	Planned





Source Element	Destination Element	Flow	Status
County Maintenance and Construction Operations Dispatch (continued)	Municipal PWD	maint and constr resource coordination	Planned
		work plan coordination	Planned
		work zone information	Planned
	Municipal Traffic Operations Center	current asset restrictions	Planned
		incident information	Planned
		maint and constr resource response	Planned
		maint and constr work plans	Planned
		work zone information	Planned
	Private Tow/Wrecker Dispatch	work zone information	Planned
	Private Transportation Provider Operations	current asset restrictions	Planned
		maint and constr work plans	Planned
		roadway maintenance status	Planned
		work zone information	Planned
	Public/Private Ambulance Dispatch	current asset restrictions	Planned
		maint and constr work plans	Planned
		work zone information	Planned
	Regional Utility Companies	work plan coordination	Planned
	Statewide EOC	current asset restrictions	Planned
		maint and constr work plans	Planned
	Travis County Maintenance and Construction Operations Dispatch	work plan coordination	Planned
	TxDOT Austin District Maintenance Office	work plan coordination	Planned
	TxDOT Austin District Maintenance Sections	maint and constr resource coordination	Planned
	Dispatch	work plan coordination	Planned
		work zone information	Planned
	TxDOT Austin District TMC (CTECC)	current asset restrictions	Planned
		incident information	Planned
		maint and constr resource response	Planned



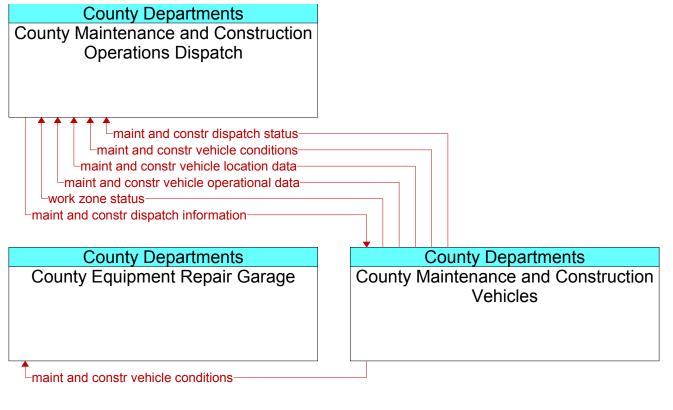


Source Element	Destination Element	Flow	Status
County Maintenance and Construction Operations	TxDOT Austin District TMC (CTECC)	maint and constr work plans	Planned
Dispatch (continued)		work zone information	Planned
	TxDOT Central Permitting Office	current asset restrictions	Planned
	TxDOT Other Permitting Systems	current asset restrictions	Planned
	Williamson County Emergency Communications Center	work zone information	Planned
	Williamson County Maintenance and Construction Operations	work plan coordination	Planned





#### Figure D119 – County Maintenance and Construction Vehicles Interfaces

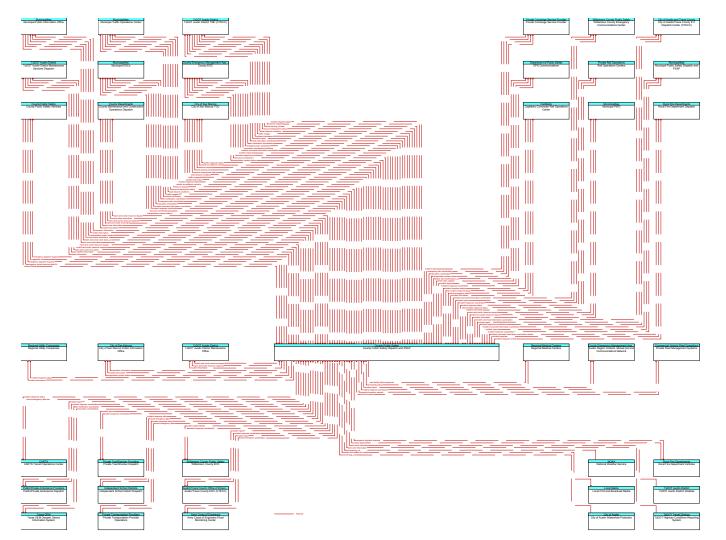


Planned





# Figure D120 – County Public Safety Dispatch and PSAP Interfaces







Source Element	Destination Element	Flow	Status
County Public Safety Dispatch and PSAP	Army Corps of Engineers Flood Monitoring Center	incident report	Planned
		threat information coordination	Planned
	Austin Region Incident, Mutual Aid and	incident report	Planned
	Communications Network	incident response coordination	Planned
	Austin/Travis County EOC (CTECC)	incident report	Planned
		incident response coordination	Planned
	CapMetro Commuter Rail Operations Center	incident information	Planned
		incident response status	Planned
	CARTS Transit Operations Center	incident response status	Planned
	City of Austin/Travis County 911 Dispatch Center	incident command information coordination	Planned
	(CTECC)	incident report	Planned
		incident response coordination	Planned
	City of San Marcos Public Information Office	evacuation information	Planned
		incident information	Planned
		transportation system status	Planned
	City of San Marcos TOC	incident information	Planned
		incident response status	Planned
		remote surveillance control	Planned
		resource request	Planned
	County EOC	alert notification coordination	Planned
		emergency plan coordination	Planned
		evacuation coordination	Planned
		incident command information coordination	Planned
		incident report	Planned
		incident response coordination	Planned
		resource coordination	Planned
		transportation system status	Planned





Source Element	Destination Element	Flow	Status
County Public Safety Dispatch and PSAP (continued)	County Maintenance and Construction Operations	incident information	Planned
	Dispatch	maint and constr resource request	Planned
	County Public Safety Vehicles	emergency dispatch requests	Planned
		suggested route	Planned
	DPS Communications	amber alert confirmation_ud	Planned
		amber alert_ud	Planned
		incident report	Planned
		incident response coordination	Planned
	Independent School District Dispatch	incident response status	Planned
	Local Print and Broadcast Media	incident information for media	Planned
	Municipal EOCs	alert notification coordination	Planned
		emergency plan coordination	Planned
		evacuation coordination	Planned
		incident command information coordination	Planned
		incident response coordination	Planned
		resource coordination	Planned
		transportation system status	Planned
	Municipal Public Information Office	evacuation information	Planned
		incident information	Planned
		transportation system status	Planned
	Municipal Public Safety Dispatch and PSAP	incident command information coordination	Planned
		incident report	Planned
		incident response coordination	Planned
	Municipal PWD	incident information	Planned
		maint and constr resource request	Planned
	Municipal Traffic Operations Center	incident information	Planned
		incident response status	Planned
		remote surveillance control	Planned





Source Element	Destination Element	Flow	Status
County Public Safety Dispatch and PSAP (continued)	Municipal Traffic Operations Center (continued)	resource request	Planned
	Private Concierge Service Provider	emergency plan coordination	Planned
		evacuation coordination	Planned
		transportation system status	Planned
	Private Fleet Management Systems	hazmat information request	Planned
	Private Tow/Wrecker Dispatch	incident report	Planned
		incident response coordination	Planned
	Private Transportation Provider Operations	incident response status	Planned
	Public/Private Ambulance Dispatch	incident report	Planned
		incident response coordination	Planned
	Rail Operations Centers	incident information	Planned
		incident response status	Planned
	Regional Medical Centers	care facility status request	Planned
	Regional Utility Companies	incident information	Planned
		incident response status	Planned
	Rural Fire Department Dispatch	incident command information coordination	Planned
		incident report	Planned
		incident response coordination	Planned
	Rural Fire Department Vehicles	emergency dispatch requests	Planned
	Texas DEM Disaster District Information System	alert notification coordination	Planned
		evacuation coordination	Planned
	TxDOT Austin District Maintenance Office	incident information	Planned
		maint and constr resource request	Planned
	TxDOT Austin District Maintenance Sections	incident information	Planned
	Dispatch	maint and constr resource request	Planned
	TxDOT Austin District TMC (CTECC)	incident information	Planned
		incident report	Planned
		incident response status	Planned



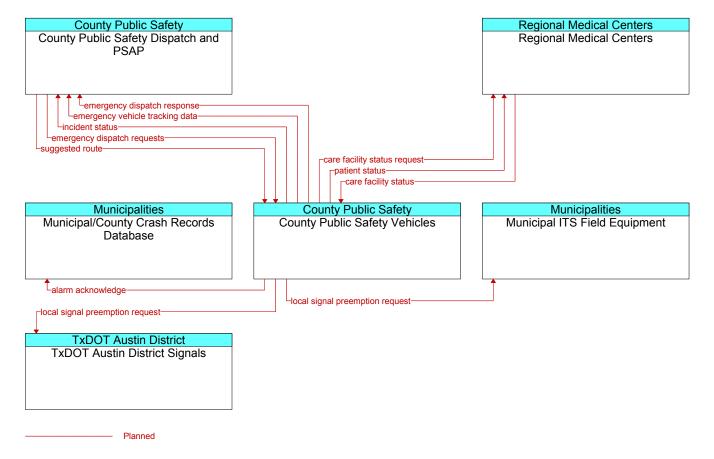


Source Element	Destination Element	Flow	Status
County Public Safety Dispatch and PSAP (continued)	TxDOT Austin District TMC (CTECC) (continued)	resource request	Planned
		threat information coordination	Planned
	Williamson County Emergency Communications Center	incident command information coordination	Planned
		incident report	Planned
		incident response coordination	Planned
	Williamson County EOC	incident report	Planned
		incident response coordination	Planned





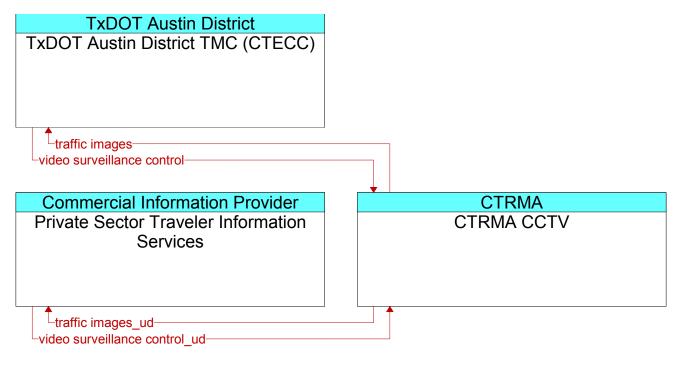








## Figure D122 – CTRMA CCTV Interfaces

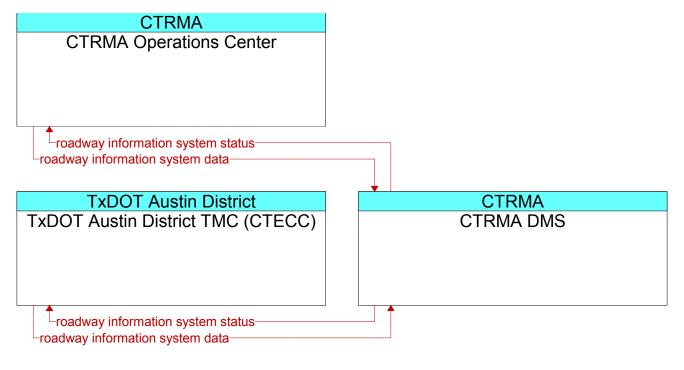


----- Planned





#### Figure D123 – CTRMA DMS Interfaces

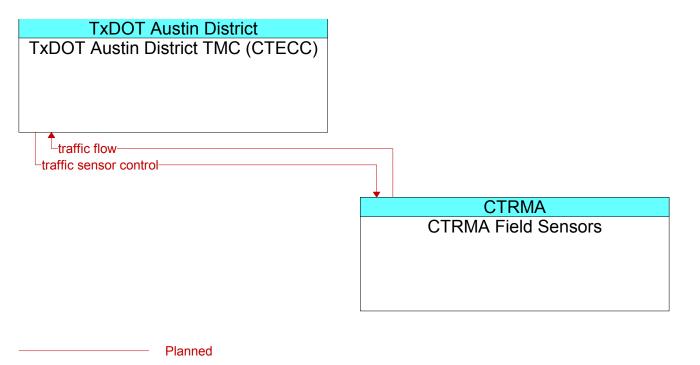


– Planned





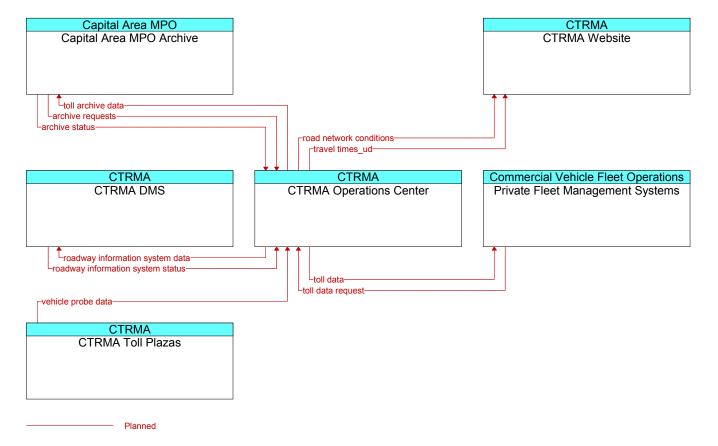
#### Figure D124 – CTRMA Field Sensors Interfaces







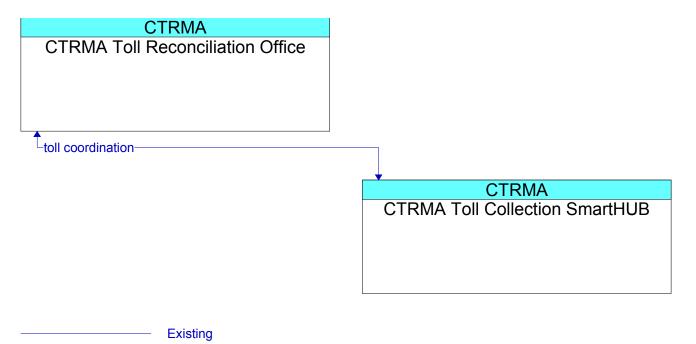








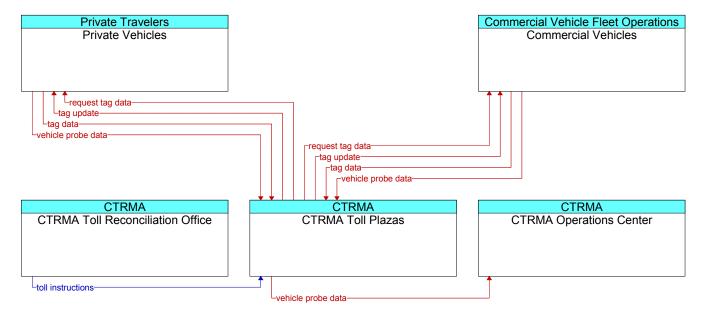
# Figure D126 – CTRMA Toll Collection SmartHUB Interfaces



D-199







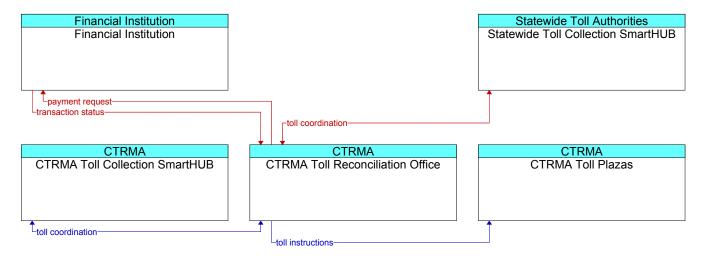
#### Figure D127 – CTRMA Toll Plazas Interfaces

 Existing
 Planned







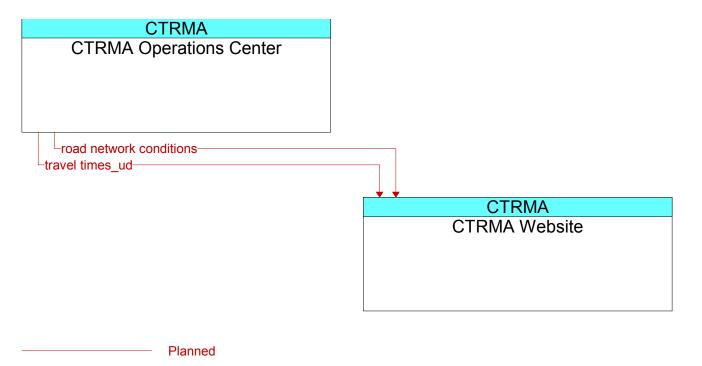


 - Existing
 - Planned





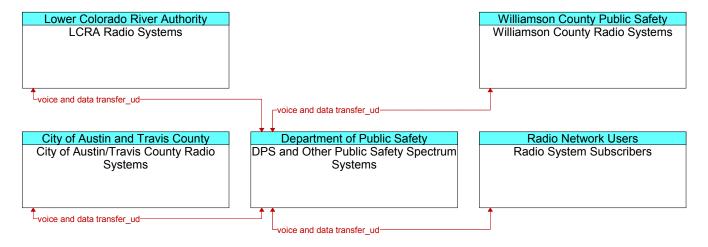
## Figure D129 – CTRMA Website Interfaces









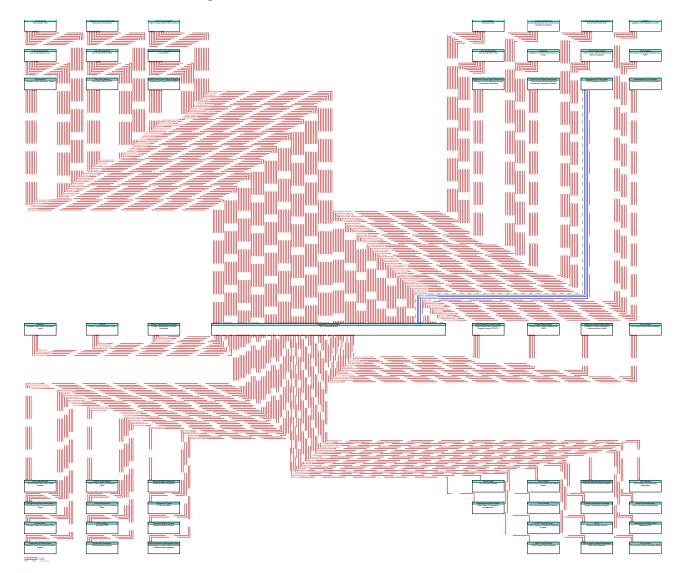


----- Planned





# Figure D131 – DPS Communications Interfaces



Austin Region Regional ITS Architecture Appendix D





Source Element	Destination Element	Flow	Status
DPS Communications	ABIA Police Dispatch	incident report	Planned
		incident response coordination	Planned
	Austin Region Incident, Mutual Aid and	incident report	Planned
	Communications Network	incident response coordination	Planned
	Austin/Travis County EOC (CTECC)	alert notification coordination	Planned
		emergency plan coordination	Planned
		evacuation coordination	Planned
		incident command information coordination	Planned
		incident report	Planned
		incident response coordination	Plannec
		resource coordination	Planned
		transportation system status	Planned
	CapMetro Commuter Rail Operations Center	amber alert_ud	Planned
		incident information	Planned
		incident response status	Planned
	CapMetro Fixed Route Operations Center	amber alert_ud	Planned
		incident response status	Planned
	CapMetro STS Operations Center	amber alert_ud	Planned
		incident response status	Planned
	CARTS Transit Operations Center	amber alert_ud	Planned
		incident response status	Planned
	City of Austin Convention and Visitors Bureau	event plan approval_ud	Planned
	City of Austin Permit Issuing Department	event plan approval_ud	Planned
	City of Austin Public Works Dispatch	incident information	Planned
		incident response status	Planned
		maint and constr resource request	Planned





Source Element	Destination Element	Flow	Status
DPS Communications (continued)	City of Austin TMC	incident information	Planned
		incident response status	Planned
		remote surveillance control	Planned
		resource request	Planned
		special event traffic plan_ud	Planned
	City of Austin/Travis County 911 Dispatch Center	amber alert confirmation_ud	Planned
	(CTECC)	amber alert_ud	Planned
		incident report	Planned
		incident response coordination	Planned
	City of Cedar Park TOC	incident information	Planned
		incident response status	Planned
		remote surveillance control	Planned
		resource request	Planned Planned Planned
	City of Georgetown TOC incident information	incident information	Planned
		incident response status	Planned
		remote surveillance control	Planned
		resource request	Planned
	City of Round Rock Communications Center	amber alert confirmation_ud	Planned
		amber alert_ud	Planned
		incident report	Planned
		incident response coordination	Planned
	City of Round Rock EOC	emergency plan coordination	Planned
		evacuation coordination	Planned
		incident command information coordination	Planned
		incident response coordination	Planned
		resource coordination	Planned
		transportation system status	Planned





Source Element	Destination Element	Flow	Status
DPS Communications (continued)	City of Round Rock Public Works Dispatch	incident information	Planned
		incident response status	Planned
		maint and constr resource request	Planned
	City of Round Rock TMC	incident information	Planned
		incident response status	Planned
		remote surveillance control	Planned
		resource request	Planned
	City of San Marcos TOC	incident information	Planned
		incident response status	Planned
		remote surveillance control	Planned
		resource request	Planned
	County EOC	alert notification coordination	Planned Planned Planned Planned Planned Planned On Planned Planned Planned Planned
		emergency plan coordination	Planned
		evacuation coordination	Planned
		incident command information coordination	Planned
		incident report	Planned
		incident response coordination	Planned
		resource coordination	Planned
		transportation system status	Planned
	County Maintenance and Construction Operations	incident information	Planned
	Dispatch	maint and constr resource request	Planned
	County Public Safety Dispatch and PSAP	amber alert confirmation_ud	Planned
		amber alert_ud	Planned
		incident report	Planned
		incident response coordination	Planned
	DPS Emergency Vehicles	emergency dispatch requests	Existing/ Planned
		suggested route	Existing





Source Element	Destination Element	Flow	Status
DPS Communications (continued)	Independent School District Dispatch	amber alert_ud	Planned
		incident response status	Planned
	Municipal EOCs	alert notification coordination	Planned
		emergency plan coordination	Planned
		evacuation coordination	Planned
		incident command information coordination	Planned
		incident response coordination	Planned
		resource coordination	Planned
		transportation system status	Planned
	Municipal Public Safety Dispatch and PSAP	amber alert confirmation_ud	Planned
		amber alert_ud	Planned
		incident report	Planned
		incident response coordination	Planned
	Municipal PWD	incident information	Planned
		maint and constr resource request	Planned
	Municipal Traffic Operations Center	incident information	Planned
		incident response status	Planned
		remote surveillance control	Planned
		resource request	Planned
	National Weather Service	amber alert_ud	Planned
	Private Tow/Wrecker Dispatch	incident report	Planned
		incident response coordination	Planned
	Private Transportation Provider Operations	amber alert_ud	Planned
		incident response status	Planned
	Public/Private Ambulance Dispatch	incident report	Planned
		incident response coordination	Planned
	Rail Operations Centers	incident information	Planned
		incident response status	Planned





Source Element	Destination Element	Flow	Status
DPS Communications (continued)	Regional Medical Centers	care facility status request	Planned
	Regional Utility Companies	incident information	Planned
		incident response status	Planned
	Rural Fire Department Dispatch	incident report	Planned
		incident response coordination	Planned
	Statewide Crash Records Information System	emergency archive data	Planned
	Statewide EOC	emergency plan coordination	Planned
		evacuation coordination	Planned
	Travis County Maintenance and Construction	incident information	Planned
	Operations Dispatch	maint and constr resource request	Planned
	TxDOT Austin District Maintenance Office	incident information	Planned
		maint and constr resource request	Planned
	TxDOT Austin District Maintenance Sections	incident information	Planned
	Dispatch	maint and constr resource request	Planned
	TxDOT Austin District TMC (CTECC)	incident information	Planned
		incident report	Planned
		incident response status	Planned
		resource request	Planned
		threat information coordination	Planned
	UT Events Office	event plan approval_ud	Planned
	Williamson County Emergency Communications	amber alert confirmation_ud	Planned
	Center	amber alert_ud	Planned
		incident report	Planned
		incident response coordination	Planned
	Williamson County EOC	alert notification coordination	Planned
		emergency plan coordination	Planned
		evacuation coordination	Planned
		incident command information coordination	Planned





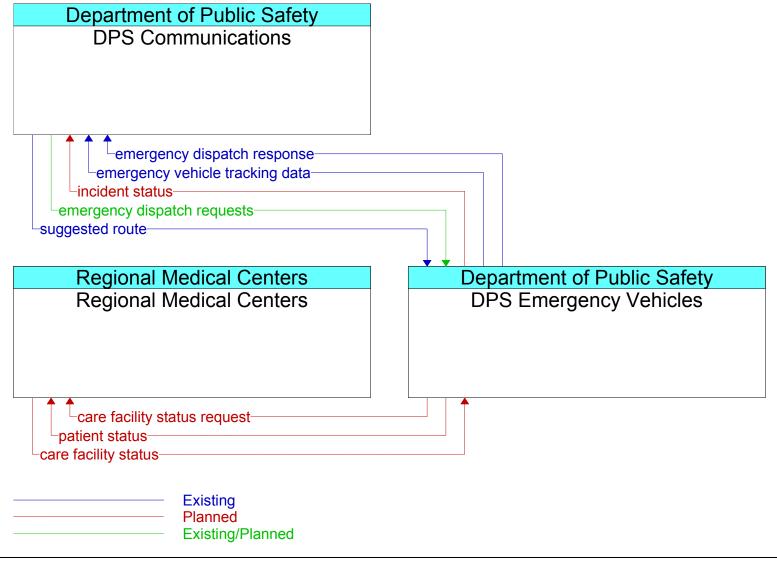
Source Element	Destination Element	Flow	Status
DPS Communications (continued)	Williamson County EOC (continued)	incident report	Planned
		incident response coordination	Planned
		resource coordination	Planned
		transportation system status	Planned
	Williamson County Maintenance and Construction	incident information	Planned
	Operations	maint and constr resource request	Planned



01/31/07

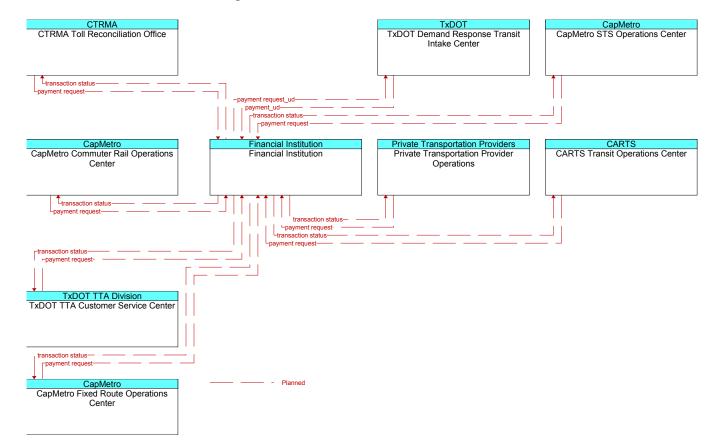


#### Figure D132 – DPS Emergency Vehicles Interfaces







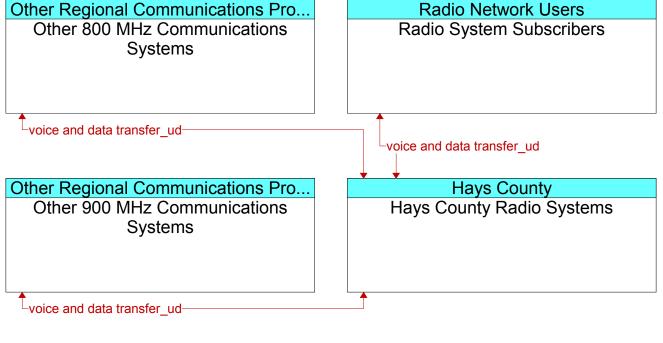


#### Figure D133 – Financial Institution Interfaces





#### Figure D134 – Hays County Radio Systems Interfaces

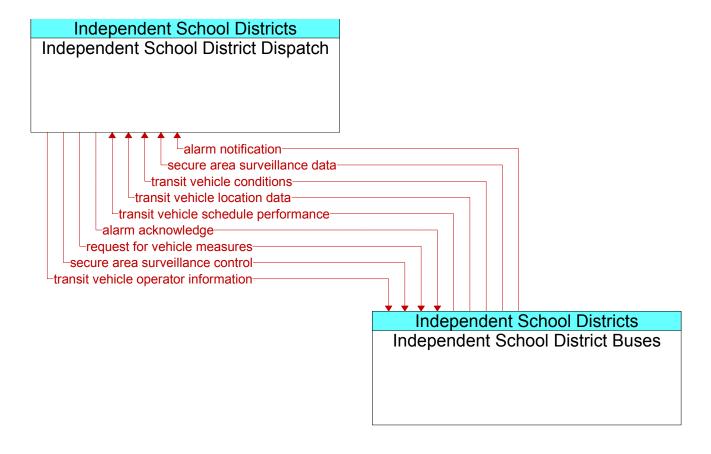


---- Planned





#### Figure D135 – Independent School District Buses Interfaces

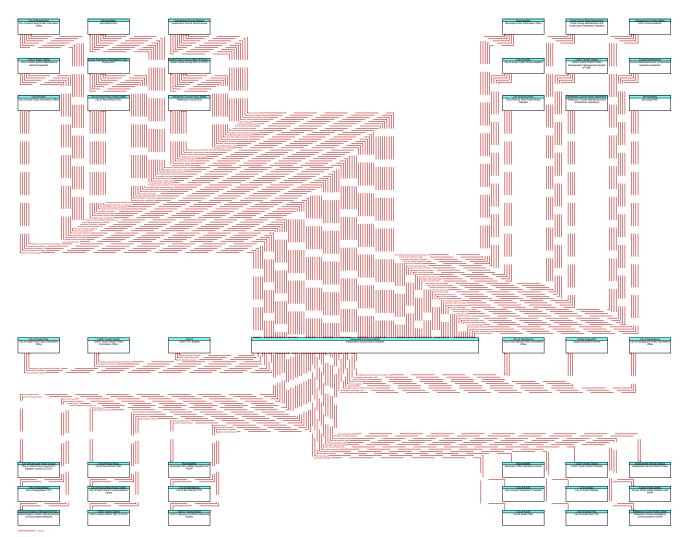


Planned





# Figure D136 – Independent School District Dispatch Interfaces







Source Element	Destination Element	Flow	Status
Independent School District Dispatch	Austin Region Incident, Mutual Aid and	incident report_ud	Planned
	Communications Network	incident response coordination_ud	Planned
	Austin/Travis County EOC (CTECC)	emergency plan coordination	Planned
		emergency transit schedule information	Planned
		emergency transit service response	Planned
		transit system status assessment	Planned
	Capital Area MPO Archive	transit archive data	Planned
	City of Austin Public Information Office	emergency transit schedule information_ud	Planned
	City of Austin/Travis County 911 Dispatch Center (CTECC)	transit emergency data	Planned
	City of Cedar Park Public Information Office	emergency transit schedule information_ud	Planned
	City of Georgetown Public Information Office	emergency transit schedule information_ud	Planned
	City of Round Rock Communications Center	transit emergency data	Planned
	City of Round Rock EOC	emergency plan coordination	Planned
		emergency transit schedule information	Planned
		emergency transit service response	Planned
		transit system status assessment	Planned
	City of Round Rock Public Information Office	emergency transit schedule information_ud	Planned
		emergency transit schedule information_ud	Planned
	County EOC	emergency plan coordination	Planned
		emergency transit schedule information	Planned
		emergency transit service response	Planned
		transit system status assessment	Planned
	County Public Safety Dispatch and PSAP	transit emergency data	Planned
	DPS Communications	amber alert confirmation_ud	Planned
		transit emergency data	Planned



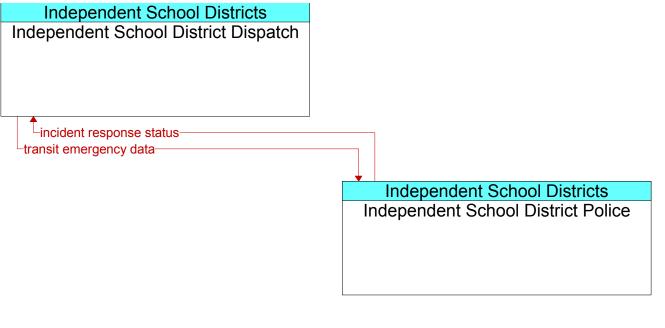


Source Element	Destination Element	Flow	Status
Independent School District Dispatch (continued)	Independent School District Buses	alarm acknowledge	Planned
		request for vehicle measures	Planned
		secure area surveillance control	Planned
		transit vehicle operator information	Planned
	Independent School District Police	transit emergency data	Planned
	Municipal EOCs	emergency plan coordination	Planned
		emergency transit schedule information	Planned
		emergency transit service response	Planned
		transit system status assessment	Planned
	Municipal Public Information Office	emergency transit schedule information_ud	Planned
	Municipal Public Safety Dispatch and PSAP	transit emergency data	Planned
	TxDOT 511 System	transit and fare schedules	Planned
		transit incident information	Planned
	TxDOT Austin District Public Information Office	emergency transit schedule information_ud	Planned
	TxDOT Austin District Public Transportation Management System (PTMS)	transit archive data	Planned
	Williamson County Emergency Communications Center	transit emergency data	Planned
	Williamson County EOC	emergency plan coordination	Planned
		emergency transit schedule information	Planned
		emergency transit service response	Planned
		transit system status assessment	Planned





# Figure D137 – Independent School District Police Interfaces

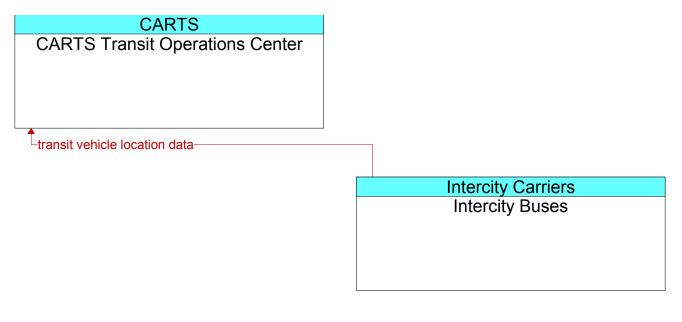


— Planned





# Figure D138 – Intercity Buses Interfaces

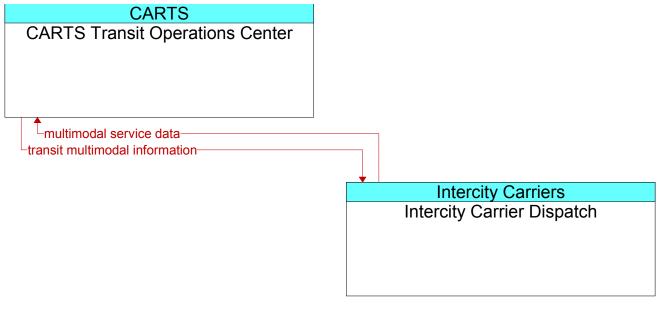


— Planned





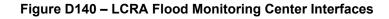
## Figure D139 – Intercity Carrier Dispatch Interfaces

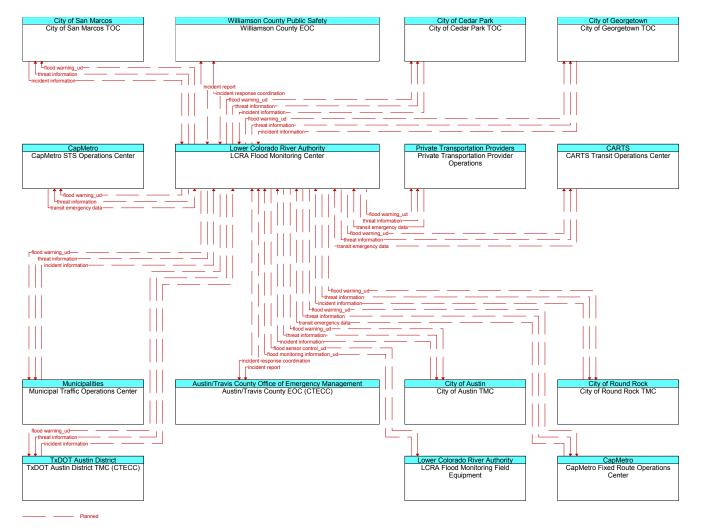


---- Planned





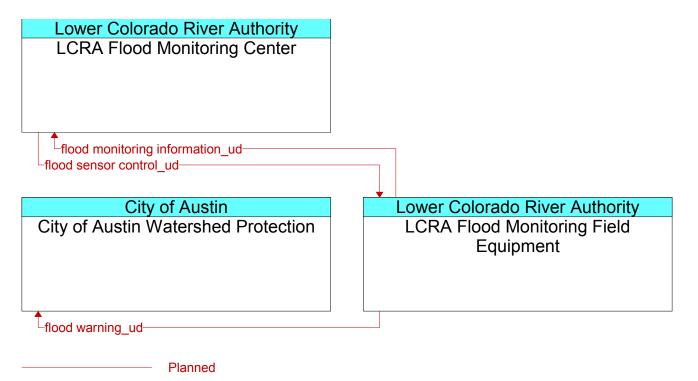








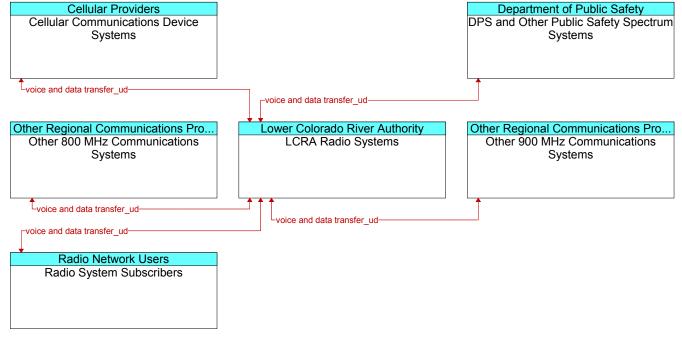
## Figure D141 – LCRA Flood Monitoring Field Equipment Interfaces







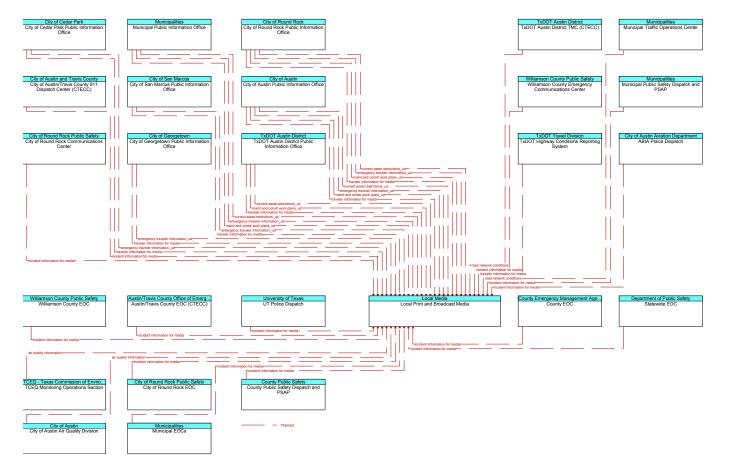
#### Figure D142 – LCRA Radio Systems Interfaces



------ Planned





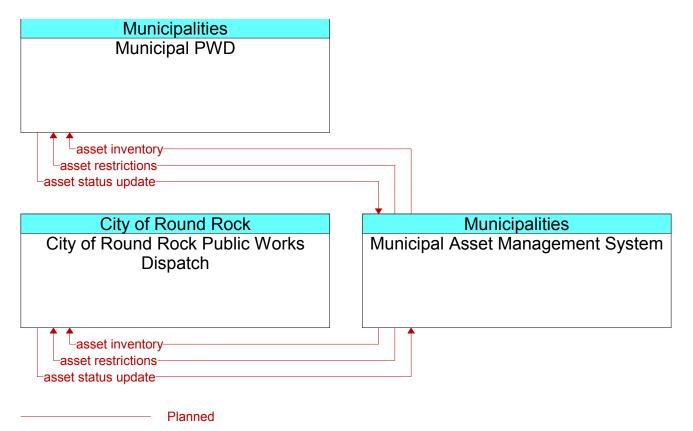


#### Figure D143 – Local Print and Broadcast Media Interfaces





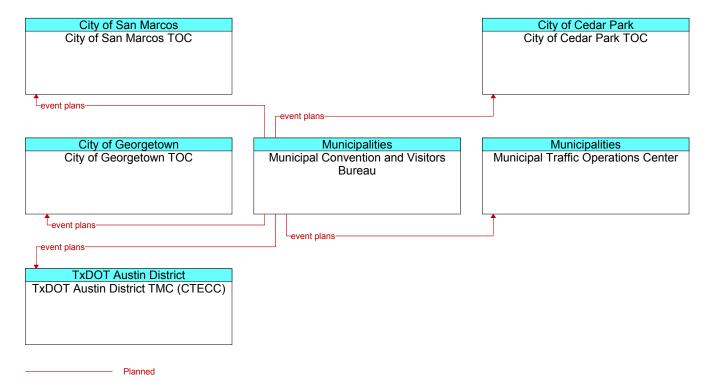
#### Figure D144 – Municipal Asset Management System Interfaces







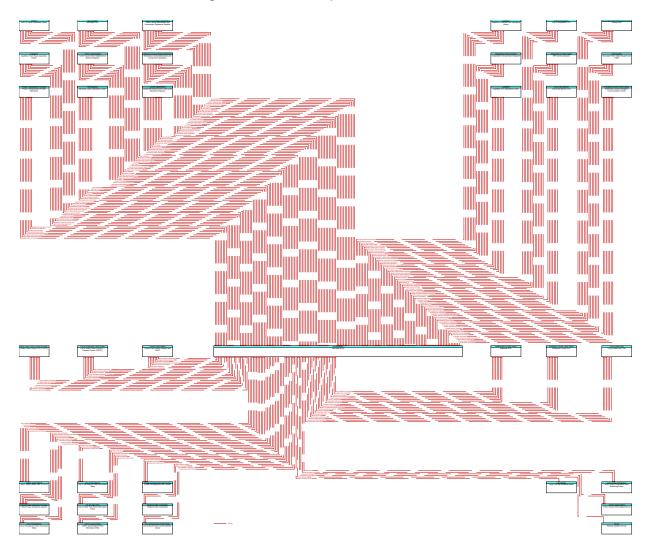








# Figure D146 – Municipal EOCs Interfaces







Source Element	Destination Element	Flow	Status
Municipal EOCs	Army Corps of Engineers Flood Monitoring Center	incident report	Planned
		threat information coordination	Planned
	Austin/Travis County EOC (CTECC)	alert notification coordination	Planned
		emergency plan coordination	Planned
		evacuation coordination	Planned
		incident command information coordination	Planned
		incident response coordination	Planned
		resource coordination	Planned
		transportation system status	Planned
	CapMetro Commuter Rail Operations Center	emergency plan coordination	Planned
		emergency transit service request	Planned
		evacuation information	Planned
		incident response status	Planned
		transportation system status	Planned
	CapMetro Fixed Route Operations Center	emergency plan coordination	Planned
		emergency transit service request	Planned
		evacuation information	Planned
		incident response status	Planned
		transportation system status	Planned
	CapMetro STS Operations Center	emergency plan coordination	Planned
		emergency transit service request	Planned
		evacuation information	Planned
		incident response status	Planned
		transportation system status	Planned
	CARTS Transit Operations Center	emergency plan coordination	Planned
		emergency transit service request	Planned
		evacuation information	Planned





Source Element	Destination Element	Flow	Status
Municipal EOCs (continued)	CARTS Transit Operations Center (continued)	incident response status	Planned
		transportation system status	Planned
	City of Austin/Travis County 911 Dispatch Center	alert notification coordination	Planned
	(CTECC)	emergency plan coordination	Planned
		evacuation coordination	Planned
		incident command information coordination	Planned
		incident response coordination	Planned
		resource coordination	Planned
		transportation system status	Plannec
	City of Cedar Park Public Information Office	evacuation information	Planned
		incident information	Planned
		transportation system status	Planned
	City of Cedar Park TOC	emergency plan coordination	Planned
		evacuation information	Planned
		resource request	Planned
		transportation system status	Planned
	City of Georgetown Public Information Office	evacuation information	Planned
		incident information	Planned
		transportation system status	Planned
	City of Georgetown TOC	emergency plan coordination	Planned
		evacuation information	Planned
		resource request	Planned
		transportation system status	Planned
	City of Round Rock Communications Center	alert notification coordination	Planned
		transportation system status	Planned
	City of San Marcos Public Information Office	evacuation information	Planned
		incident information	Planne
		transportation system status	Planned





Source Element	Destination Element	Flow	Status
Municipal EOCs (continued)	City of San Marcos TOC	emergency plan coordination	Planned
		evacuation information	Planned
		resource request	Planned
		transportation system status	Planned
	County EOC	alert notification coordination	Planned
		emergency plan coordination	Planned
		evacuation coordination	Planned
		incident command information coordination	Planned
		incident response coordination	Planned
		resource coordination	Planned
		transportation system status	Planned
	County Maintenance and Construction Operations Dispatch	alert notification	Planned
		emergency plan coordination	Planned
		evacuation information	Planned
		incident response status	Planned
		maint and constr resource request	Planned
		transportation system status	Planned
	County Public Safety Dispatch and PSAP	alert notification coordination	Planned
		emergency plan coordination	Planned
		evacuation coordination	Planned
		incident command information coordination	Planned
		incident response coordination	Planned
		resource coordination	Planned
		transportation system status	Planned
	DPS Communications	alert notification coordination	Planned
		emergency plan coordination	Planned
		evacuation coordination	Planned
		incident command information coordination	Planned

01/31/07





Source Element	Destination Element	Flow	Status
Municipal EOCs (continued)	DPS Communications (continued)	incident response coordination	Planned
		resource coordination	Planned
		transportation system status	Planned
	Independent School District Dispatch	emergency plan coordination	Planned
		emergency transit service request	Planned
		evacuation information	Planned
		incident response status	Planned
		transportation system status	Planned
	Local Print and Broadcast Media	incident information for media	Planned
	Municipal Public Safety Dispatch and PSAP	alert notification coordination	Planned
		emergency plan coordination	Planned
		evacuation coordination	Planned
		incident command information coordination	Planned
		incident response coordination	Planned
		resource coordination	Planned
		transportation system status	Planned
	Municipal PWD	alert notification	Planned
		emergency plan coordination	Planned
		evacuation information	Planned
		incident response status	Planned
		maint and constr resource request	Planned
		transportation system status	Planned
	Municipal Traffic Operations Center	alert notification	Planned
		emergency plan coordination	Planned
		evacuation information	Planned
		resource request	Planned
		transportation system status	Planned





Source Element	Destination Element	Flow	Status
Municipal EOCs (continued)	Private Concierge Service Provider	emergency plan coordination	Planned
		evacuation coordination	Planned
		transportation system status	Planned
	Private Transportation Provider Operations	emergency plan coordination	Planned
		emergency transit service request	Planned
		evacuation information	Planned
		incident response status	Planned
		transportation system status	Planned
	Public/Private Ambulance Dispatch	emergency plan coordination	Planned
		incident command information coordination	Planned
		incident response coordination	Planned
		resource coordination	Planned
		transportation system status	Planned
	Regional Utility Companies	incident information	Planned
		incident response status	Planned
	Statewide EOC	alert notification coordination	Planned
		emergency plan coordination	Planned
		evacuation coordination	Planned
		incident command information coordination	Planned
		incident response coordination	Planned
		resource coordination	Planned
		transportation system status	Planned
	Travis County Maintenance and Construction	alert notification	Planned
	Operations Dispatch	emergency plan coordination	Planned
		evacuation information	Planned
		incident response status	Planned
		maint and constr resource request	Planned
		transportation system status	Planned





Source Element	Destination Element	Flow	Status
Municipal EOCs (continued)	TxDOT Austin District Maintenance Sections	alert notification	Planned
	Dispatch	emergency plan coordination	Planned
		evacuation information	Planned
		incident response status	Planned
		maint and constr resource request	Planned
		transportation system status	Planned
	TxDOT Austin District Public Information Office	evacuation information	Planned
		incident information	Planned
		transportation system status	Planned
	TxDOT Austin District Signal Server	emergency plan coordination	Planned
		evacuation information	Planned
	TxDOT Austin District TMC (CTECC)	alert notification	Planned
		emergency plan coordination	Planned
		evacuation information	Planned
	Williamson County Emergency Communications Center	alert notification coordination	Planned
		emergency plan coordination	Planned
		evacuation coordination	Planned
		incident command information coordination	Planned
		incident response coordination	Planned
		resource coordination	Planned
		transportation system status	Planned
	Williamson County EOC	alert notification coordination	Planned
		emergency plan coordination	Planned
		evacuation coordination	Planned
		incident command information coordination	Planned
		incident response coordination	Planned
		resource coordination	Planned
		transportation system status	Planned



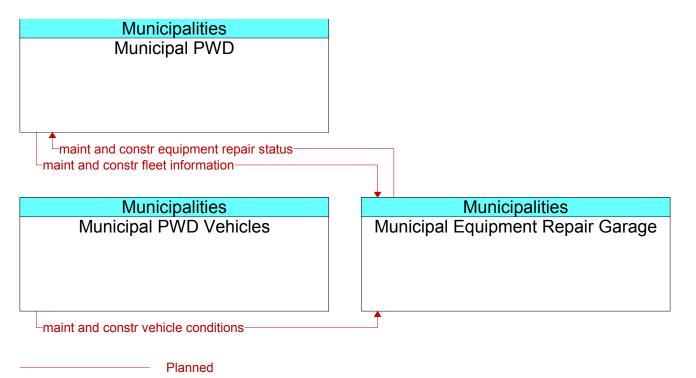


Source Element	Destination Element	Flow	Status
Municipal EOCs (continued)	Williamson County Maintenance and Construction	alert notification	Planned
	Operations	emergency plan coordination	Planned
		evacuation information	Planned
		incident response status	Planned
	maint and constr resource request	Planned	
		transportation system status	Planned





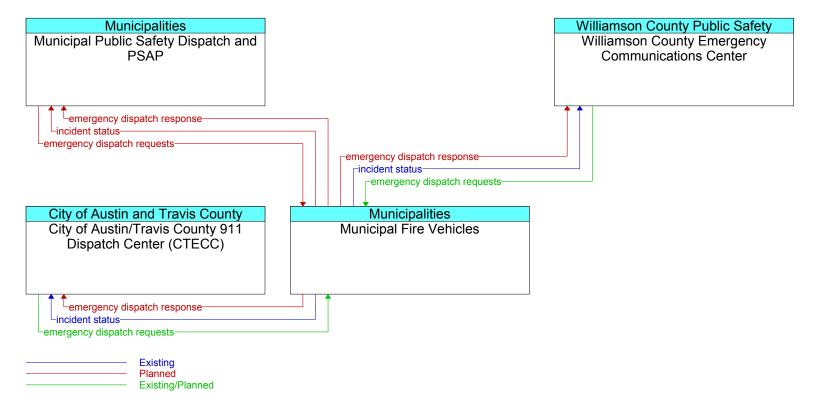
## Figure D147 – Municipal Equipment Repair Garage Interfaces





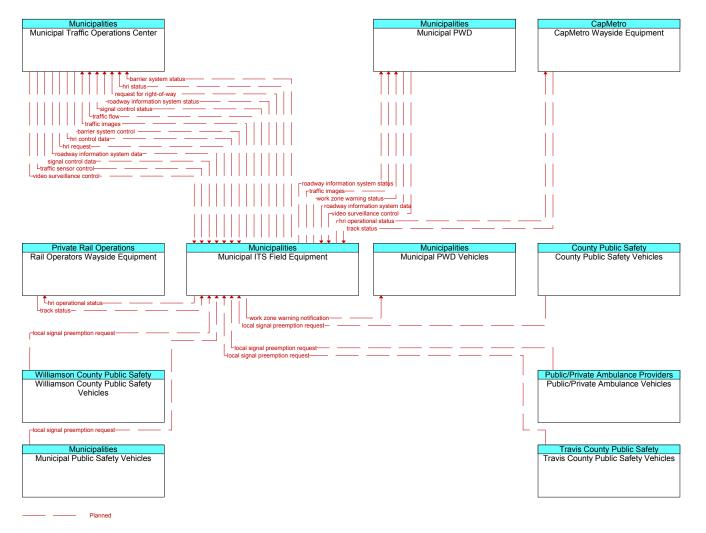


#### Figure D148 – Municipal Fire Vehicles Interfaces





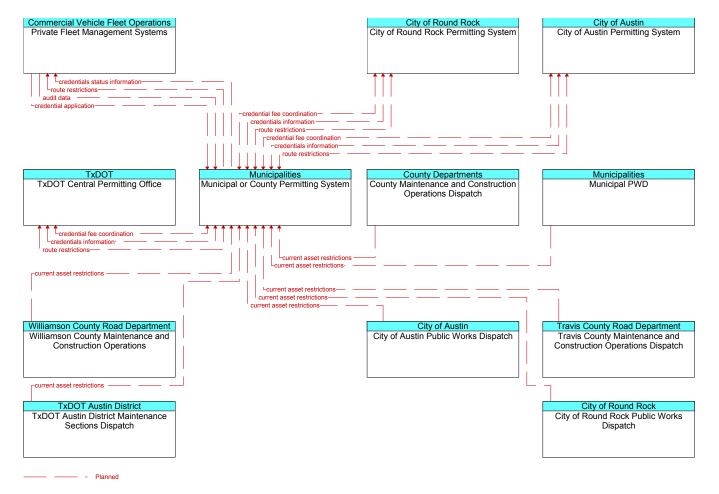




## Figure D149 – Municipal ITS Field Equipment Interfaces





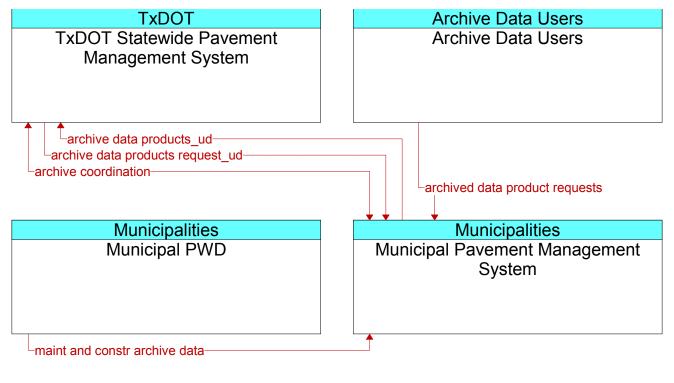


#### Figure D150 – Municipal or County Permitting System Interfaces





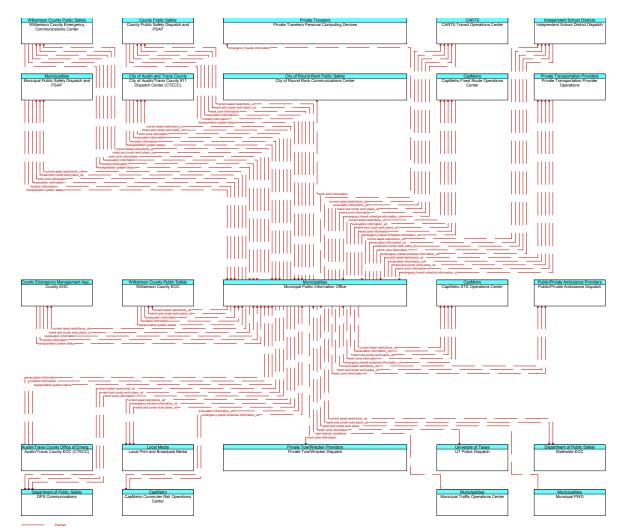
## Figure D151 – Municipal Pavement Management System Interfaces



— Planned







# Figure D152 – Municipal Public Information Office Interfaces





Source Element	Destination Element	Flow	Status
Municipal Public Information Office	CapMetro Commuter Rail Operations Center	evacuation information_ud	Planned
	CapMetro Fixed Route Operations Center	current asset restrictions_ud	Planned
		evacuation information_ud	Planned
		maint and constr work plans_ud	Planned
		work zone information	Planned
	CapMetro STS Operations Center	current asset restrictions_ud	Planned
		evacuation information_ud	Planned
		maint and constr work plans_ud	Planned
		work zone information	Planned
	CARTS Transit Operations Center	current asset restrictions_ud	Planned
		evacuation information_ud	Planned
		maint and constr work plans_ud	Planned
		work zone information	Planned
	City of Austin/Travis County 911 Dispatch Center (CTECC)	current asset restrictions_ud	Planned
		maint and constr work plans_ud	Planned
		work zone information	Planned
	City of Round Rock Communications Center	work zone information	Planned
	County EOC	current asset restrictions_ud	Plannec
		maint and constr work plans_ud	Planned
	County Public Safety Dispatch and PSAP	current asset restrictions_ud	Planned
		maint and constr work plans_ud	Planned
		work zone information	Planned
	DPS Communications	current asset restrictions_ud	Planned
		maint and constr work plans_ud	Planned
		work zone information	Planned
	Independent School District Dispatch	current asset restrictions_ud	Planned
		evacuation information_ud	Planned



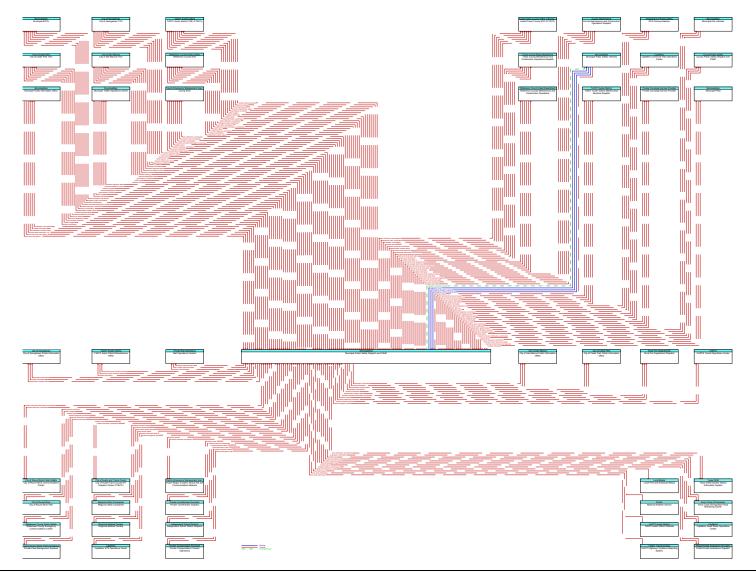


Source Element	Destination Element	Flow	Status
Municipal Public Information Office (continued)	Independent School District Dispatch (continued)	maint and constr work plans_ud	Planned
		work zone information	Planned
	Local Print and Broadcast Media	current asset restrictions_ud	Planned
		emergency traveler information_ud	Planned
		maint and constr work plans_ud	Planned
	Municipal Public Safety Dispatch and PSAP	current asset restrictions_ud	Planned
		maint and constr work plans_ud	Planned
		work zone information	Planned
	Private Tow/Wrecker Dispatch	work zone information	Planned
	Private Transportation Provider Operations	current asset restrictions_ud	Planned
		evacuation information_ud	Planned
		maint and constr work plans_ud	Planned
		work zone information	Planned
	Private Travelers Personal Computing Devices	emergency traveler information	Planned
	Public/Private Ambulance Dispatch	current asset restrictions_ud	Planned
		maint and constr work plans_ud	Planned
		work zone information	Planned
	Statewide EOC	current asset restrictions_ud	Planned
		maint and constr work plans_ud	Planned
	UT Police Dispatch	work zone information	Planned
	Williamson County Emergency Communications	current asset restrictions_ud	Planned
	Center	maint and constr work plans_ud	Planned
		work zone information	Planned
	Williamson County EOC	current asset restrictions_ud	Planned
		maint and constr work plans_ud	Planned





# Figure D153 – Municipal Public Safety Dispatch and PSAP Interfaces



01/31/07





Source Element	Destination Element	Flow	Status
Municipal Public Safety Dispatch and PSAP	Army Corps of Engineers Flood Monitoring Center	incident report	Planned
		threat information coordination	Planned
	Austin Region Incident, Mutual Aid and Communications Network	incident report	Planned
		incident response coordination	Planned
	Austin/Travis County EOC (CTECC)	alert notification coordination	Planned
		emergency plan coordination	Planned
		evacuation coordination	Planned
		incident report	Planned
		incident response coordination	Planned
		transportation system status	Planned
	CapMetro Commuter Rail Operations Center	incident information	Planned
		incident response status	Planned
	CapMetro Fixed Route Operations Center	incident response status	Planned
	CapMetro STS Operations Center	incident response status	Planned
	CARTS Transit Operations Center	incident response status	Planned
	City of Austin/Travis County 911 Dispatch Center (CTECC)	incident report	Planned
		incident response coordination	Planned
	City of Cedar Park Public Information Office	evacuation information	Planned
		incident information	Planned
		transportation system status	Planned
	City of Cedar Park TOC	incident information	Planned
		incident response status	Planned
		remote surveillance control	Planned
		resource request	Planned
	City of Georgetown Public Information Office	evacuation information	Planned
		incident information	Planned
		transportation system status	Planned





Source Element	Destination Element	Flow	Status
Municipal Public Safety Dispatch and PSAP (continued)	City of Georgetown TOC	incident information	Planned
		incident response status	Planned
		remote surveillance control	Planned
		resource request	Planned
	City of Round Rock Communications Center	incident command information coordination	Planned
		incident response coordination	Planned
	City of San Marcos Public Information Office	evacuation information	Planned
		incident information	Planned
		transportation system status	Planned
	City of San Marcos TOC	incident information	Planned
		incident response status	Planned
		remote surveillance control	Planned
		resource request	Planned
	County EOC	alert notification coordination	Planned
		emergency plan coordination	Planned
		evacuation coordination	Planned
		incident command information coordination	Planned
		incident report	Planned
		incident response coordination	Planned
		resource coordination	Planned
		transportation system status	Planned
	County Maintenance and Construction Operations Dispatch	incident information	Planned
		maint and constr resource request	Planned
	County Public Safety Dispatch and PSAP	incident command information coordination	Planned
		incident report	Planned
		incident response coordination	Planned





Source Element	Destination Element	Flow	Status
Municipal Public Safety Dispatch and PSAP	DPS Communications	amber alert confirmation_ud	Planned
(continued)		amber alert_ud	Planned
		incident report	Planned
		incident response coordination	Planned
	Independent School District Dispatch	incident response status	Planned
	Local Print and Broadcast Media	incident information for media	Planned
	Municipal EOCs	alert notification coordination	Planned
		emergency plan coordination	Planned
		evacuation coordination	Planned
		incident command information coordination	Planned
		incident response coordination	Planned
		resource coordination	Planned
		transportation system status	Planned
	Municipal Fire Vehicles	emergency dispatch requests	Planned
	Municipal Public Information Office	evacuation information	Planned
		incident information	Planned
		transportation system status	Planned
	Municipal Public Safety Vehicles	emergency dispatch requests	Existing/ Planned
		suggested route	Existing
	Municipal PWD	incident information	Planned
		maint and constr resource request	Planned
	Municipal Traffic Operations Center	incident information	Planned
		incident response status	Planned
		remote surveillance control	Planned
		resource request	Planned
	Private Concierge Service Provider	emergency plan coordination	Planned
		evacuation coordination	Planned





Source Element	Destination Element	Flow	Status
Municipal Public Safety Dispatch and PSAP (continued)	Private Concierge Service Provider (continued)	transportation system status	Planned
	Private Fleet Management Systems	hazmat information request	Planned
	Private Tow/Wrecker Dispatch	incident report	Planned
		incident response coordination	Planned
	Private Transportation Provider Operations	incident response status	Planned
	Public/Private Ambulance Dispatch	incident report	Planned
		incident response coordination	Planned
	Rail Operations Centers	incident information	Planned
		incident response status	Planned
	Regional Medical Centers	care facility status request	Planned
	Regional Utility Companies	incident information	Planned
		incident response status	Planned
	Rural Fire Department Dispatch	incident command information coordination	Planned
		incident report	Planned
		incident response coordination	Planned
	Texas DEM Disaster District Information System	alert notification coordination	Planned
		evacuation coordination	Planned
	Travis County Maintenance and Construction Operations Dispatch	incident information	Planned
		maint and constr resource request	Planned
	TxDOT Austin District Maintenance Office	incident information	Planned
		maint and constr resource request	Planned
	TxDOT Austin District Maintenance Sections	incident information	Planned
	Dispatch	maint and constr resource request	Planned
	TxDOT Austin District TMC (CTECC)	incident information	Planned
		incident report	Planned
		incident response status	Planned
		resource request	Planned
		threat information coordination	Planned



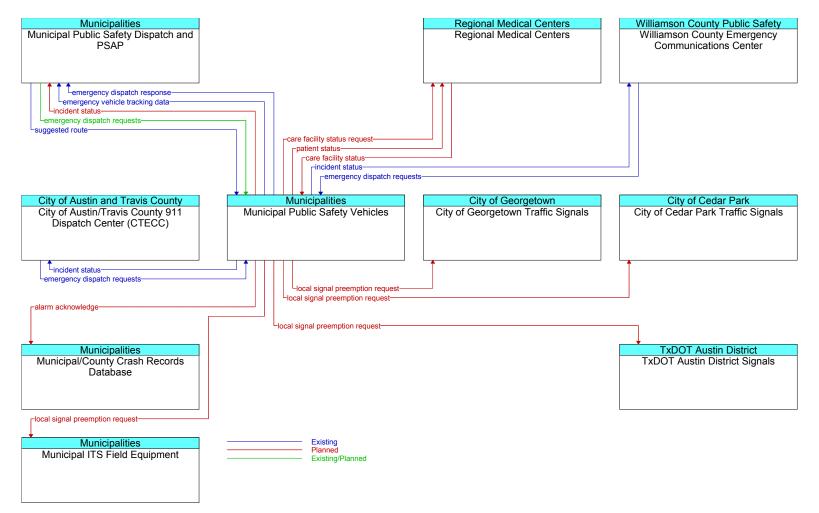


Source Element	Destination Element	Flow	Status
Municipal Public Safety Dispatch and PSAP	Williamson County Emergency Communications	incident report	Planned
(continued)	Center	incident response coordination	Planned
	Williamson County EOC	alert notification coordination	Planned
		emergency plan coordination	Planned
		evacuation coordination	Planned
		incident command information coordination	Planned
		incident report	Planned
		incident response coordination	Planned
		resource coordination	Planned
Williamson Operations		transportation system status	Planned
	Williamson County Maintenance and Construction	incident information	Planned
	Operations	maint and constr resource request	Planned

Austin Region Regional ITS Architecture Appendix D





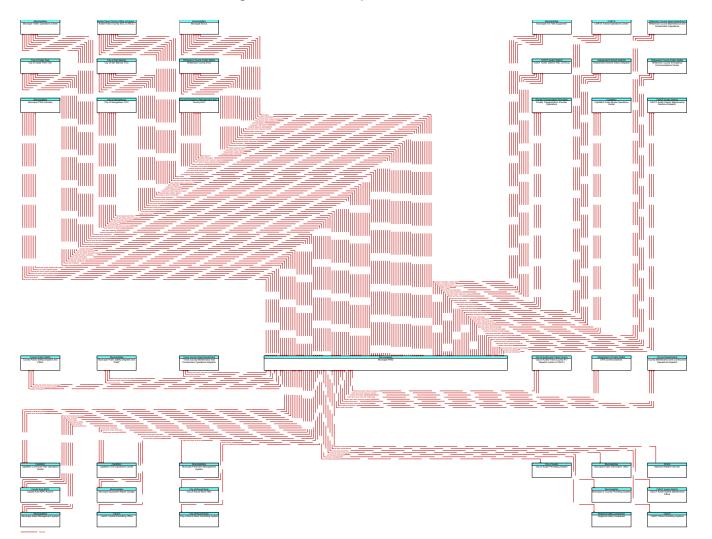


### Figure D154 – Municipal Public Safety Vehicles Interfaces





## Figure D155 – Municipal PWD Interfaces







Source Element	Destination Element	Flow	Status
Municipal PWD	Austin/Travis County EOC (CTECC)	alert status	Planned
		emergency plan coordination	Planned
		incident information	Planned
		maint and constr resource response	Planned
		road network status assessment	Planned
	Capital Area MPO Archive	maint and constr archive data	Planned
	CapMetro Commuter Rail Operations Center	current asset restrictions	Planned
		roadway maintenance status	Planned
		work zone information	Planned
	CapMetro Fixed Route Operations Center	current asset restrictions	Planned
		maint and constr work plans	Planned
		roadway maintenance status	Planned
		work zone information	Planned
	CapMetro STS Operations Center	current asset restrictions	Planned
		maint and constr work plans	Planned
		work zone information	Planned
	CARTS Transit Operations Center	current asset restrictions	Planned
		maint and constr work plans	Planned
		roadway maintenance status	Planned
		work zone information	Planned
	City of Austin Permitting System	current asset restrictions	Planned
	City of Austin/Travis County 911 Dispatch Center	incident information	Planned
	(CTECC)	maint and constr resource response	Planned
	City of Cedar Park TOC	current asset restrictions	Planned
		incident information	Planned
		maint and constr resource response	Planned
		maint and constr work plans	Planned





Source Element	Destination Element	Flow	Status
Municipal PWD (continued)	City of Cedar Park TOC (continued)	work zone information	Planned
	City of Georgetown TOC	current asset restrictions	Planned
		incident information	Planned
		maint and constr resource response	Planned
		maint and constr work plans	Planned
		work zone information	Planned
	City of Round Rock Permitting System	current asset restrictions	Planned
	City of San Marcos TOC	current asset restrictions	Planned
		incident information	Planned
		maint and constr resource response	Planned
		maint and constr work plans	Planned
		work zone information	Planned
	County EOC	alert status	Planned
		emergency plan coordination	Planned
		incident information	Planned
		maint and constr resource response	Planned
		road network status assessment	Planned
	County Maintenance and Construction Operations Dispatch	maint and constr resource coordination	Planned
		work plan coordination	Planned
		work zone information	Planned
	County Public Safety Dispatch and PSAP	incident information	Planned
		maint and constr resource response	Planned
	DPS Communications	incident information	Planned
		maint and constr resource response	Planned
	Independent School District Dispatch	current asset restrictions	Planned
		maint and constr work plans	Planned
		roadway maintenance status	Planned
		work zone information	Planned





Source Element	Destination Element	Flow	Status
Municipal PWD (continued)	Municipal Asset Management System	asset status update	Planned
	Municipal EOCs	alert status	Planned
		emergency plan coordination	Planned
		incident information	Planned
		maint and constr resource response	Planned
		road network status assessment	Planned
	Municipal Equipment Repair Garage	maint and constr fleet information	Planned
	Municipal ITS Field Equipment	roadway information system data	Planned
		video surveillance control	Planned
	Municipal or County Permitting System	current asset restrictions	Planned
	Municipal Pavement Management System	maint and constr archive data	Planned
	Municipal Public Information Office	maint and constr work plans	Planned
	Municipal Public Safety Dispatch and PSAP	incident information	Planned
		maint and constr resource response	Planned
	Municipal PWD Vehicles	maint and constr dispatch information	Planned
	Municipal Traffic Operations Center	current asset restrictions	Planned
		incident information	Planned
		maint and constr resource response	Planned
		maint and constr work plans	Planned
		work zone information	Planned
	Private Transportation Provider Operations	current asset restrictions	Planned
		maint and constr work plans	Planned
		roadway maintenance status	Planned
		work zone information	Planned
	Regional Utility Companies	work plan coordination	Planned
	Travis County Maintenance and Construction	maint and constr resource coordination	Planned
	Operations Dispatch	work plan coordination	Planned
		work zone information	Planned

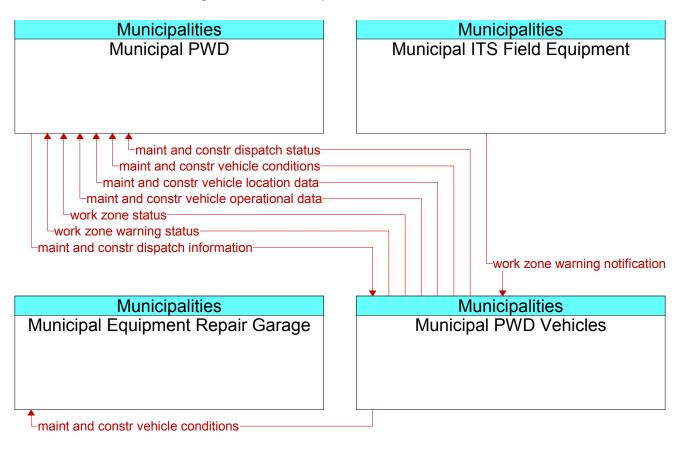




Source Element	Destination Element	Flow	Status
Municipal PWD (continued)	TxDOT Austin District Maintenance Office	work plan coordination	Planned
	TxDOT Austin District Maintenance Sections	maint and constr resource coordination	Planned
	Dispatch	work plan coordination	Planned
		work zone information	Planned
	TxDOT Austin District TMC (CTECC)	current asset restrictions	Planned
		incident information	Planned
		maint and constr resource response	Planned
	TxDOT Central Permitting Office	current asset restrictions	Planned
	TxDOT Other Permitting Systems	current asset restrictions	Planned
	Williamson County Emergency Communications Center	incident information	Planned
		maint and constr resource response	Planned
	Williamson County EOC	alert status	Planned
		emergency plan coordination	Planned
		incident information	Planned
		maint and constr resource response	Planned
		road network status assessment	Planned
	Williamson County Maintenance and Construction	maint and constr resource coordination	Planned
	Operations	work plan coordination	Planned
		work zone information	Planned







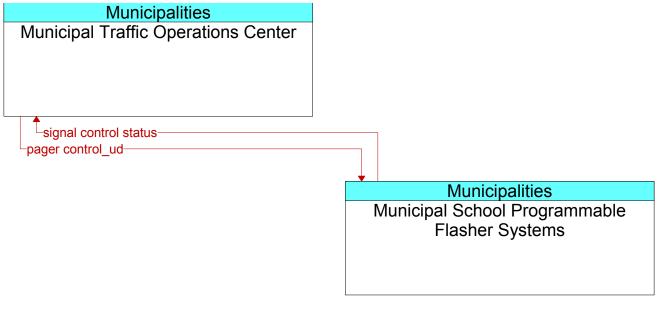
#### Figure D156 – Municipal PWD Vehicles Interfaces

Planned





## Figure D157 – Municipal School Programmable Flasher Systems Interfaces

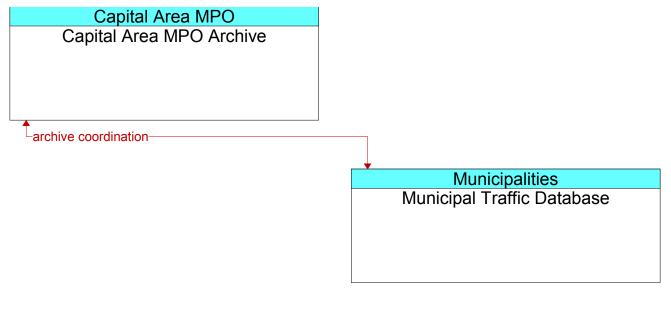


- Planned





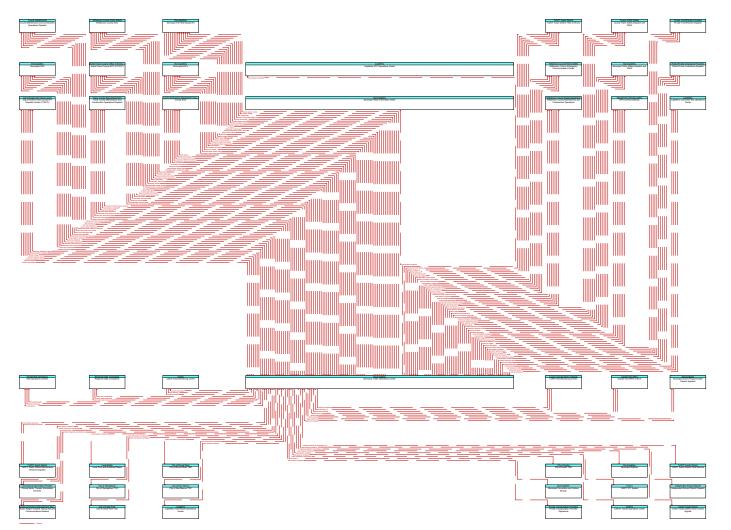
## Figure D158 – Municipal Traffic Database Interfaces







## Figure D159 – Municipal Traffic Operations Center Interfaces







Source Element	Destination Element	Flow	Status
Municipal Traffic Operations Center	Austin Region Incident, Mutual Aid and	incident report_ud	Planned
	Communications Network	incident response coordination_ud	Planned
	Austin/Travis County EOC (CTECC)	alert status	Planned
		emergency plan coordination	Planned
		incident information	Planned
		resource deployment status	Planned
		road network status assessment	Planned
	Capital Area MPO Archive	traffic archive data	Planned
	CapMetro Commuter Rail Operations Center	hri advisories	Planned
		road network conditions	Planned
	CapMetro Fixed Route Operations Center	road network conditions	Planned
	CapMetro STS Operations Center	road network conditions	Planned
	CARTS Transit Operations Center	road network conditions	Planned
	City of Austin TMC	traffic information coordination	Planned
	City of Austin/Travis County 911 Dispatch Center	incident information	Planned
	(CTECC)	resource deployment status	Planned
		road network conditions	Planned
		traffic images	Planned
	City of Cedar Park TOC	traffic information coordination	Planned
	City of Georgetown TOC	traffic information coordination	Planned
	City of Round Rock TMC	traffic information coordination	Planned
	City of San Marcos TOC	traffic information coordination	Planned
	County EOC	alert status	Planned
		emergency plan coordination	Planned
		incident information	Planned
		resource deployment status	Planned
		road network status assessment	Planned





Source Element	Destination Element	Flow	Status
Municipal Traffic Operations Center (continued)	County Maintenance and Construction Operations	incident information	Planned
	Dispatch	maint and constr resource request	Planned
		road network conditions	Planned
		work plan feedback	Planned
	County Public Safety Dispatch and PSAP	incident information	Planned
		resource deployment status	Planned
		road network conditions	Planned
		traffic images	Planned
	DPS Communications	incident information	Planned
		resource deployment status	Planned
		road network conditions	Planned
		traffic images	Planned
	Independent School District Dispatch	road network conditions	Planned
	LCRA Flood Monitoring Center	incident information	Planned
	Local Print and Broadcast Media	road network conditions	Planned
	Municipal EOCs	alert status	Planned
		emergency plan coordination	Planned
		incident information	Planned
		resource deployment status	Planned
		road network status assessment	Planned
	Municipal ITS Field Equipment	barrier system control	Planned
		hri control data	Planned
		hri request	Planned
		roadway information system data	Planned
		signal control data	Planned
		traffic sensor control	Planned
		video surveillance control	Planned
	Municipal Public Information Office	road network conditions	Planned





Source Element	Destination Element	Flow	Status
Municipal Traffic Operations Center (continued)	Municipal Public Safety Dispatch and PSAP	incident information	Planned
		resource deployment status	Planned
		road network conditions	Planned
		traffic images	Planned
	Municipal PWD	incident information	Planned
		maint and constr resource request	Planned
		road network conditions	Planned
		work plan feedback	Planned
	Municipal School Programmable Flasher Systems	pager control_ud	Planned
	Municipal Website	road network conditions	Planned
	Private Sector Traveler Information Services	road network conditions	Planned
		traffic information coordination	Planned
	Private Tow/Wrecker Dispatch	incident information	Planned
		resource deployment status	Planned
		road network conditions	Planned
	Private Transportation Provider Operations	road network conditions	Planned
	Public/Private Ambulance Dispatch	incident information	Planned
		resource deployment status	Planned
		road network conditions	Planned
	Rail Operations Centers	hri advisories	Planned
		railroad advisories	Planned
		railroad schedules	Planned
	Regional Utility Companies	work plan feedback	Planned
	Travis County Maintenance and Construction	incident information	Planned
	Operations Dispatch	maint and constr resource request	Planned
		road network conditions	Planned
		work plan feedback	Planned
	TxDOT 511 System	road network conditions	Planned



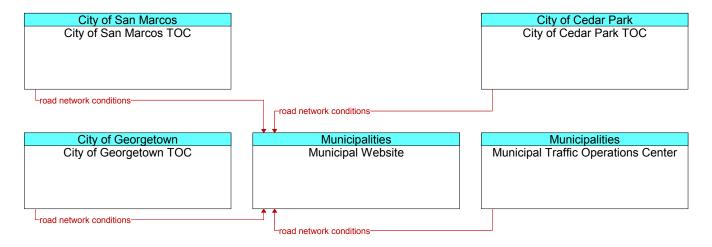


Source Element	Destination Element	Flow	Status
Municipal Traffic Operations Center (continued)	TxDOT Austin District Field Sensors	roadway equipment coordination_ud	Planned
	TxDOT Austin District Lane Control Signals	roadway equipment coordination_ud	Planned
	TxDOT Austin District TMC (CTECC)	amber alert confirmation_ud	Planned
		traffic images_ud	Planned
		traffic information coordination	Planned
	USGS Flood Monitoring Center	incident information	Planned
	Williamson County Emergency Communications Center	incident information	Planned
		resource deployment status	Planned
		road network conditions	Planned
		traffic images	Planned
	Williamson County EOC	alert status	Planned
		emergency plan coordination	Planned
		incident information	Planned
		resource deployment status	Planned
		road network status assessment	Planned
	Williamson County Maintenance and Construction	incident information	Planned
	Operations	maint and constr resource request	Planned
		road network conditions	Planned
		work plan feedback	Planned





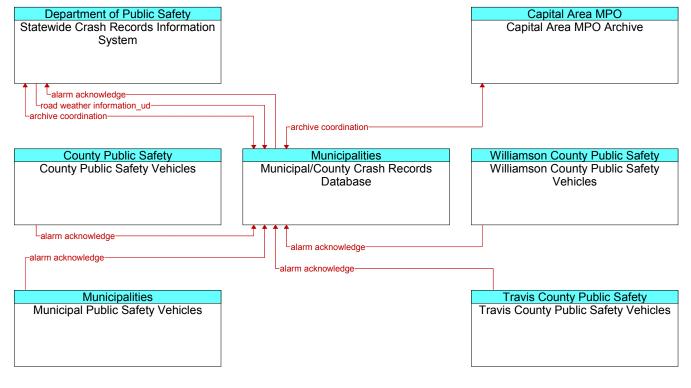
### Figure D160 – Municipal Website Interfaces





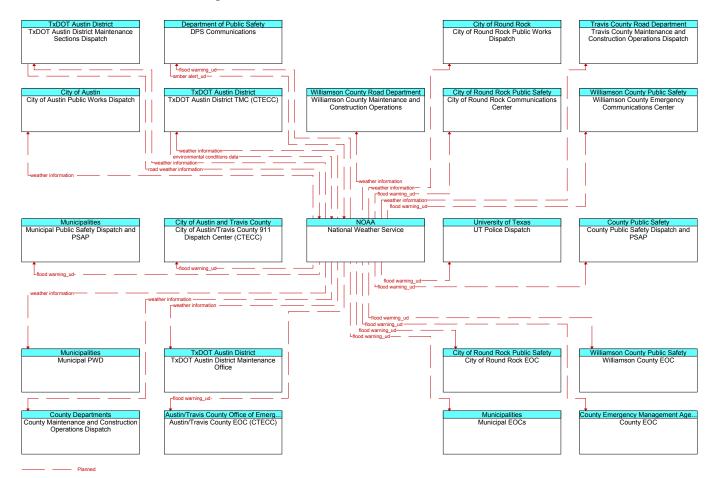










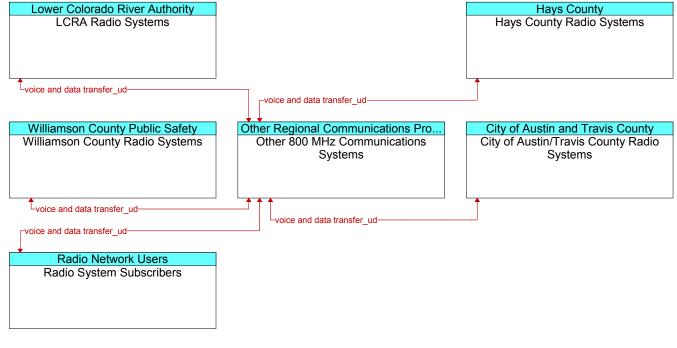


#### Figure D162 – National Weather Service Interfaces





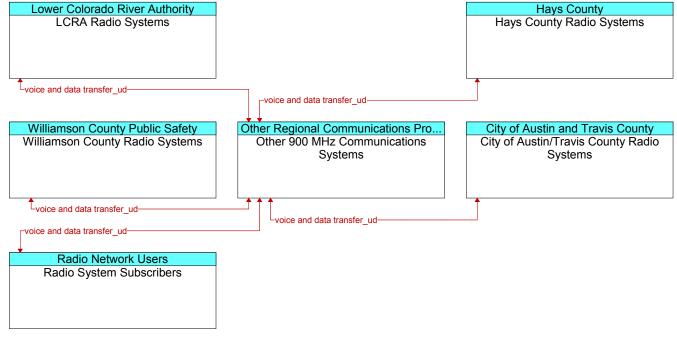






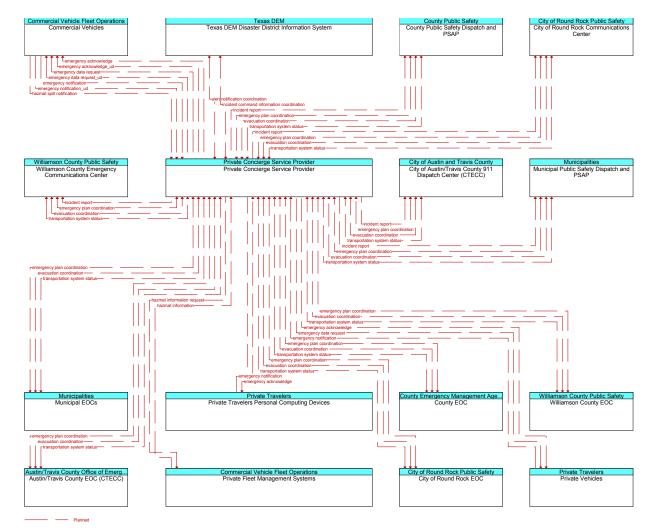










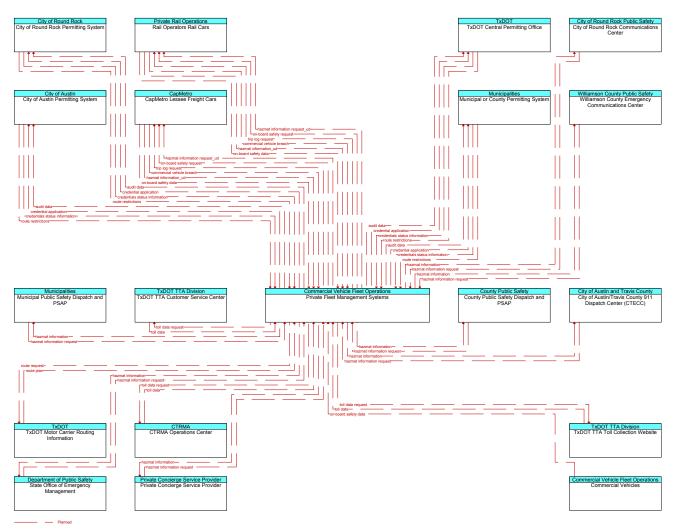






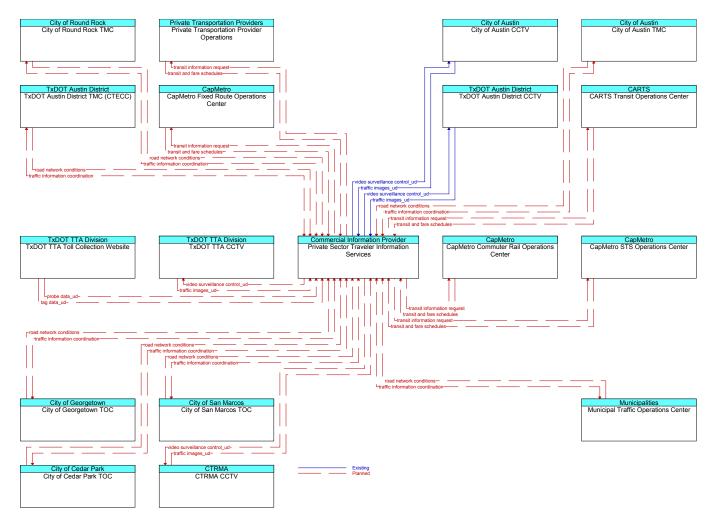










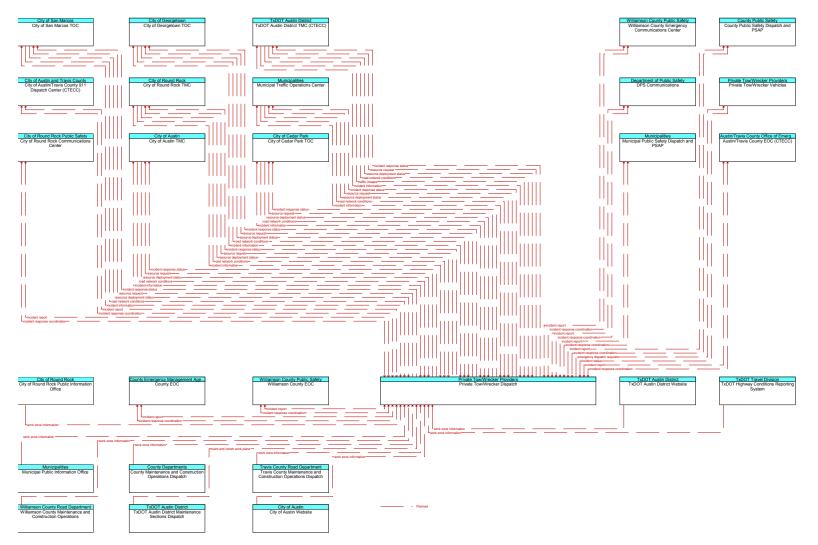


# Figure D167 – Private Sector Traveler Information Services Interfaces





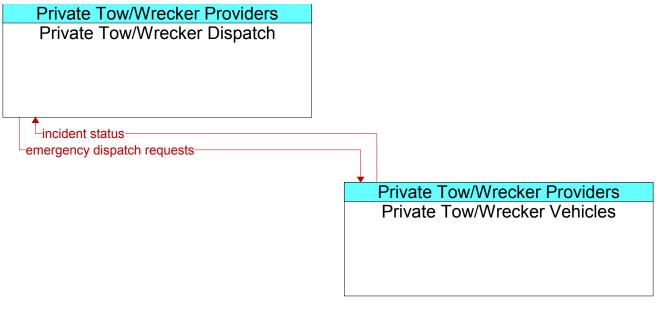
## Figure D168 – Private Tow/Wrecker Dispatch Interfaces







## Figure D169 – Private Tow/Wrecker Vehicles Interfaces

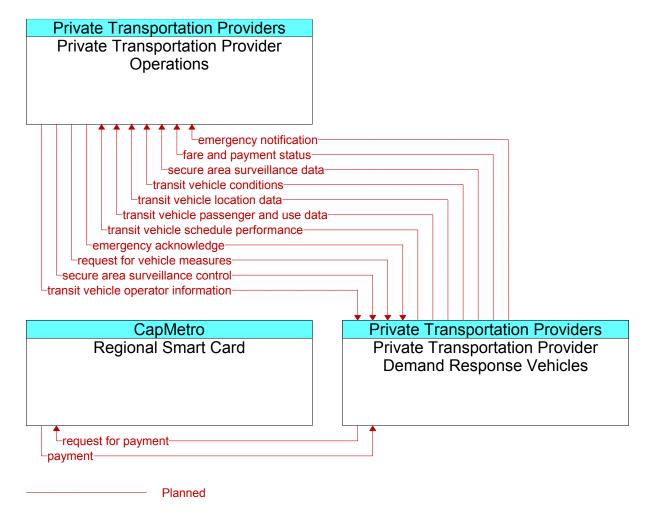


- Planned





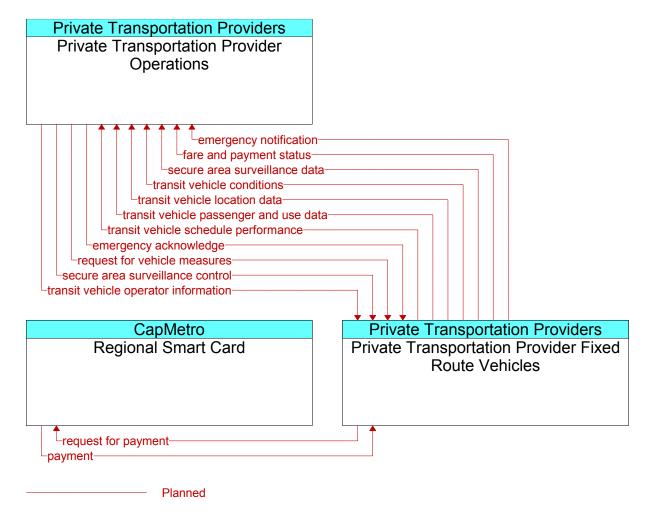
#### Figure D170 – Private Transportation Provider Demand Response Vehicles Interfaces







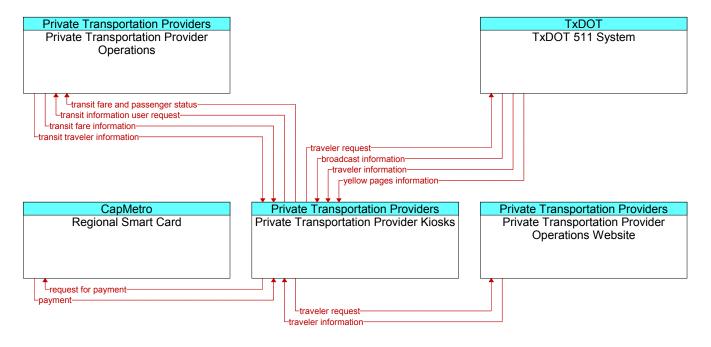
### Figure D171 – Private Transportation Provider Fixed Route Vehicles Interfaces





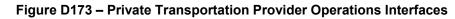


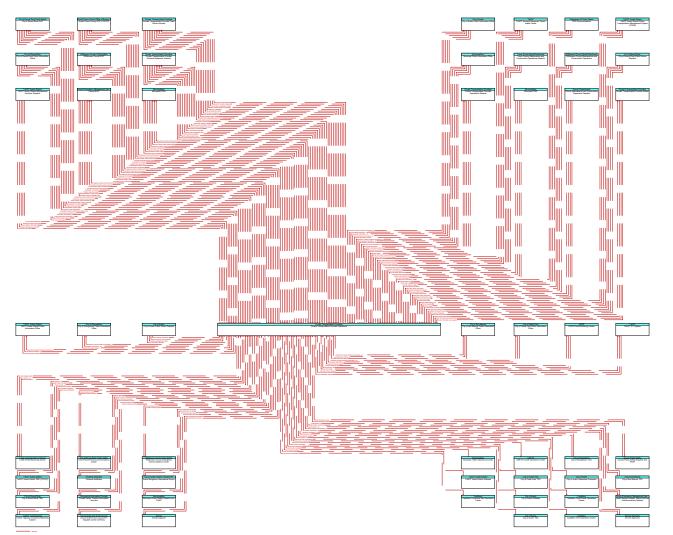
















Source Element	Destination Element	Flow	Status
Private Transportation Provider Operations	Amtrak Dispatch	transit multimodal information	Planned
	Austin Bergstrom International Airport	transit multimodal information	Planned
	Austin Region Incident, Mutual Aid and	incident report_ud	Planned
	Communications Network	incident response coordination_ud	Planned
	Austin/Travis County EOC (CTECC)	emergency plan coordination	Planned
		emergency transit schedule information	Planned
		emergency transit service response	Planned
		transit system status assessment	Planned
	CapMetro Commuter Rail Operations Center	transit service coordination	Planned
	CapMetro Fixed Route Operations Center	transit service coordination	Planned
	CapMetro STS Operations Center	transit service coordination	Planned
	CARTS Transit Operations Center	transit service coordination	Planned
	City of Austin Public Information Office	emergency transit schedule information_ud	Planned
	City of Austin/Travis County 911 Dispatch Center (CTECC)	transit emergency data	Planned
	City of Cedar Park Public Information Office	emergency transit schedule information_ud	Planned
	City of Georgetown Public Information Office	emergency transit schedule information_ud	Planned
	City of Round Rock Communications Center	transit emergency data	Planned
	City of Round Rock EOC	emergency plan coordination	Planned
		emergency transit schedule information	Planned
		emergency transit service response	Planned
		transit system status assessment	Planned
	City of Round Rock Public Information Office	emergency transit schedule information_ud	Planned
		emergency transit schedule information_ud	Planned
	County EOC	emergency plan coordination	Planned
		emergency transit schedule information	Planned
		emergency transit service response	Planned





Source Element	Destination Element	Flow	Status
Private Transportation Provider Operations (continued)	County EOC (continued)	transit system status assessment	Planned
	County Public Safety Dispatch and PSAP	transit emergency data	Planned
	DPS Communications	amber alert confirmation_ud	Planned
		transit emergency data	Planned
	Financial Institution	payment request	Planned
	LCRA Flood Monitoring Center	transit emergency data	Planned
	Municipal EOCs	emergency plan coordination	Planned
		emergency transit schedule information	Planned
		emergency transit service response	Planned
		transit system status assessment	Planned
	Municipal Public Information Office	emergency transit schedule information_ud	Planned
	Municipal Public Safety Dispatch and PSAP	transit emergency data	Planned
	Private Sector Traveler Information Services	transit and fare schedules	Planned
	Private Transportation Provider Demand Response Vehicles	emergency acknowledge	Planned
		request for vehicle measures	Planned
		secure area surveillance control	Planned
		transit vehicle operator information	Planned
	Private Transportation Provider Fixed Route Vehicles	emergency acknowledge	Planned
		request for vehicle measures	Planned
		secure area surveillance control	Planned
		transit vehicle operator information	Planned
	Private Transportation Provider Kiosks	transit fare information	Planned
		transit traveler information	Planned
	Private Transportation Provider Operations Website	demand responsive transit plan	Planned
		transit and fare schedules	Planned
	Service Agencies	ridership information_ud	Planned
	TxDOT 511 System	transit and fare schedules	Planned
		transit incident information	Planned



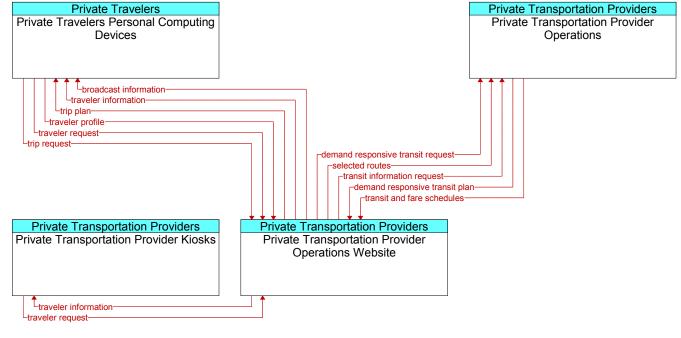


Source Element	Destination Element	Flow	Status
Private Transportation Provider Operations (continued)	TxDOT Austin District Public Information Office	emergency transit schedule information_ud	Planned
	TxDOT Austin District Public Transportation Management System (PTMS)	transit archive data	Planned
	TxDOT Demand Response Transit Intake Center	demand responsive transit request	Planned
		selected routes	Planned
		transit information request	Planned
	USGS Flood Monitoring Center	transit emergency data	Planned
	Williamson County Emergency Communications Center	transit emergency data	Planned
	Williamson County EOC	emergency plan coordination	Planned
		emergency transit schedule information	Planned
		emergency transit service response	Planned
		transit system status assessment	Planned



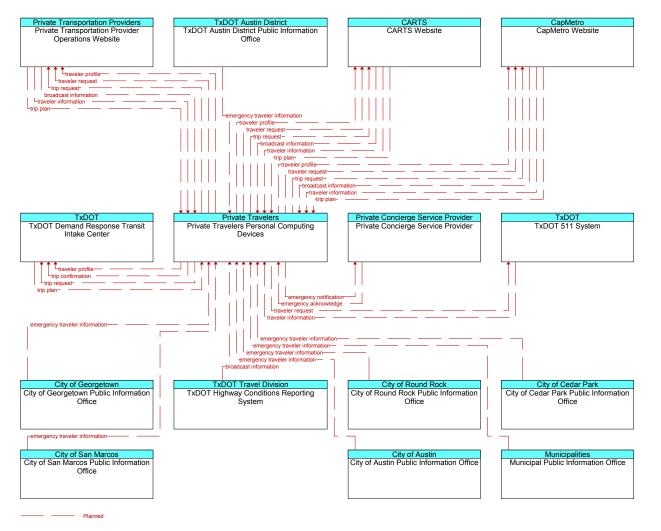










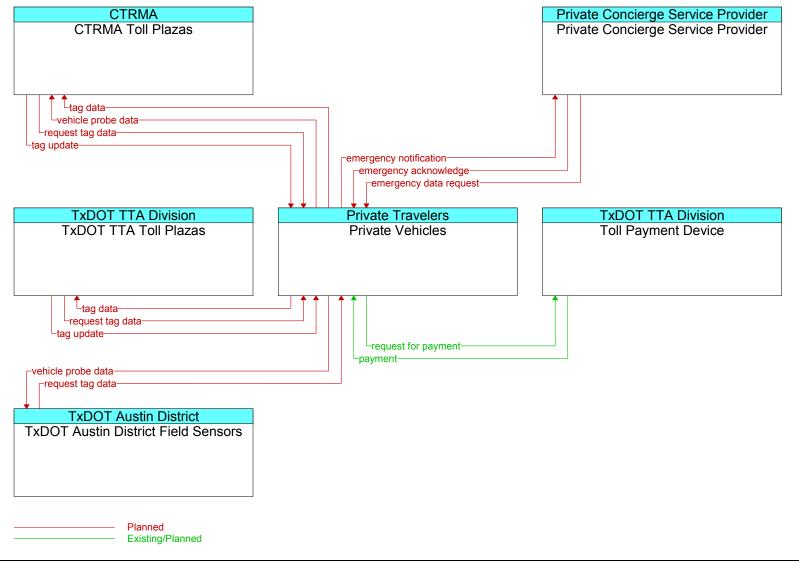








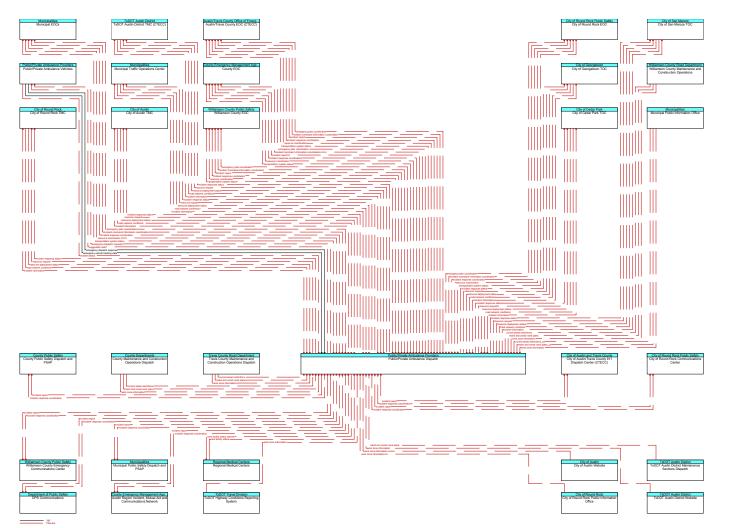
### Figure D176 – Private Vehicles Interfaces







# Figure D177 – Public/Private Ambulance Dispatch Interfaces







Source Element	Destination Element	Flow	Status
Public/Private Ambulance Dispatch	Austin Region Incident, Mutual Aid and Communications Network	incident report	Planned
		incident response coordination	Planned
	Austin/Travis County EOC (CTECC)	emergency plan coordination	Planned
		incident command information coordination	Planned
		incident report	Planned
		incident response coordination	Planned
		resource coordination	Planned
		transportation system status	Planned
	City of Austin TMC	incident information	Planned
		incident response status	Planned
		resource request	Planned
	City of Austin/Travis County 911 Dispatch Center (CTECC)	incident report	Planned
		incident response coordination	Planned
	City of Cedar Park TOC	incident information	Planned
		incident response status	Planned
		resource request	Planned
	City of Georgetown TOC	incident information	Planned
		incident response status	Planned
		resource request	Planned
	City of Round Rock Communications Center	incident report	Planned
		incident response coordination	Planned
	City of Round Rock EOC	emergency plan coordination	Planned
		incident command information coordination	Planned
		incident response coordination	Planned
		resource coordination	Planned
		transportation system status	Planned





Source Element	Destination Element	Flow	Status
Public/Private Ambulance Dispatch (continued)	City of Round Rock TMC	incident information	Planned
		incident response status	Planned
		resource request	Planned
	City of San Marcos TOC	incident information	Planned
		incident response status	Planned
		resource request	Planned
	County EOC	emergency plan coordination	Planned
		incident command information coordination	Planned
		incident report	Planned
		incident response coordination	Planned
		resource coordination	Planned
		transportation system status	Planned
	County Public Safety Dispatch and PSAP	incident report	Planned
		incident response coordination	Planned
	DPS Communications	incident report	Planned
		incident response coordination	Planned
	Municipal EOCs	emergency plan coordination	Planned
		incident command information coordination	Planned
		incident response coordination	Planned
		resource coordination	Planned
		transportation system status	Planned
	Municipal Public Safety Dispatch and PSAP	incident report	Planned
		incident response coordination	Planned
	Municipal Traffic Operations Center	incident information	Planned
		incident response status	Planned
		resource request	Planned
	Public/Private Ambulance Vehicles	emergency dispatch requests	Planned
		suggested route	Planned





Source Element	Destination Element	Flow	Status
Public/Private Ambulance Dispatch (continued)	Regional Medical Centers	care facility status request	Planned
	TxDOT Austin District TMC (CTECC)	incident information	Planned
		incident response status	Planned
		resource request	Planned
	Williamson County Emergency Communications Center	incident report	Planned
		incident response coordination	Planned
	Williamson County EOC	emergency plan coordination	Planned
		incident command information coordination	Planned
		incident report	Planned
		incident response coordination	Planned
		resource coordination	Planned
		transportation system status	Planned





Austin Region

Appendix D

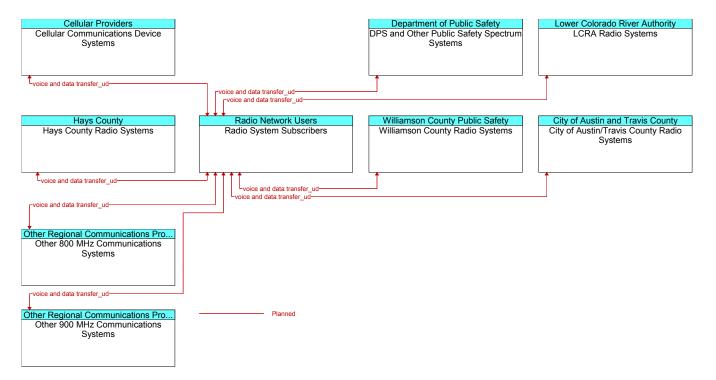
Regional ITS Architecture

#### Public/Private Ambulance Providers Regional Medical Centers City of Georgetown Public/Private Ambulance Dispatch Regional Medical Centers City of Georgetown Traffic Signals -emergency dispatch response -emergency vehicle tracking data -incident status--emergency dispatch requests suggested routecare facility status requestpatient statuscare facility status--local signal preemption request-City of Cedar Park Public/Private Ambulance Providers City of San Marcos City of Round Rock City of Cedar Park Traffic Signals Public/Private Ambulance Vehicles City of San Marcos Traffic Signals City of Round Rock Traffic Signals Llocal signal preemption request--local signal preemption request Llocal signal preemption request--local signal preemption request--local signal preemption request-TxDOT Austin District TxDOT Austin District Signals Municipalities Municipal ITS Field Equipment -local signal preemption request-City of Austin Planned Existing/Planned City of Austin Traffic Signals

### Figure D178 – Public/Private Ambulance Vehicles Interfaces





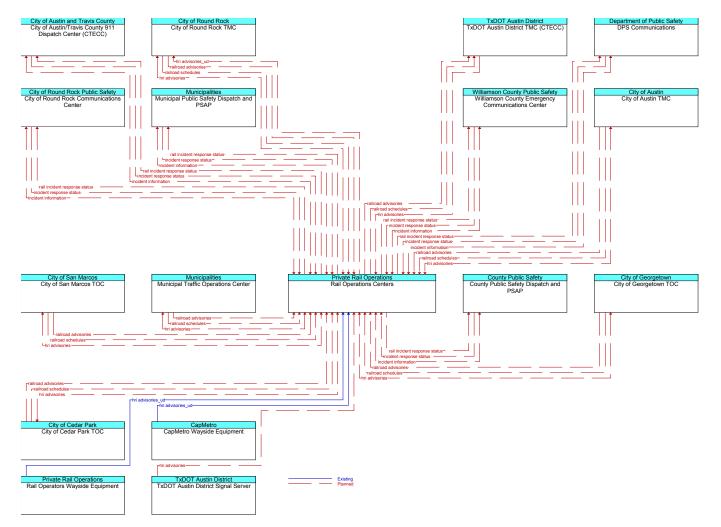


### Figure D179 – Radio System Subscribers Interfaces





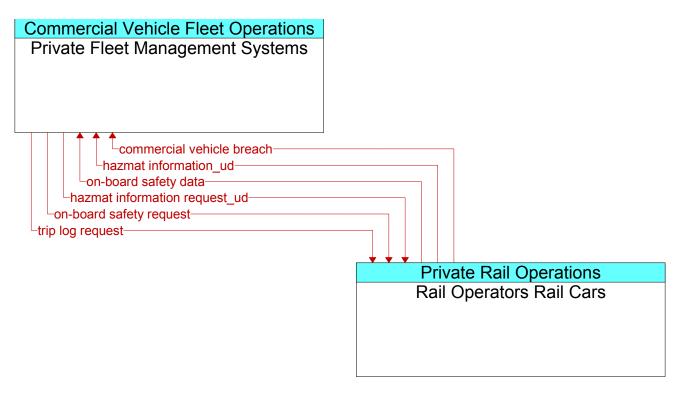








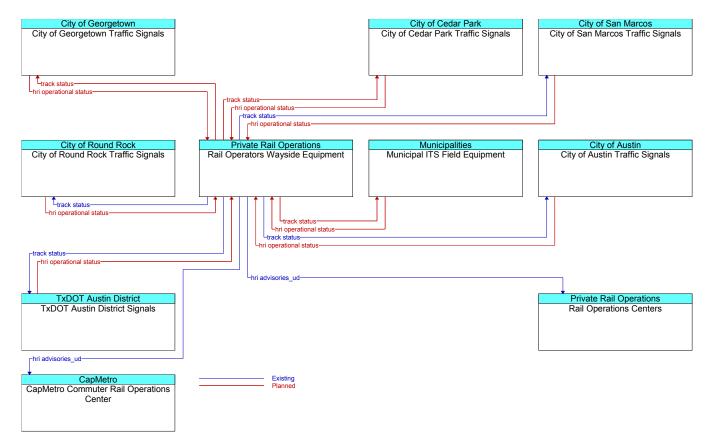
### Figure D181 – Rail Operators Rail Cars Interfaces



------ Planned







# Figure D182 – Rail Operators Wayside Equipment Interfaces

Austin Region

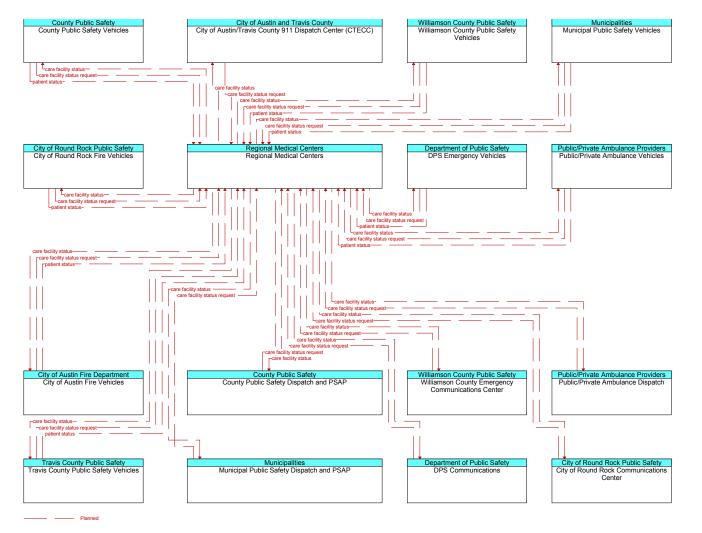
Appendix D

Regional ITS Architecture



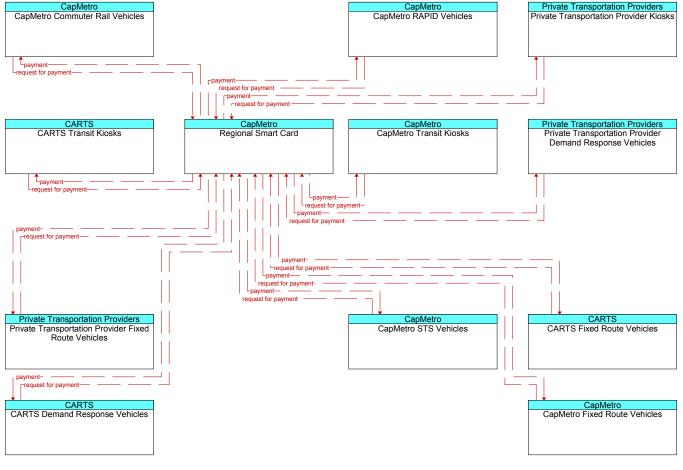


# Figure D183 – Regional Medical Centers Interfaces







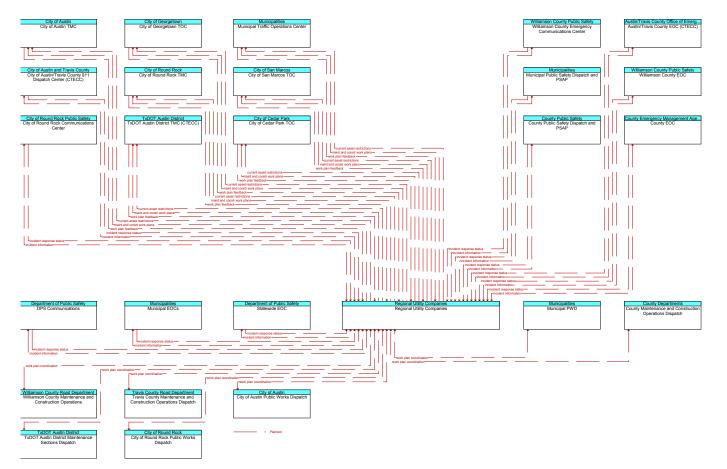


# Figure D184 – Regional Smart Card Interfaces

------ · Planned



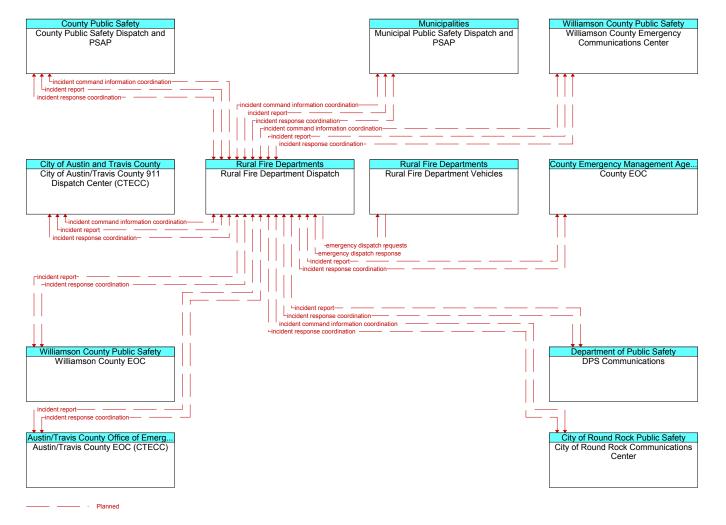




# Figure D185 – Regional Utility Companies Interfaces





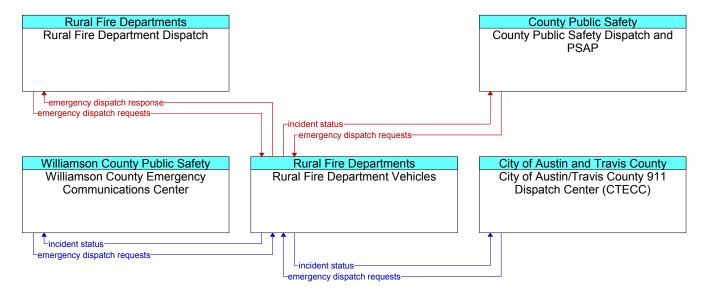


#### Figure D186 – Rural Fire Department Dispatch Interfaces







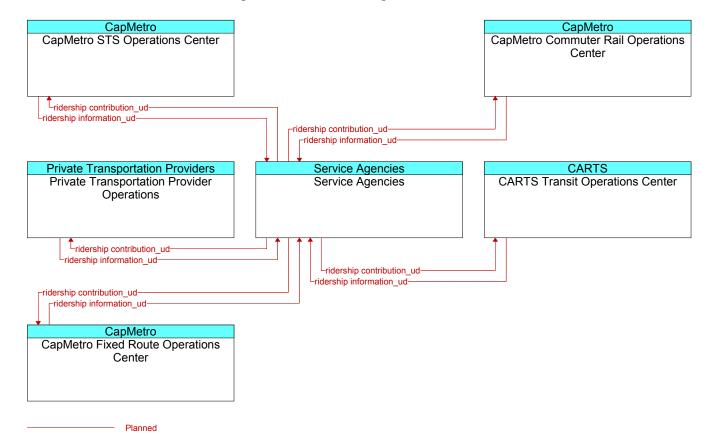


Existing Planned





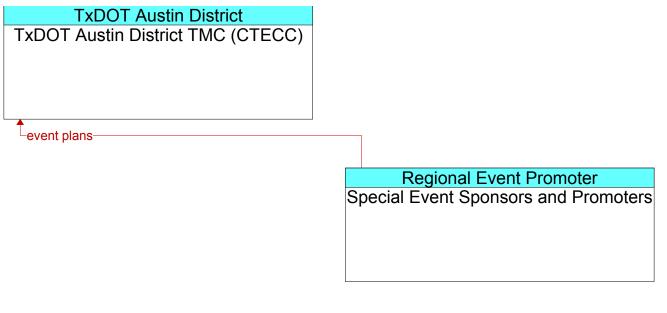
### Figure D188 – Service Agencies Interfaces







# Figure D189 – Special Event Sponsors and Promoters Interfaces

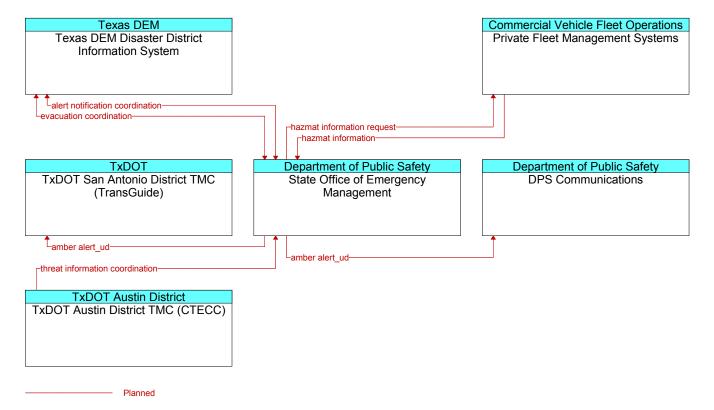


----- Planned





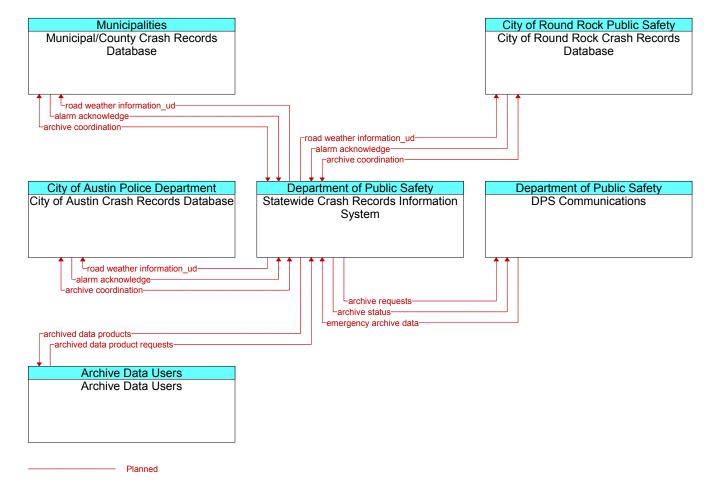








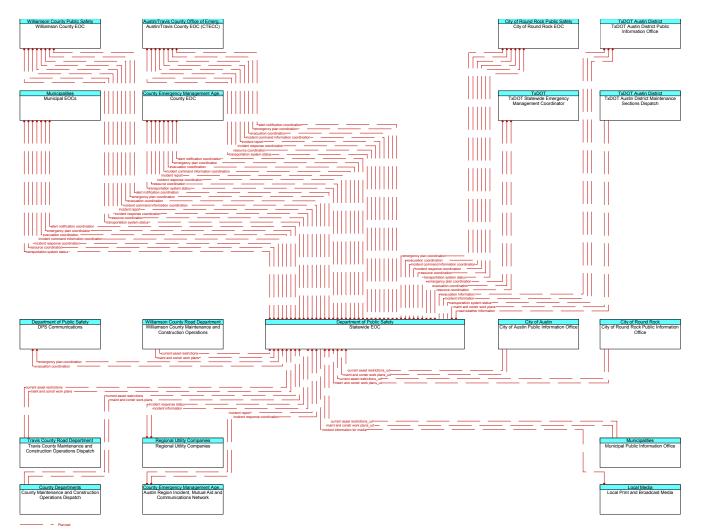








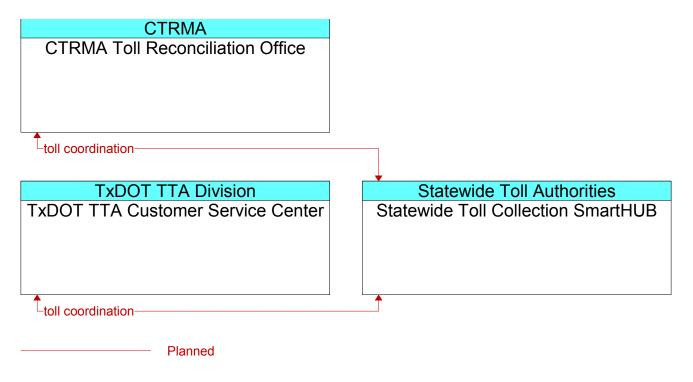
# Figure D192 – Statewide EOC Interfaces








# Figure D193 – Statewide Toll Collection SmartHUB Interfaces







# Figure D194 – TCEQ Field Emissions Monitors Interfaces



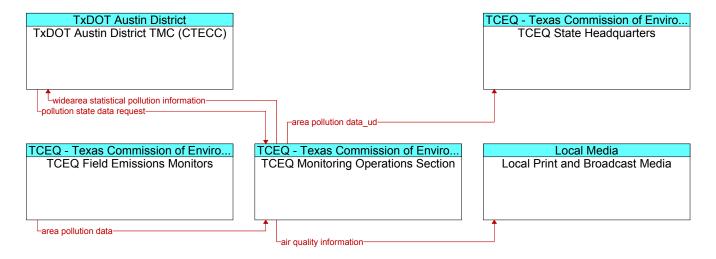
Planned

Appendix D





# Figure D195 – TCEQ Monitoring Operations Section Interfaces

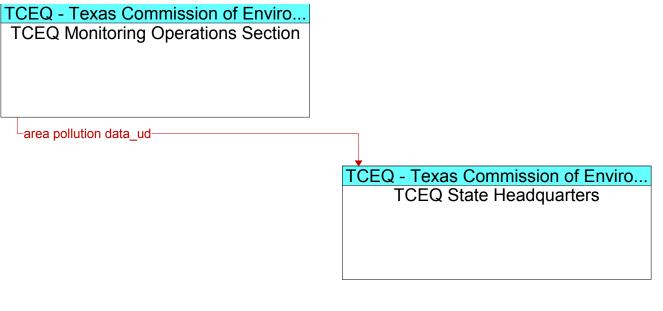


----- Planned





### Figure D196 – TCEQ State Headquarters Interfaces

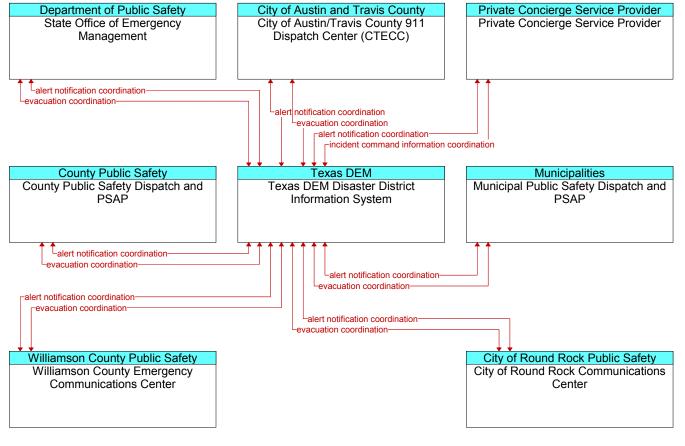


- Planned





# Figure D197 – Texas DEM Disaster District Information System Interfaces

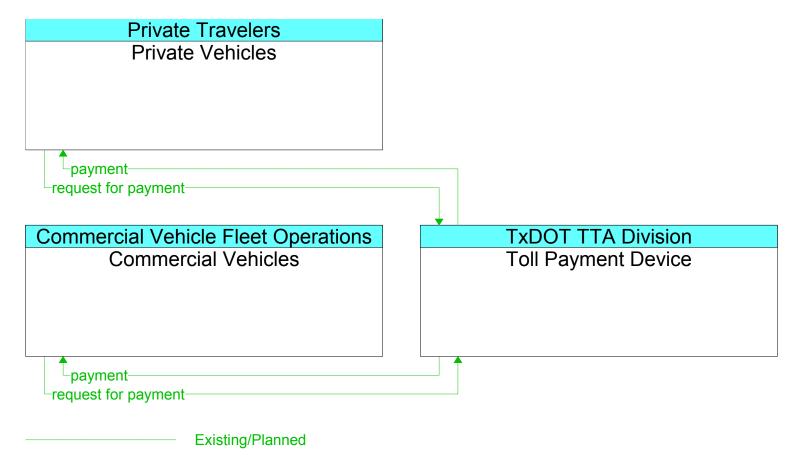


----- Planned





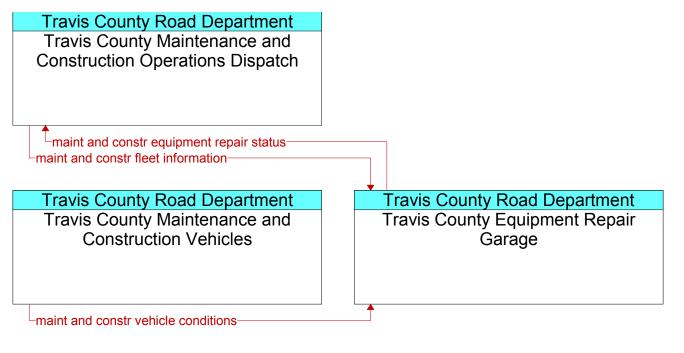
# Figure D198 – Toll Payment Device Interfaces







# Figure D199 – Travis County Equipment Repair Garage Interfaces

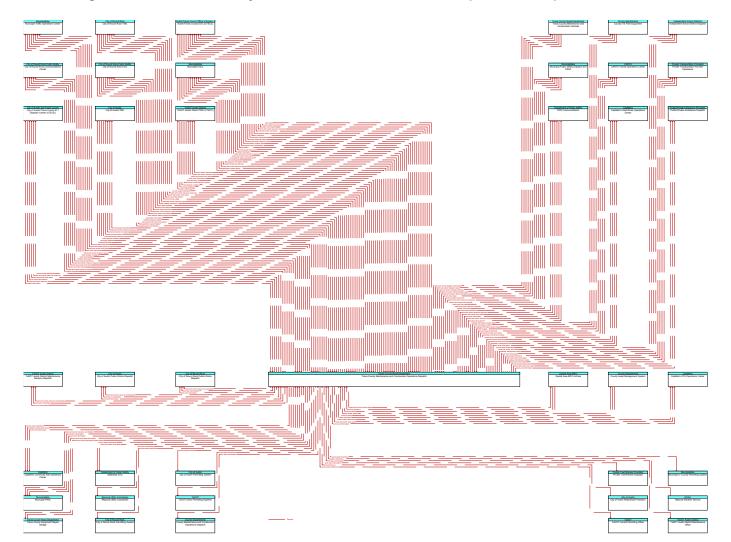


D-308

Planned







# Figure D200 – Travis County Maintenance and Construction Operations Dispatch Interfaces





Source Element	Destination Element	Flow	Status
Travis County Maintenance and Construction Operations Dispatch	Austin/Travis County EOC (CTECC)	alert status	Planned
		current asset restrictions	Planned
		emergency plan coordination	Planned
		incident information	Planned
		maint and constr resource response	Planned
		maint and constr work plans	Planned
		road network status assessment	Planned
	Capital Area MPO Archive	maint and constr archive data	Planned
	CapMetro Commuter Rail Operations Center	current asset restrictions	Planned
		roadway maintenance status	Planned
		work zone information	Planned
	CapMetro Fixed Route Operations Center	current asset restrictions	Planned
		maint and constr work plans	Planned
		roadway maintenance status	Planned
		work zone information	Planned
	CapMetro STS Operations Center	current asset restrictions	Planned
		maint and constr work plans	Planned
		work zone information	Planned
	CARTS Transit Operations Center	current asset restrictions	Planned
		maint and constr work plans	Planned
		roadway maintenance status	Planned
		work zone information	Planned
	City of Austin Permitting System	current asset restrictions	Planned
	City of Austin Public Works Dispatch	maint and constr resource coordination	Planned
		work plan coordination	Planned
		work zone information	Planned





Source Element	Destination Element	Flow	Status
Travis County Maintenance and Construction	City of Austin TMC	current asset restrictions	Planned
Operations Dispatch (continued)		incident information	Planned
		maint and constr resource response	Planned
		maint and constr work plans	Planned
		work zone information	Planned
	City of Austin/Travis County 911 Dispatch Center	current asset restrictions	Planned
	(CTECC)	incident information	Planned
		maint and constr resource response	Planned
		maint and constr work plans	Planned
		work zone information	Planned
	City of Round Rock Communications Center	current asset restrictions	Planned
		incident information	Planned
		maint and constr resource response	Planned
		maint and constr work plans	Planned
		work zone information	Planned
	City of Round Rock EOC	current asset restrictions	Planned
		emergency plan coordination	Planned
		maint and constr resource response	Planned
		maint and constr work plans	Planned
		road network status assessment	Planned
	City of Round Rock Permitting System	current asset restrictions	Planned
	City of Round Rock Public Works Dispatch	maint and constr resource coordination	Planned
		work plan coordination	Planned
		work zone information	Planned
	City of Round Rock TMC	current asset restrictions	Planned
		incident information	Planned
		maint and constr resource response	Planned
		maint and constr work plans	Planned

01/31/07





Source Element	Destination Element	Flow	Status
Travis County Maintenance and Construction Operations Dispatch (continued)	City of Round Rock TMC (continued)	work zone information	Planned
	County Asset Management System	asset status update	Planned
	County ITS Field Equipment	roadway information system data	Planned
		video surveillance control	Planned
	County Maintenance and Construction Operations Dispatch	work plan coordination	Planned
	DPS Communications	current asset restrictions	Planned
		incident information	Planned
		maint and constr resource response	Planned
		maint and constr work plans	Planned
		work zone information	Planned
	Independent School District Dispatch	current asset restrictions	Planned
		maint and constr work plans	Planned
		roadway maintenance status	Planned
		work zone information	Planned
	Municipal EOCs	alert status	Planned
		current asset restrictions	Planned
		emergency plan coordination	Planned
		incident information	Planned
		maint and constr resource response	Planned
		maint and constr work plans	Planned
		road network status assessment	Planned
	Municipal or County Permitting System	current asset restrictions	Planned
	Municipal Public Safety Dispatch and PSAP	current asset restrictions	Planned
		incident information	Planned
		maint and constr resource response	Planned
		maint and constr work plans	Planned
		work zone information	Planned





Source Element	Destination Element	Flow	Status
Travis County Maintenance and Construction	Municipal PWD	maint and constr resource coordination	Planned
Operations Dispatch (continued)		work plan coordination	Planned
		work zone information	Planned
	Municipal Traffic Operations Center	current asset restrictions	Planned
		incident information	Planned
		maint and constr resource response	Planned
		maint and constr work plans	Planned
		work zone information	Planned
	Private Tow/Wrecker Dispatch	work zone information	Planned
	Private Transportation Provider Operations	current asset restrictions	Planned
		maint and constr work plans	Planned
		roadway maintenance status	Planned
		work zone information	Planned
	Public/Private Ambulance Dispatch	current asset restrictions	Planned
		maint and constr work plans	Planned
		work zone information	Planned
	Regional Utility Companies	work plan coordination	Planned
	Statewide EOC	current asset restrictions	Planned
		maint and constr work plans	Planned
	Travis County Equipment Repair Garage	maint and constr fleet information	Planned
	Travis County Maintenance and Construction Vehicles	maint and constr dispatch information	Planned
	TxDOT Austin District Maintenance Office	work plan coordination	Planned
	TxDOT Austin District Maintenance Sections	maint and constr resource coordination	Planned
	Dispatch	work plan coordination	Planned
		work zone information	Planned
	TxDOT Austin District TMC (CTECC)	current asset restrictions	Planned
		incident information	Planned



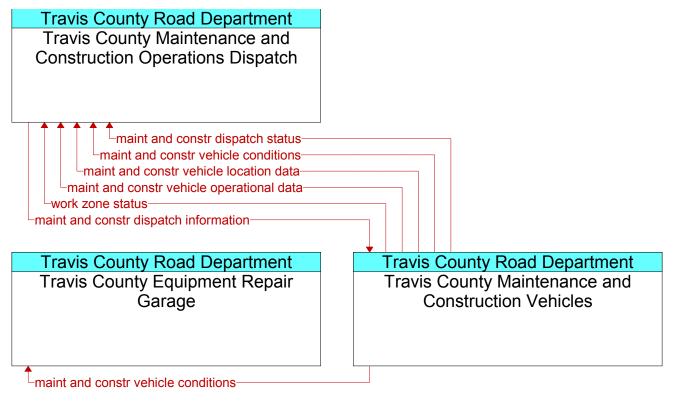


Source Element	Destination Element	Flow	Status
Travis County Maintenance and Construction	TxDOT Austin District TMC (CTECC) (continued)	maint and constr resource response	Planned
Operations Dispatch (continued)		maint and constr work plans	Planned
		work zone information	Planned
	TxDOT Central Permitting Office	current asset restrictions	Planned
	TxDOT Other Permitting Systems	current asset restrictions	Planned





# Figure D201 – Travis County Maintenance and Construction Vehicles Interfaces

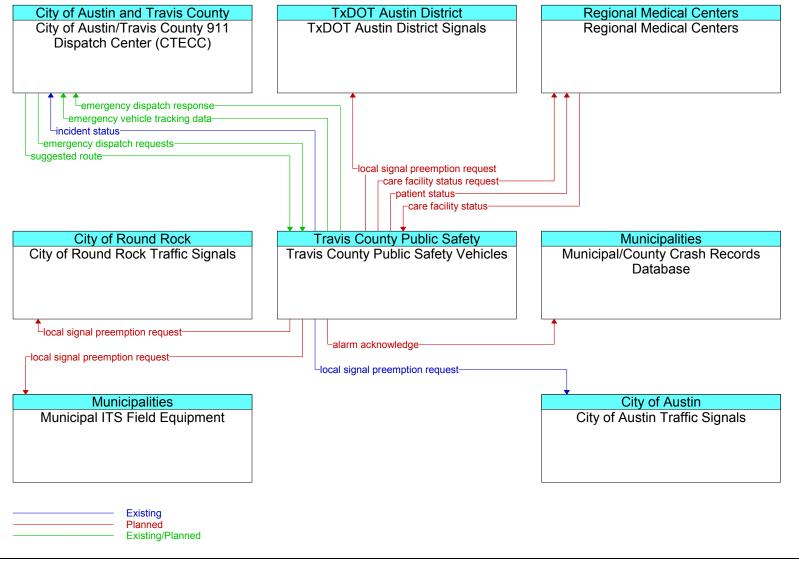


Planned



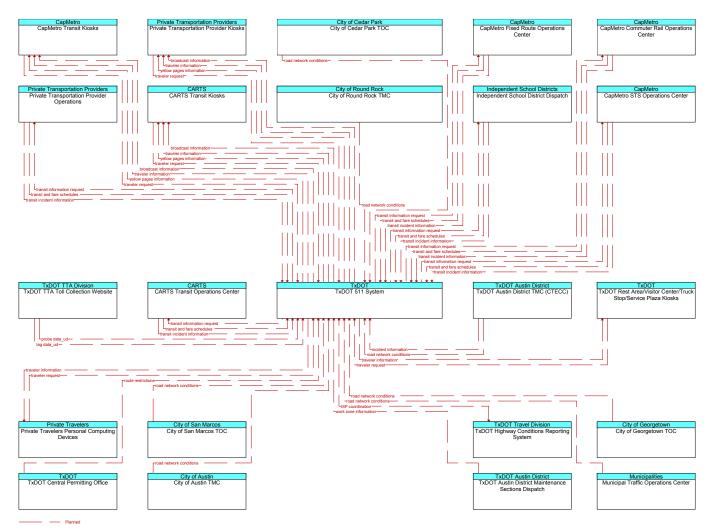


# Figure D202 – Travis County Public Safety Vehicles Interfaces







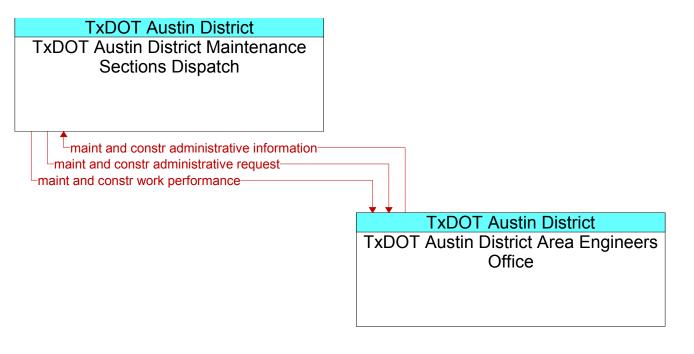


# Figure D203 – TxDOT 511 System Interfaces





## Figure D204 – TxDOT Austin District Area Engineers Office Interfaces

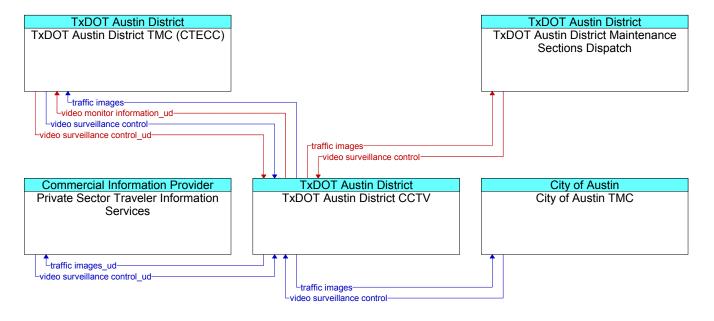


— Planned





#### Figure D205 – TxDOT Austin District CCTV Interfaces

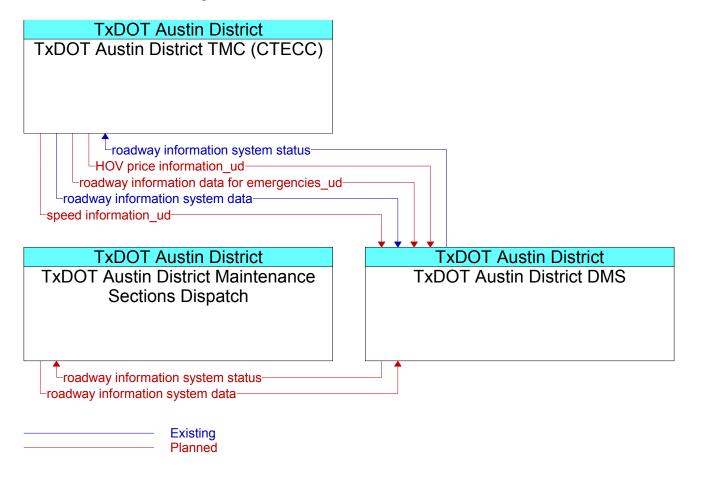






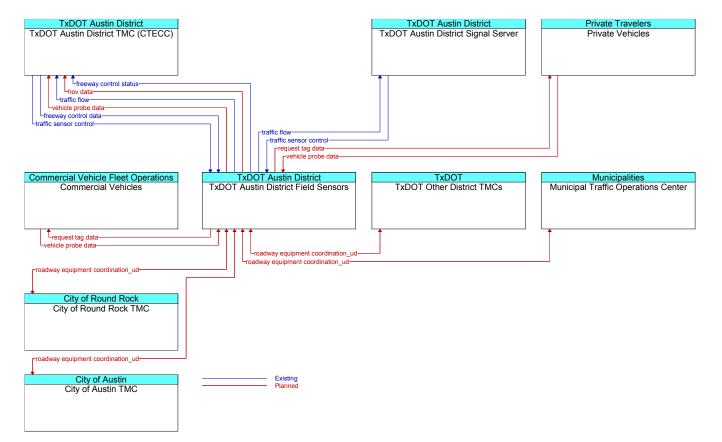


#### Figure D206 – TxDOT Austin District DMS Interfaces







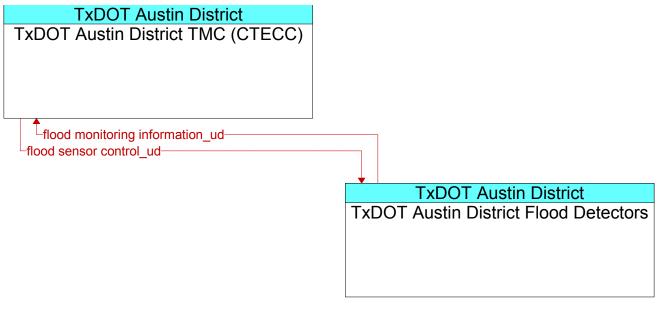


# Figure D207 – TxDOT Austin District Field Sensors Interfaces





### Figure D208 – TxDOT Austin District Flood Detectors Interfaces

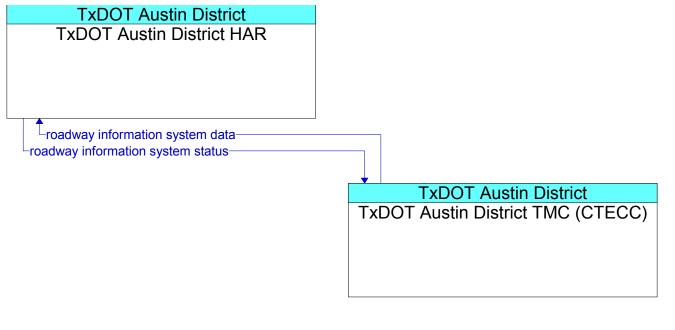


- Planned





## Figure D209 – TxDOT Austin District HAR Interfaces

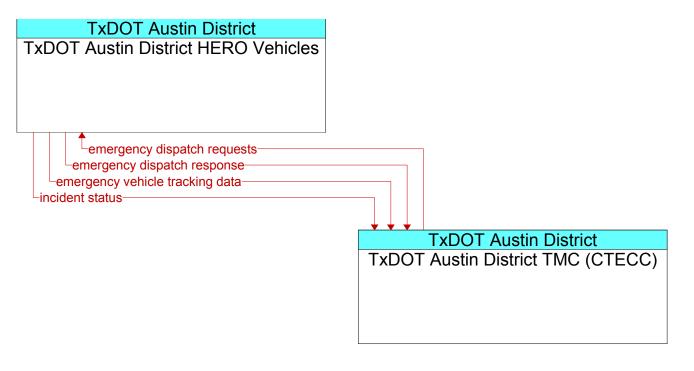


— Existing





### Figure D210 – TxDOT Austin District HERO Vehicles Interfaces

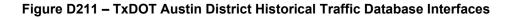


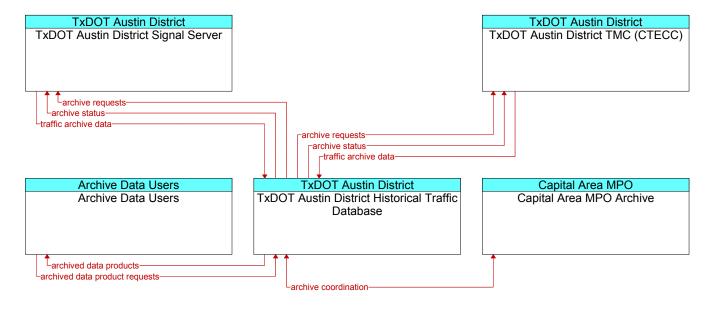
----- Planned

D-324







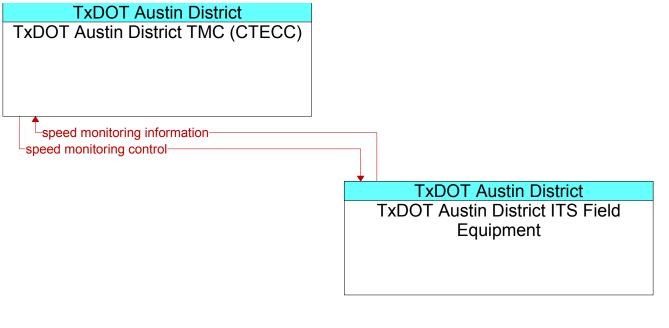


----- Planned





# Figure D212 – TxDOT Austin District ITS Field Equipment Interfaces

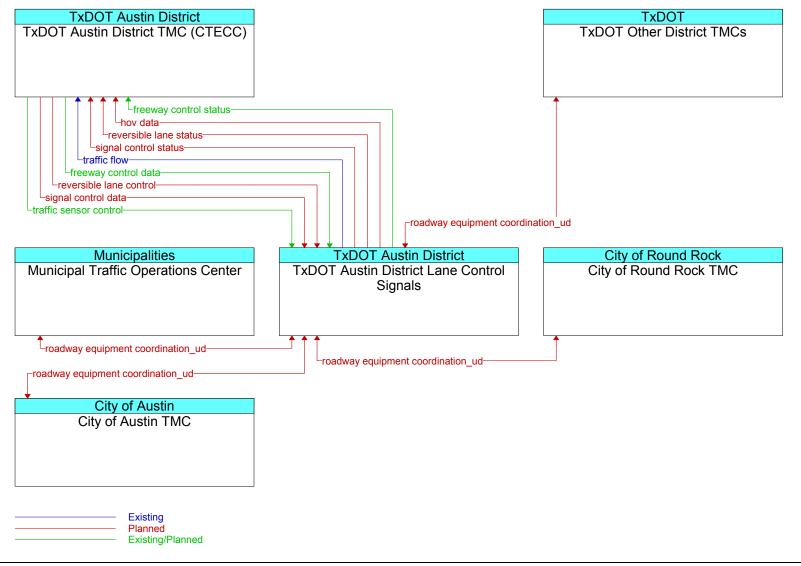


— Planned





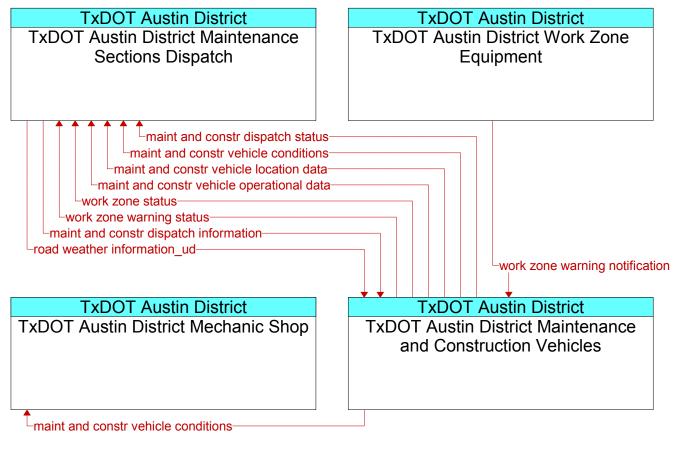
## Figure D213 – TxDOT Austin District Lane Control Signals Interfaces







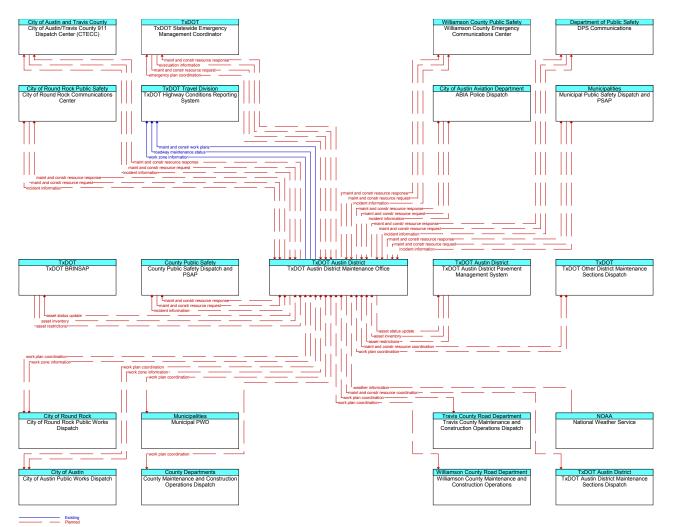
#### Figure D214 – TxDOT Austin District Maintenance and Construction Vehicles Interfaces



— Planned



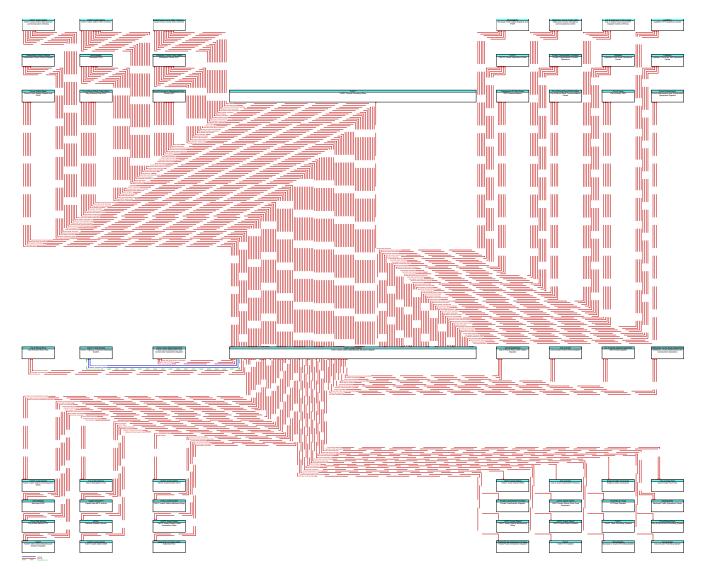




# Figure D215 – TxDOT Austin District Maintenance Office Interfaces







# Figure D216 – TxDOT Austin District Maintenance Sections Dispatch Interfaces





Source Element	Destination Element	Flow	Status
TxDOT Austin District Maintenance Sections Dispatch (continued)	ctions ABIA Police Dispatch	incident information	Planned
		maint and constr resource response	Planned
	Austin/Travis County EOC (CTECC)	alert status	Planned
		emergency plan coordination	Planned
		incident information	Planned
		maint and constr resource response	Planned
		maint and constr work plans	Planned
		road network status assessment	Planned
		road weather information	Planned
	Capital Area MPO Archive	maint and constr archive data	Planned
	CapMetro Commuter Rail Operations Center	current asset restrictions	Planned
		road weather information	Planned
		roadway maintenance status	Planned
		work zone information	Planned
	CapMetro Fixed Route Operations Center	current asset restrictions	Planned
		maint and constr work plans	Planned
		road weather information	Planned
		roadway maintenance status	Planned
		work zone information	Planned
	CapMetro STS Operations Center	current asset restrictions	Planned
		maint and constr work plans	Planned
		road weather information	Planned
		work zone information	Planned
	CARTS Transit Operations Center	current asset restrictions	Planned
		maint and constr work plans	Planned
		road weather information	Planned
		roadway maintenance status	Planned





Source Element	Destination Element	Flow	Status
TxDOT Austin District Maintenance Sections Dispatch (continued)	CARTS Transit Operations Center (continued)	work zone information	Planned
	City of Austin Permitting System	current asset restrictions	Planned
	City of Austin Public Works Dispatch	maint and constr resource coordination	Planned
		work plan coordination	Planned
		work zone information	Planned
	City of Austin TMC	current asset restrictions	Planned
		incident information	Planned
		maint and constr resource response	Planned
		maint and constr work plans	Planned
	City of Austin/Travis County 911 Dispatch Center	incident information	Planned
	(CTECC)	maint and constr resource response	Planned
		maint and constr work plans	Planned
		road weather information	Planned
	City of Cedar Park TOC	current asset restrictions	Planned
		maint and constr work plans	Planned
	City of Georgetown TOC	current asset restrictions	Planned
		maint and constr work plans	Planned
	City of Round Rock Communications Center	incident information	Planned
		maint and constr resource response	Planned
		maint and constr work plans	Planned
		road weather information	Planned
	City of Round Rock EOC	emergency plan coordination	Planned
		maint and constr resource response	Planned
		maint and constr work plans	Planned
		road network status assessment	Planned
		road weather information	Planned
	City of Round Rock Permitting System	current asset restrictions	Planned





Source Element	Destination Element	Flow	Status
TxDOT Austin District Maintenance Sections Dispatch (continued)	City of Round Rock Public Works Dispatch	maint and constr resource coordination	Planned
		work plan coordination	Planned
		work zone information	Planned
	City of Round Rock TMC	current asset restrictions	Planned
		maint and constr work plans	Planned
	City of San Marcos TOC	current asset restrictions	Planned
		maint and constr work plans	Planned
	County EOC	alert status	Planned
		emergency plan coordination	Planned
		incident information	Planned
		maint and constr resource response	Planned
		maint and constr work plans	Planned
		road network status assessment	Planned
		road weather information	Planned
	County Maintenance and Construction Operations Dispatch	maint and constr resource coordination	Planned
		work plan coordination	Planned
		work zone information	Planned
	County Public Safety Dispatch and PSAP	incident information	Planned
		maint and constr resource response	Planned
		maint and constr work plans	Planned
		road weather information	Planned
	DPS Communications	incident information	Planned
		maint and constr resource response	Planned
		maint and constr work plans	Planned
		road weather information	Planned
	Independent School District Dispatch	current asset restrictions	Planned
		maint and constr work plans	Planned
		road weather information	Planned





Source Element	Destination Element	Flow	Status
TxDOT Austin District Maintenance Sections Dispatch (continued)	Independent School District Dispatch (continued)	roadway maintenance status	Planned
		work zone information	Planned
	Municipal EOCs	alert status	Planned
		emergency plan coordination	Planned
		incident information	Planned
		maint and constr resource response	Planned
		road network status assessment	Planned
	Municipal or County Permitting System	current asset restrictions	Planned
	Municipal Public Safety Dispatch and PSAP	incident information	Planned
		maint and constr resource response	Planned
		maint and constr work plans	Planned
		road weather information	Planned
	Municipal PWD	maint and constr resource coordination	Planned
		work plan coordination	Planned
		work zone information	Planned
	Municipal Traffic Operations Center	current asset restrictions	Planned
		maint and constr work plans	Planned
	National Weather Service	road weather information	Planned
	Private Tow/Wrecker Dispatch	maint and constr work plans	Planned
	Private Transportation Provider Operations	current asset restrictions	Planned
		maint and constr work plans	Planned
		road weather information	Planned
		roadway maintenance status	Planned
		work zone information	Planned
	Public/Private Ambulance Dispatch	maint and constr work plans	Planned
	Regional Utility Companies	work plan coordination	Planned
	Statewide EOC	maint and constr work plans	Planned
		road weather information	Planned





Source Element	Destination Element	Flow	Status
TxDOT Austin District Maintenance Sections Dispatch (continued)	Travis County Maintenance and Construction	maint and constr resource coordination	Planned
	Operations Dispatch	work plan coordination	Planned
		work zone information	Planned
	TxDOT 511 System	work zone information	Planned
	TxDOT Austin District Area Engineers Office	maint and constr administrative request	Planned
		maint and constr work performance	Planned
	TxDOT Austin District CCTV	video surveillance control	Planned
	TxDOT Austin District DMS	roadway information system data	Planned
	TxDOT Austin District Maintenance and Construction	maint and constr dispatch information	Planned
	Vehicles	road weather information_ud	Planned
	TxDOT Austin District Mechanic Shop	maint and constr fleet information	Planned
	TxDOT Austin District Public Information Office	current asset restrictions	Planned
		maint and constr work plans	Planned
	TxDOT Austin District RWIS	environmental sensors control	Planned
	TxDOT Austin District TMC (CTECC)	current asset restrictions	Planned
		incident information	Planned
		maint and constr resource response	Planned
		maint and constr work plans	Planned
		road weather information	Planned
		work zone information	Planned
	TxDOT Austin District Website	work zone information	Planned
	TxDOT Central Permitting Office	current asset restrictions	Planned
	TxDOT Highway Conditions Reporting System	maint and constr work plans	Existing
		roadway maintenance status	Existing
		work zone information	Existing/ Planned



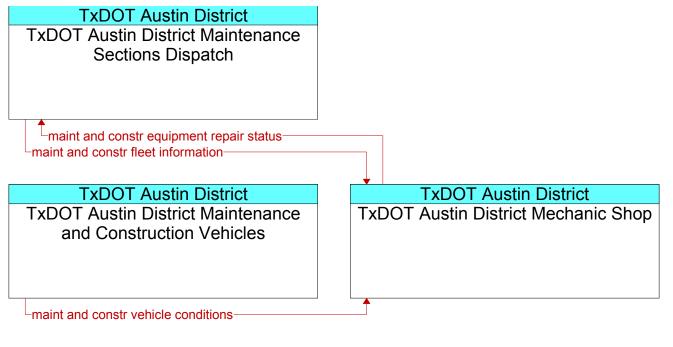


Source Element	Destination Element	Flow	Status
TxDOT Austin District Maintenance Sections	TxDOT Other District Maintenance Sections Dispatch	maint and constr resource coordination	Planned
Dispatch (continued)		road weather information	Planned
		work plan coordination	Planned
	TxDOT Other Permitting Systems	current asset restrictions	Planned
	UT Police Dispatch	maint and constr work plans	Planned
	Williamson County Emergency Communications	incident information	Planned
	Center	maint and constr resource response	Planned
		maint and constr work plans	Planned
		road weather information	Planned
		alert status	Planned
		emergency plan coordination	Planned
		incident information	Planned
		maint and constr resource response	Planned
		maint and constr work plans	Planned
		road network status assessment	Planned
		road weather information	Planned
	Williamson County Maintenance and Construction	maint and constr resource coordination	Planned
	Operations	work plan coordination	Planned
		work zone information	Planned





## Figure D217 – TxDOT Austin District Mechanic Shop Interfaces



Planned

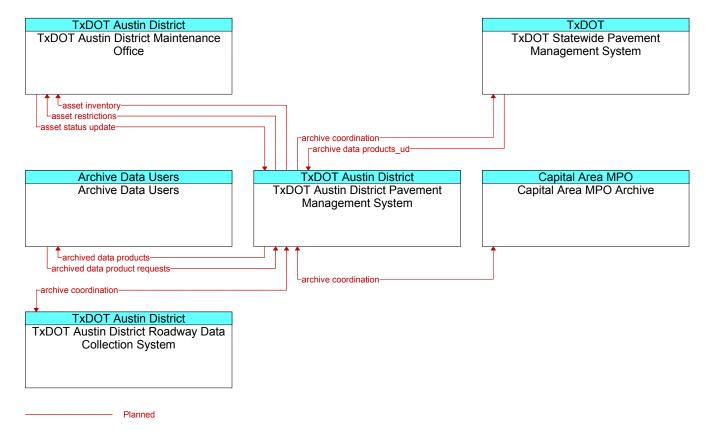
Austin Region

Appendix D



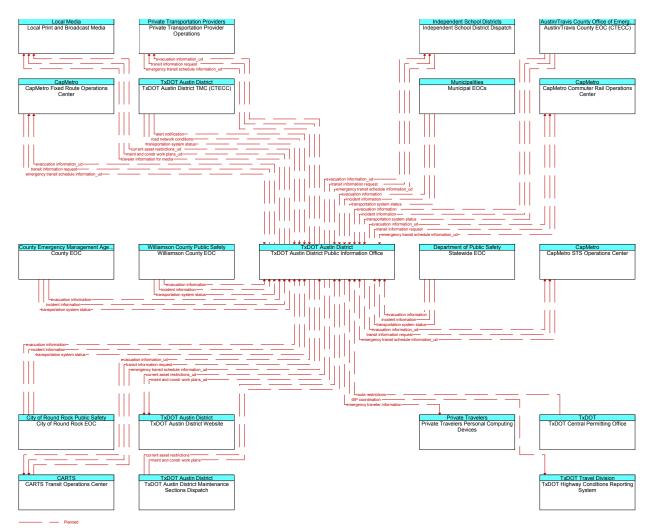








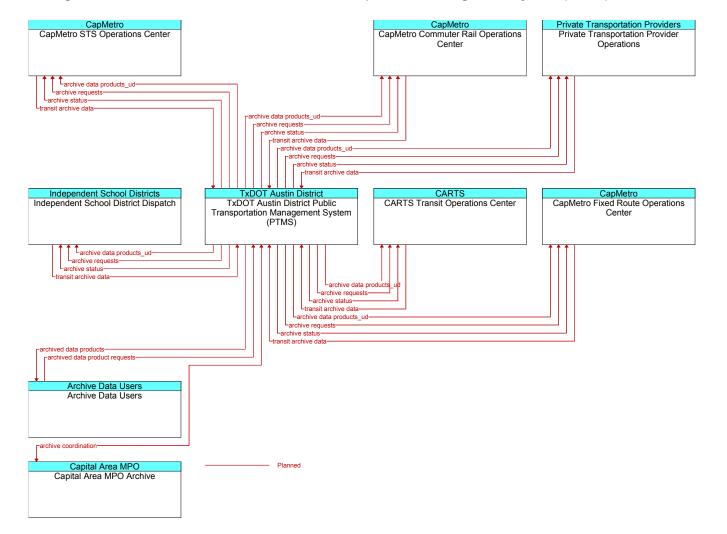








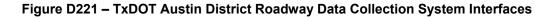


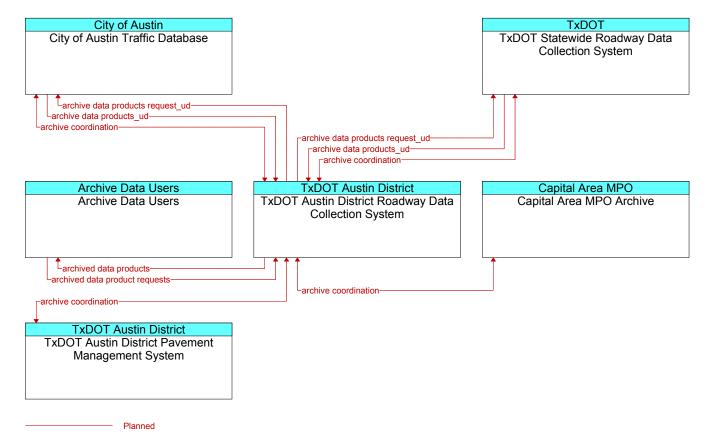








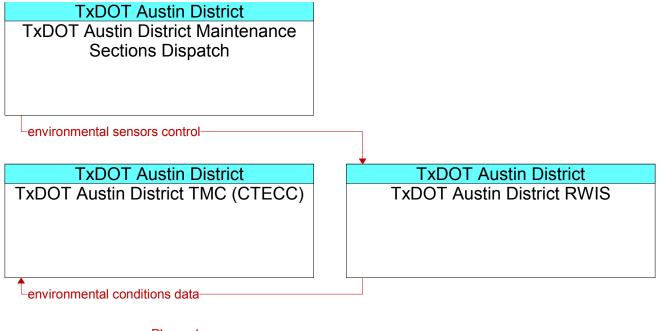








## Figure D222 – TxDOT Austin District RWIS Interfaces

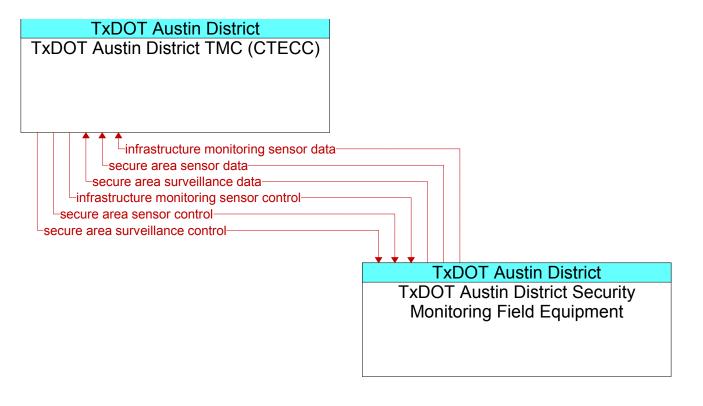


Planned





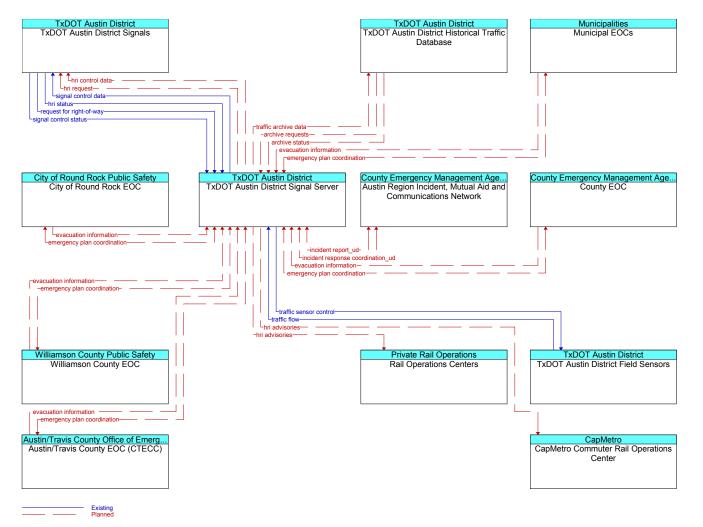
## \Figure D223 – TxDOT Austin District Security Monitoring Field Equipment Interfaces



------ Planned



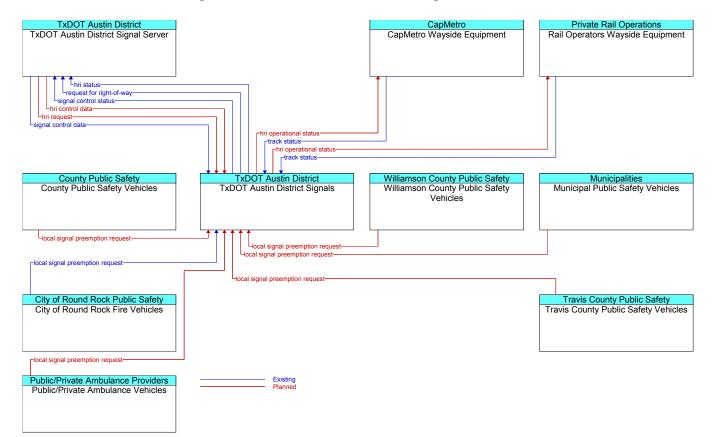




### Figure D224 – TxDOT Austin District Signal Server Interfaces





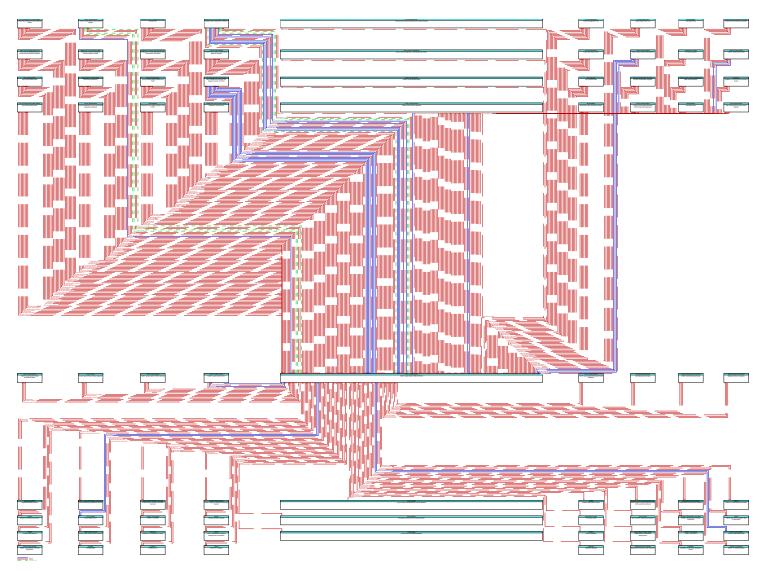


#### Figure D225 – TxDOT Austin District Signals Interfaces





# Figure D226 – TxDOT Austin District TMC (CTECC) Interfaces



D-346





Source Element	Destination Element	Flow	Status
TxDOT Austin District TMC (CTECC)	ABIA Police Dispatch	incident information	Planned
		resource deployment status	Planned
		road network conditions	Planned
	Austin Region Incident, Mutual Aid and	incident report_ud	Planned
	Communications Network	incident response coordination_ud	Planned
	Austin/Travis County EOC (CTECC)	alert status	Planned
		emergency plan coordination	Planned
		flood warning_ud	Planned
		incident information	Existing/ Planned
		resource deployment status	Existing/ Planned
		road network conditions	Existing
		road network status assessment	Planned
		traffic images	Existing
	Capital Area MPO Archive	traffic archive data	Planned
	CapMetro Commuter Rail Operations Center	hri advisories	Planned
		road network conditions	Planned
	CapMetro Fixed Route Operations Center	flood warning_ud	Planned
		road network conditions	Planned
	CapMetro STS Operations Center	flood warning_ud	Planned
		road network conditions	Planned
	CapMetro Website	road network conditions	Planned
	CARTS Transit Operations Center	flood warning_ud	Planned
		road network conditions	Planned
	CARTS Website	road network conditions	Planned
	City of Austin CCTV	video surveillance control	Existing





Source Element	Destination Element	Flow	Status
TxDOT Austin District TMC (CTECC) (continued)	City of Austin Public Works Dispatch	incident information	Planned
		maint and constr resource request	Planned
	City of Austin TMC	amber alert_ud	Planned
		flood warning_ud	Planned
		incident information	Planned
		threat information	Planned
		traffic information coordination	Planned
		transportation system status	Planned
	City of Austin/Travis County 911 Dispatch Center	flood warning_ud	Planned
	(CTECC)	incident information	Existing
		incident report	Planned
		resource deployment status	Existing
		road network conditions	Existing
		threat information coordination	Planned
		traffic images	Existing
		traffic violation notification	Planned
	City of Cedar Park TOC	amber alert_ud	Planned
		incident information	Planned
		threat information	Planned
		traffic information coordination	Planned
		transportation system status	Planned
	City of Georgetown TOC	amber alert_ud	Planned
		incident information	Planned
		threat information	Planned
		traffic information coordination	Planned
		transportation system status	Planned





Source Element	Destination Element	Flow	Status
TxDOT Austin District TMC (CTECC) (continued)	City of Round Rock Communications Center	flood warning_ud	Planned
		incident information	Planned
		incident report	Planned
		resource deployment status	Planned
		road network conditions	Planned
		threat information coordination	Planned
		traffic images	Planned
	City of Round Rock EOC	emergency plan coordination	Planned
		evacuation coordination	Planned
		flood warning_ud	Planned
		resource deployment status	Planned
		road network status assessment	Planned
	City of Round Rock Public Works Dispatch	incident information	Planned
		maint and constr resource request	Planned
	City of Round Rock TMC	amber alert_ud	Planned
		incident information	Planned
		threat information	Planned
		traffic information coordination	Planned
		transportation system status	Planned
	City of San Marcos TOC	amber alert_ud	Planned
		incident information	Planned
		threat information	Planned
		traffic information coordination	Planned
		transportation system status	Planned
	County EOC	alert status	Planned
		emergency plan coordination	Planned
		flood warning_ud	Planned
		incident information	Planned





Source Element	Destination Element	Flow	Status
TxDOT Austin District TMC (CTECC) (continued)	County EOC (continued)	resource deployment status	Planned
		road network status assessment	Planned
	County Maintenance and Construction Operations	flood warning_ud	Planned
	Dispatch	incident information	Planned
		maint and constr resource request	Planned
		road network conditions	Planned
		work plan feedback	Planned
	County Public Safety Dispatch and PSAP	flood warning_ud	Planned
		incident information	Planned
		incident report	Planned
		resource deployment status	Planned
		road network conditions	Planned
		threat information coordination	Planned
		traffic images	Planned
	CTRMA CCTV	video surveillance control	Planned
	CTRMA DMS	roadway information system data	Planned
	CTRMA Field Sensors	traffic sensor control	Planned
	DPS Communications	flood warning_ud	Planned
		incident information	Planned
		incident report	Planned
		resource deployment status	Planned
		road network conditions	Planned
		threat information coordination	Planned
		traffic images	Planned
	Independent School District Dispatch	flood warning_ud	Planned
		road network conditions	Planned
	LCRA Flood Monitoring Center	incident information	Planned
	Local Print and Broadcast Media	road network conditions	Planned





Source Element	Destination Element	Flow	Status
TxDOT Austin District TMC (CTECC) (continued)	Municipal EOCs	alert status	Planned
		emergency plan coordination	Planned
		flood warning_ud	Planned
		incident information	Planned
	Municipal Public Safety Dispatch and PSAP	flood warning_ud	Planned
		incident information	Planned
		incident report	Planned
		resource deployment status	Planned
		road network conditions	Planned
		threat information coordination	Planned
		traffic images	Planned
	Municipal PWD	flood warning_ud	Planned
		incident information	Planned
		maint and constr resource request	Planned
	Municipal Traffic Operations Center	amber alert_ud	Planned
		incident information	Planned
		threat information	Planned
		traffic information coordination	Planned
		transportation system status	Planned
	National Weather Service	environmental conditions data	Planned
	Private Sector Traveler Information Services	road network conditions	Planned
		traffic information coordination	Planned
	Private Tow/Wrecker Dispatch	incident information	Planned
		resource deployment status	Planned
		road network conditions	Planned
		traffic images	Planned
	Private Transportation Provider Operations	flood warning_ud	Planned
		road network conditions	Planned

01/31/07





Source Element	Destination Element	Flow	Status
TxDOT Austin District TMC (CTECC) (continued)	Public/Private Ambulance Dispatch	incident information	Planned
		resource deployment status	Planned
		road network conditions	Planned
	Rail Operations Centers	hri advisories	Planned
	Regional Utility Companies	work plan feedback	Planned
	State Office of Emergency Management	threat information coordination	Planned
	TCEQ Monitoring Operations Section	pollution state data request	Planned
	Travis County Maintenance and Construction	flood warning_ud	Planned
	Operations Dispatch	incident information	Planned
		maint and constr resource request	Planned
		road network conditions	Planned
		work plan feedback	Planned
	TxDOT 511 System	incident information	Planned
		road network conditions	Planned
	TxDOT Austin District CCTV	video surveillance control	Existing
		video surveillance control_ud	Planned
	TxDOT Austin District DMS	HOV price information_ud	Planned
		roadway information data for emergencies_ud	Planned
		roadway information system data	Existing
		speed information_ud	Planned
	TxDOT Austin District Field Sensors	freeway control data	Existing
		traffic sensor control	Existing
	TxDOT Austin District Flood Detectors	flood sensor control_ud	Planned
	TxDOT Austin District HAR	roadway information system data	Existing
	TxDOT Austin District HERO Vehicles	emergency dispatch requests	Planned
	TxDOT Austin District Historical Traffic Database	traffic archive data	Planned
	TxDOT Austin District ITS Field Equipment	speed monitoring control	Planned





Source Element	Destination Element	Flow	Status
TxDOT Austin District TMC (CTECC) (continued)	TxDOT Austin District Lane Control Signals	freeway control data	Existing/ Planned
		reversible lane control	Planned
		signal control data	Planned
		traffic sensor control	Existing/ Planned
	TxDOT Austin District Maintenance Sections Dispatch	flood warning_ud	Planned
		incident information	Planned
		maint and constr resource request	Planned
		road network conditions	Planned
		road weather information_ud	Planned
		threat information	Planned
		transportation system status	Planned
	TxDOT Austin District Public Information Office	alert notification	Planned
		road network conditions	Planned
		transportation system status	Planned
	TxDOT Austin District Security Monitoring Field Equipment	infrastructure monitoring sensor control	Planned
		secure area sensor control	Planned
		secure area surveillance control	Planned
	TxDOT Austin District Website	road network conditions	Planned
	TxDOT Highway Conditions Reporting System	incident information	Planned
		road network conditions	Planned
	TxDOT Other District TMCs	traffic information coordination	Planned
	TxDOT San Antonio District TMC (TransGuide)	amber alert confirmation_ud	Planned
	TxDOT Statewide Emergency Management Coordinator	emergency plan coordination	Planned
	TxDOT TTA CCTV	video surveillance control	Planned
	TxDOT TTA DMS	roadway information system data	Planned
	TxDOT TTA Field Sensors	traffic sensor control	Planned

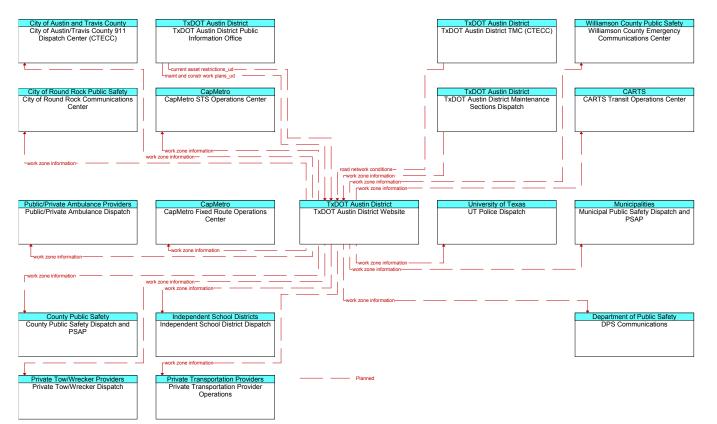




Source Element	Destination Element	Flow	Status
TxDOT Austin District TMC (CTECC) (continued)	USGS Flood Monitoring Center	incident information	Planned
	UT Police Dispatch	incident information	Planned
		resource deployment status	Planned
		road network conditions	Planned
	Williamson County Emergency Communications	flood warning_ud	Planned
	Center	incident information	Planned
		incident report	Planned
		resource deployment status	Planned
		road network conditions	Planned
		threat information coordination	Planned
		traffic images	Planned
	Williamson County EOC	alert status	Planned
		emergency plan coordination	Planned
		flood warning_ud	Planned
		incident information	Planned
		resource deployment status	Planned
		road network status assessment	Planned
	Williamson County Maintenance and Construction	flood warning_ud	Planned
	Operations	incident information	Planned
		maint and constr resource request	Planned
		road network conditions	Planned
		work plan feedback	Planned





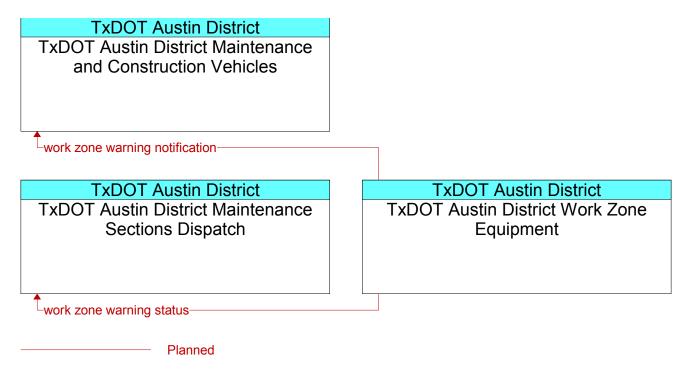


#### Figure D227 – TxDOT Austin District Website Interfaces





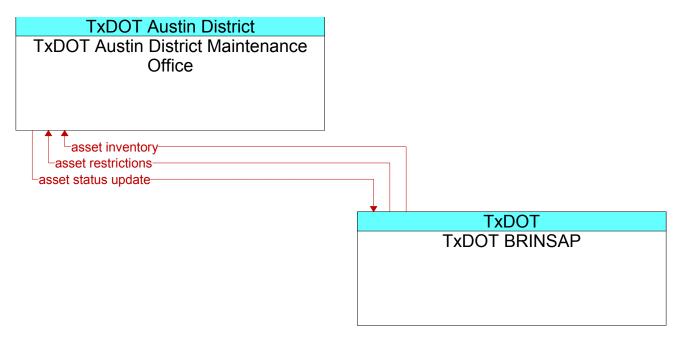
#### Figure D228 – TxDOT Austin District Work Zone Equipment Interfaces







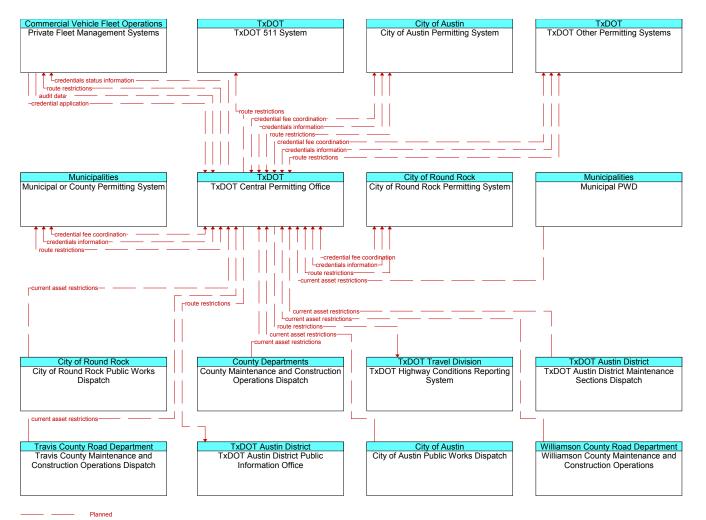
## Figure D229 – TxDOT BRINSAP Interfaces



— Planned





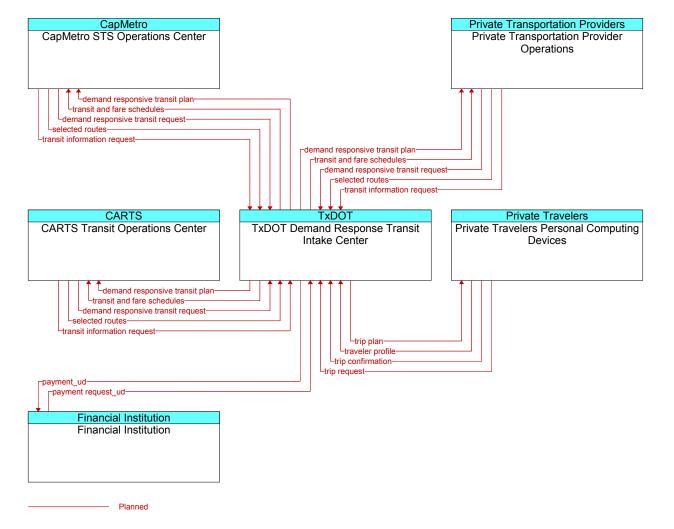


#### Figure D230 – TxDOT Central Permitting Office Interfaces



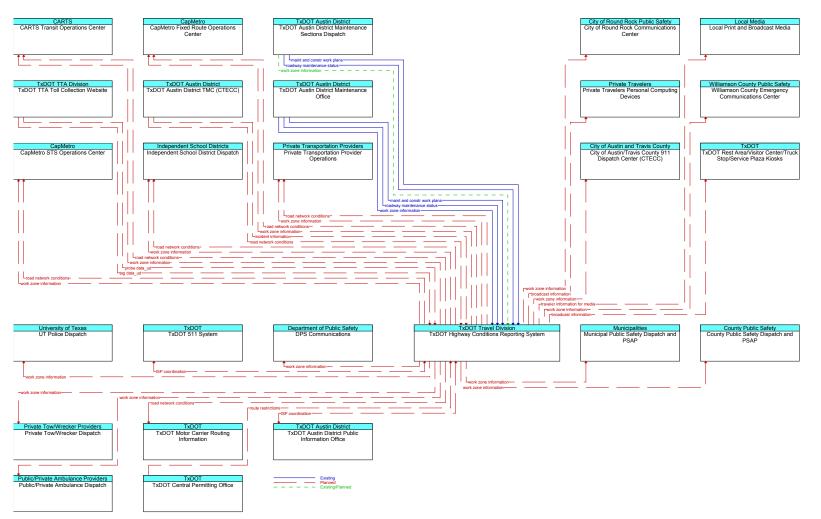










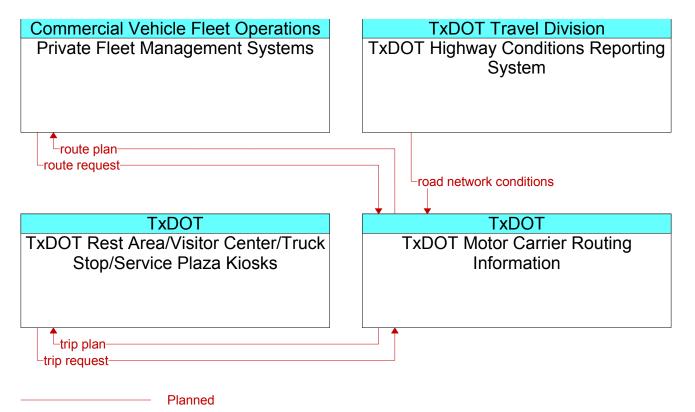


# Figure D232 – TxDOT Highway Conditions Reporting System Interfaces





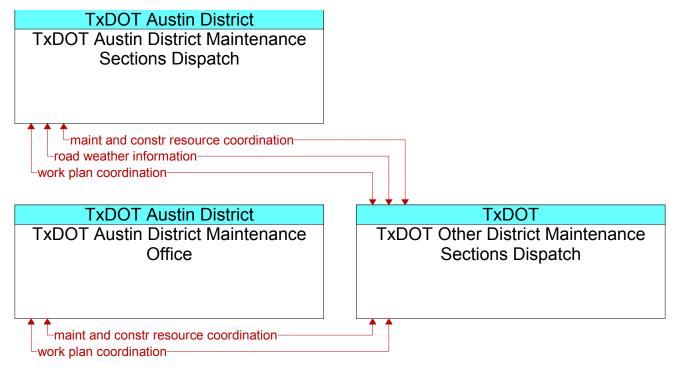
## Figure D233 – TxDOT Motor Carrier Routing Information Interfaces







### Figure D234 – TxDOT Other District Maintenance Sections Dispatch Interfaces

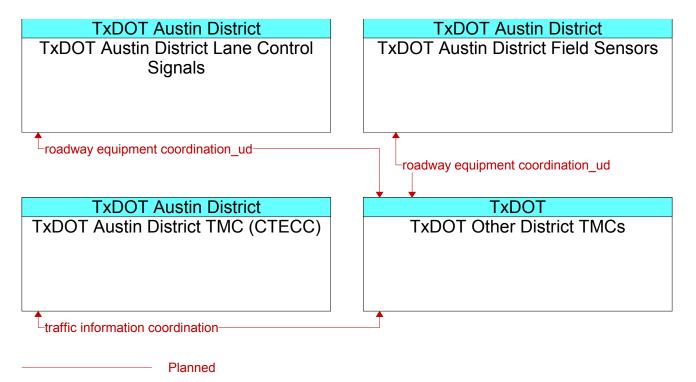


– Planned



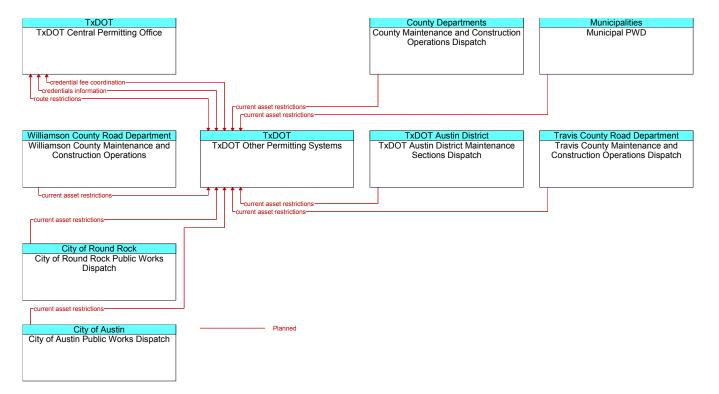


### Figure D235 – TxDOT Other District TMCs Interfaces







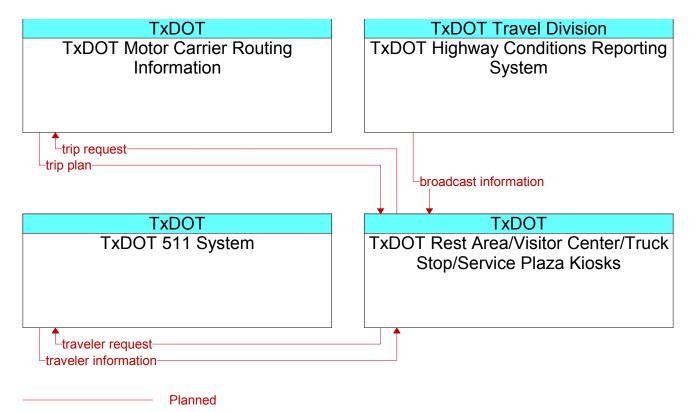


### Figure D236 – TxDOT Other Permitting Systems Interfaces





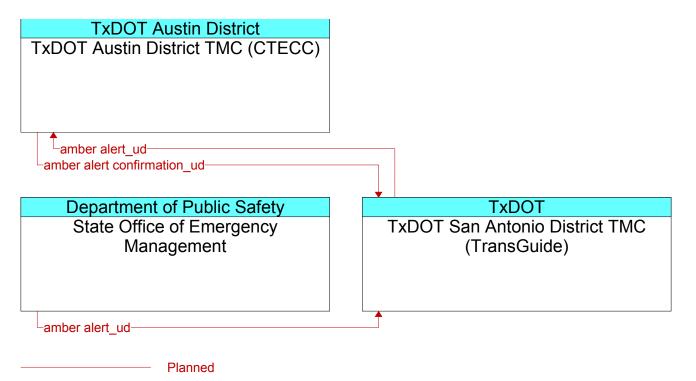
### Figure D237 – TxDOT Rest Area/Visitor Center/Truck Stop/Service Plaza Kiosks Interfaces







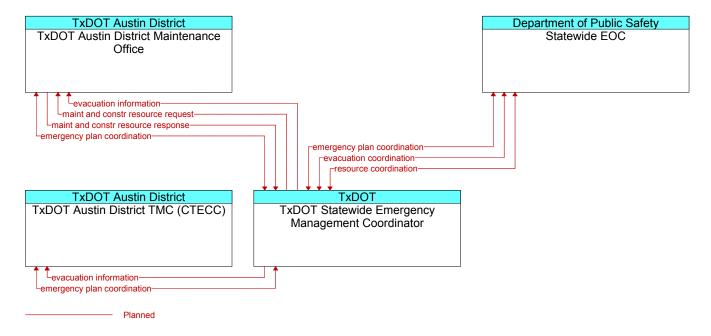
### Figure D238 – TxDOT San Antonio District TMC (TransGuide) Interfaces







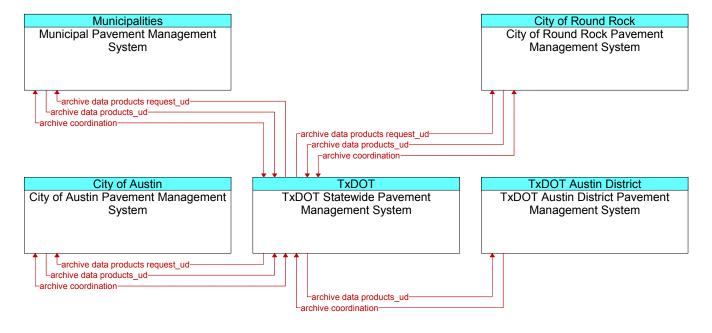










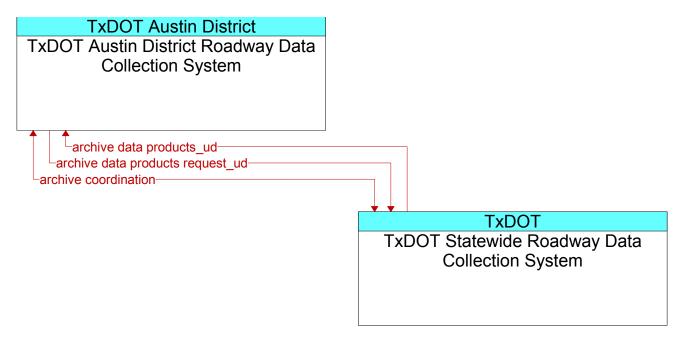


---- Planned





## Figure D241 – TxDOT Statewide Roadway Data Collection System Interfaces

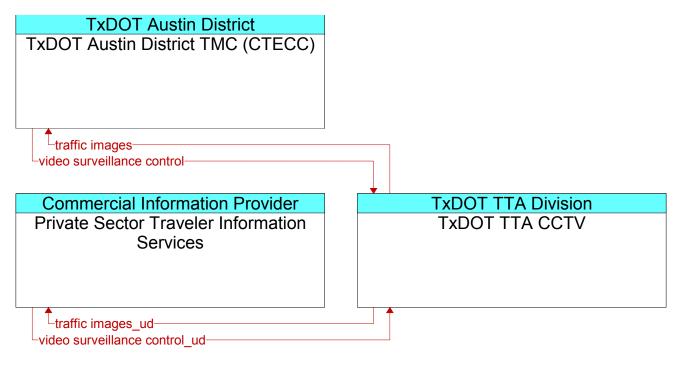


---- Planned





## Figure D242 – TxDOT TTA CCTV Interfaces

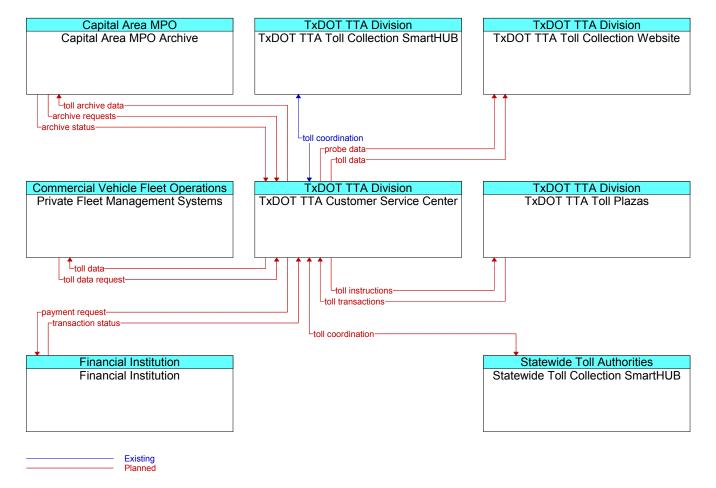


----- Planned





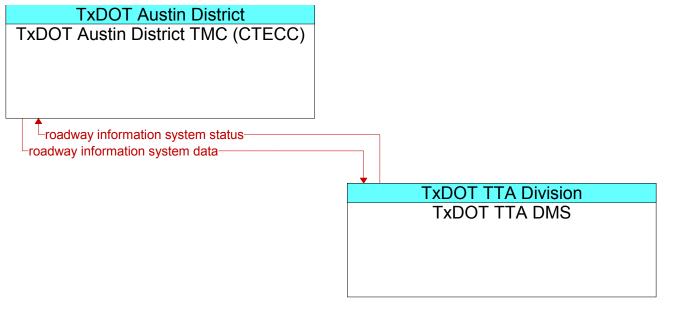
### Figure D243 – TxDOT TTA Customer Service Center Interfaces







#### Figure D244 – TxDOT TTA DMS Interfaces

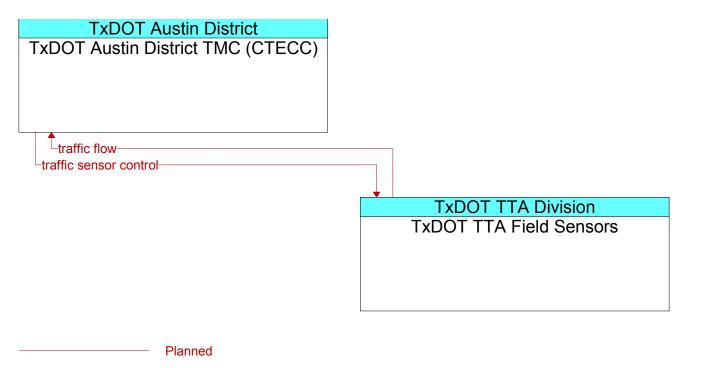


— Planned





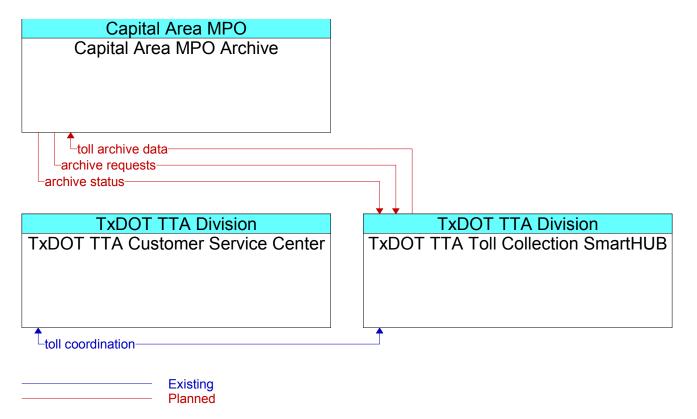
### Figure D245 – TxDOT TTA Field Sensors Interfaces







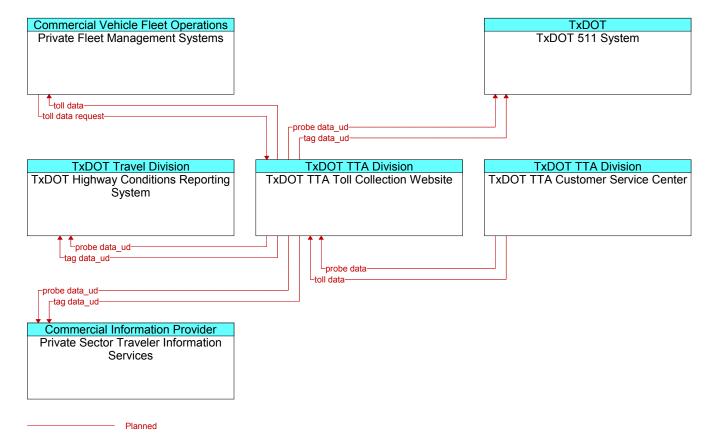
#### Figure D246 – TxDOT TTA Toll Collection SmartHUB Interfaces





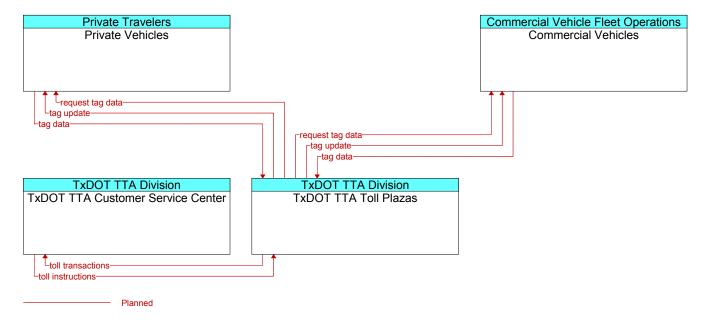








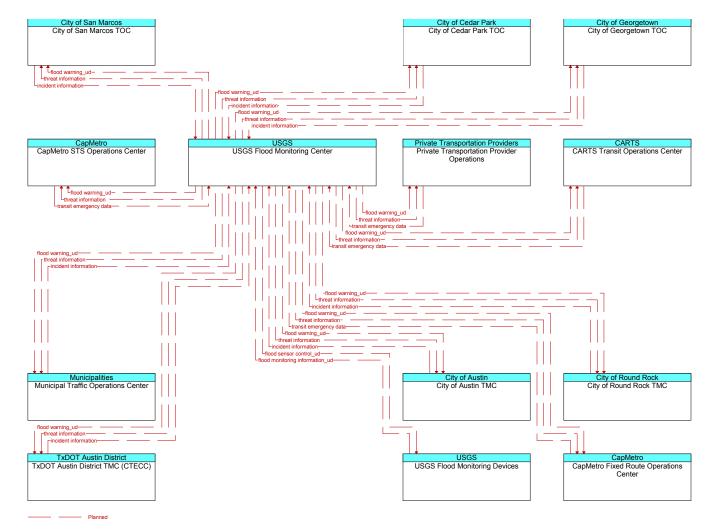




#### Figure D248 – TxDOT TTA Toll Plazas Interfaces





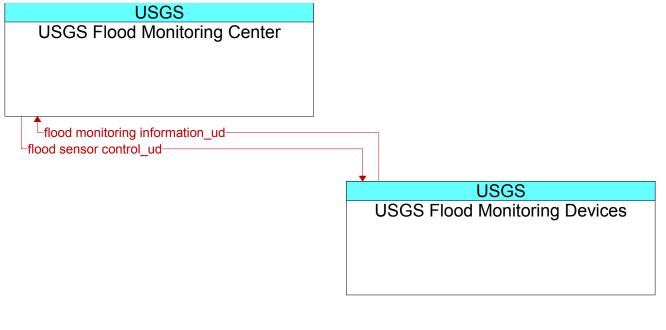


## Figure D249 – USGS Flood Monitoring Center Interfaces





## Figure D250 – USGS Flood Monitoring Devices Interfaces

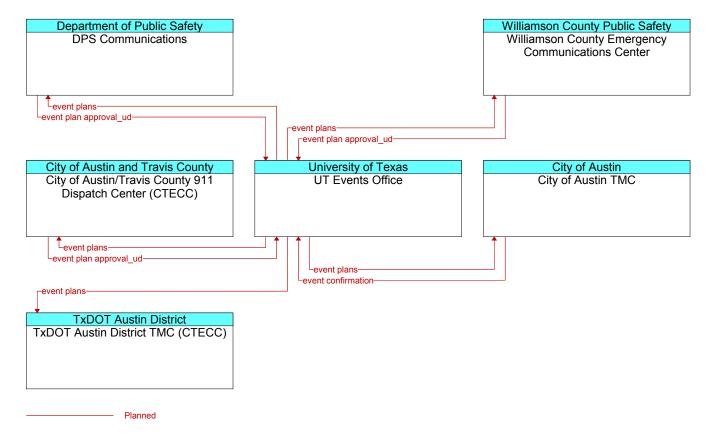


- Planned





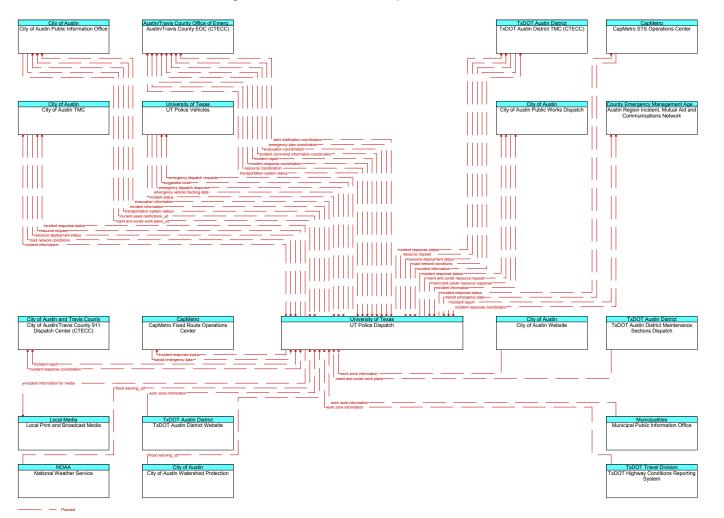
#### Figure D251 – UT Events Office Interfaces







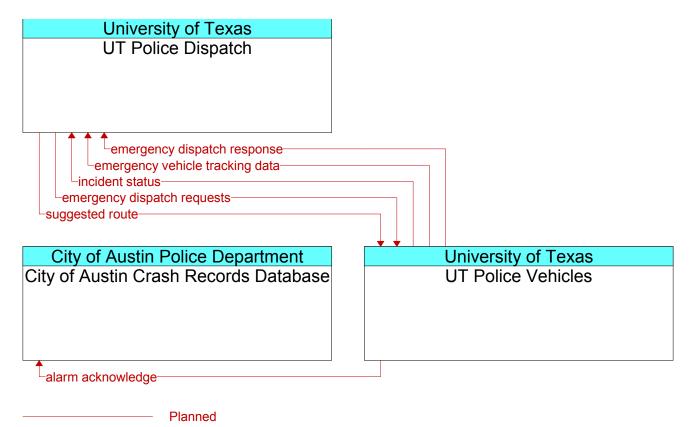
#### Figure D252 – UT Police Dispatch Interfaces







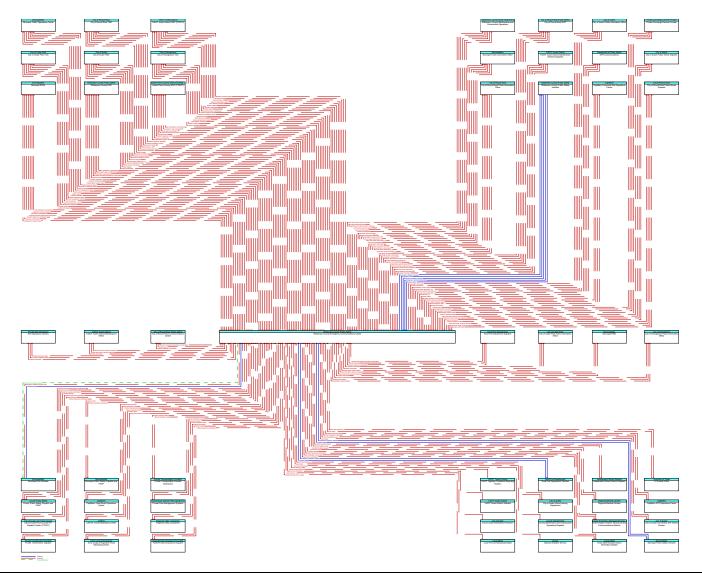
#### Figure D253 – UT Police Vehicles Interfaces







# Figure D254 – Williamson County Emergency Communications Center Interfaces



D-382





Source Element	Destination Element	Flow	Status
Williamson County Emergency Communications Center	Army Corps of Engineers Flood Monitoring Center	incident report	Planned
		threat information coordination	Planned
	Austin Region Incident, Mutual Aid and	incident report	Planned
	Communications Network	incident response coordination	Planned
	Austin/Travis County EOC (CTECC)	alert notification coordination	Planned
		emergency plan coordination	Planned
		evacuation coordination	Planned
		incident command information coordination	Planned
		incident report	Planned
		incident response coordination	Planned
		resource coordination	Planned
		transportation system status	Planned
	CapMetro Commuter Rail Operations Center	incident information	Planned
		incident response status	Planned
	CapMetro Fixed Route Operations Center	incident response status	Planned
	CapMetro STS Operations Center	incident response status	Planned
	CARTS Transit Operations Center	incident response status	Planned
	City of Austin Convention and Visitors Bureau	event plan approval_ud	Planned
	City of Austin Permit Issuing Department	event plan approval_ud	Planned
	City of Austin Public Information Office	evacuation information	Planned
		incident information	Planned
		transportation system status	Planned
	City of Austin Public Works Dispatch	incident information	Planned
		incident response status	Planned
		maint and constr resource request	Planned





Source Element	Destination Element	Flow	Status
Williamson County Emergency Communications Center (continued)	City of Austin TMC	incident information	Planned
		incident response status	Planned
		remote surveillance control	Planned
		resource request	Planned
		special event traffic plan_ud	Planned
	City of Austin/Travis County 911 Dispatch Center	incident report	Planned
	(CTECC)	incident response coordination	Planned
	City of Cedar Park Public Information Office	evacuation information	Planned
		incident information	Planned
		transportation system status	Planned
	City of Cedar Park TOC	incident information	Planned
		incident response status	Planned
		remote surveillance control	Planned
		resource request	Planned
	City of Georgetown Public Information Office	evacuation information	Planned
		incident information	Planned
		transportation system status	Planned
	City of Georgetown TOC	incident information	Planned
		incident response status	Planned
		remote surveillance control	Planned
		resource request	Planned
	City of Round Rock Communications Center	incident command information coordination	Planned
		incident report	Planned
		incident response coordination	Planned
	City of Round Rock EOC	emergency plan coordination	Planned
		evacuation coordination	Planned
		incident command information coordination	Planned
		incident response coordination	Planned





Source Element	Destination Element	Flow	Status
Williamson County Emergency Communications Center (continued)	City of Round Rock EOC (continued)	resource coordination	Planned
		transportation system status	Planned
	City of Round Rock Public Information Office	evacuation information	Planned
		incident information	Planned
		transportation system status	Planned
	City of Round Rock Public Works Dispatch	incident information	Planned
		incident response status	Planned
		maint and constr resource request	Planned
	City of Round Rock TMC	incident information	Planned
		incident response status	Planned
		remote surveillance control	Planned
		resource request	Planned
	County Public Safety Dispatch and PSAP	incident command information coordination	Planned
		incident report	Planned
		incident response coordination	
	DPS Communications	amber alert confirmation_ud	Planned
		amber alert_ud	Planned
		incident report	Planned
		incident response coordination	Planned
	Independent School District Dispatch	incident response status	Planned
	Local Print and Broadcast Media	incident information for media	Planned
	Municipal EOCs	alert notification coordination	Planned
		emergency plan coordination	Planned
		evacuation coordination	Planned
		incident command information coordination	Planned
		incident response coordination	Planned
		resource coordination	Planned
		transportation system status	Planned





Source Element	Destination Element	Flow	Status
Williamson County Emergency Communications Center (continued)	Municipal Fire Vehicles	emergency dispatch requests	Existing/ Planned
	Municipal Public Information Office	evacuation information	Planned
		incident information	Planned
		transportation system status	Planned
	Municipal Public Safety Dispatch and PSAP	incident report	Planned
		incident response coordination	Planned
	Municipal Public Safety Vehicles	emergency dispatch requests	Existing
	Municipal PWD	incident information	Planned
		maint and constr resource request	Planned
	Municipal Traffic Operations Center	incident information	Planned Planned Planned Planned Planned Planned
		incident response status	Planned
		remote surveillance control	Planned
		resource request	Planned
	Private Concierge Service Provider	emergency plan coordination	Planned
		evacuation coordination	Planned
		transportation system status	Planned
	Private Fleet Management Systems	hazmat information request	Planned
	Private Tow/Wrecker Dispatch	incident report	Planned
		incident response coordination	Planned
	Private Transportation Provider Operations	incident response status	Planned
	Public/Private Ambulance Dispatch	incident report	Planned
		incident response coordination	Planned
	Rail Operations Centers	incident information	Planned
		incident response status	Planned
	Regional Medical Centers	care facility status request	Planned
	Regional Utility Companies	incident information	Planned
		incident response status	Planned



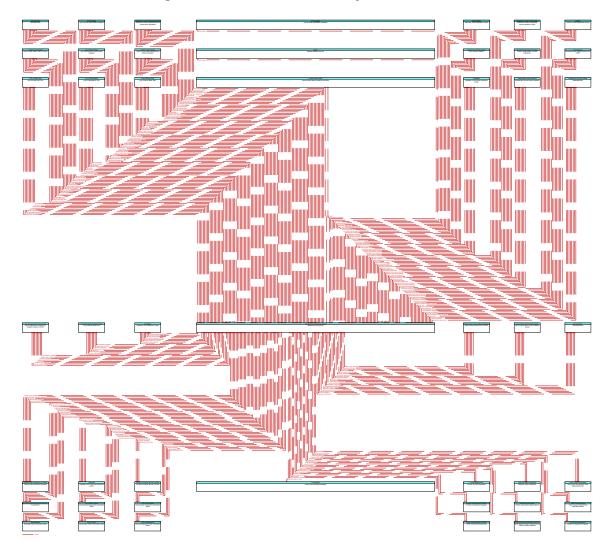


Source Element	Destination Element	Flow	Status
Williamson County Emergency Communications Center (continued)	Rural Fire Department Dispatch	incident command information coordination	Planned
		incident report	Planned
		incident response coordination	Planned
	Rural Fire Department Vehicles	emergency dispatch requests	Existing
	Texas DEM Disaster District Information System	alert notification coordination	Planned
		evacuation coordination	Planned
	TxDOT Austin District Maintenance Office	incident information	Planned
		maint and constr resource request	Planned
	TxDOT Austin District Maintenance Sections	incident information	Planned
	Dispatch	maint and constr resource request	Planned
	TxDOT Austin District TMC (CTECC)	incident information	Planned
		incident report	Planned
		incident response status	Planned
		resource request	Planned
		threat information coordination	Planned
	UT Events Office	event plan approval_ud	Planned
	Williamson County EOC	alert notification coordination	Planned
		emergency plan coordination	Planned
		evacuation coordination	Planned
		incident command information coordination	Planned
		incident report	Planned
		incident response coordination	Planned
		resource coordination	Planned
		transportation system status	Planned
	Williamson County Maintenance and Construction	incident information	Planned
	Operations	maint and constr resource request	Planned
	Williamson County Public Safety Vehicles	emergency dispatch requests	Existing
		suggested route	Existing





# Figure D255 – Williamson County EOC Interfaces







Source Element	Destination Element	Flow	Status
Williamson County EOC	Army Corps of Engineers Flood Monitoring Center	incident report	Planned
		incident response coordination	Planned
		threat information coordination	Planned
	Austin Region Incident, Mutual Aid and	incident report	Planned
	Communications Network	incident response coordination	Planned
	Austin/Travis County EOC (CTECC)	emergency plan coordination	Planned
		evacuation coordination	Planned
		incident command information coordination	Planned
		incident report	Planned
		incident response coordination	Planned
		resource coordination	Planned
		transportation system status	Planned
	CapMetro Commuter Rail Operations Center	emergency plan coordination	Planned
		emergency transit service request	Planned
		evacuation information	Planned Planned
	CapMetro Fixed Route Operations Center	emergency plan coordination	Planned
		emergency transit service request	Planned
		evacuation information	Planned
		incident response status	Planned
		transportation system status	Planned
	CapMetro STS Operations Center	emergency plan coordination	Planned
		emergency transit service request	Planned
		evacuation information	Planned
		incident response status	Planned
		transportation system status	Planned
	CARTS Transit Operations Center	emergency plan coordination	Planned
		emergency transit service request	Planned





Source Element	Destination Element	Flow	Status
Williamson County EOC (continued)	CARTS Transit Operations Center (continued)	evacuation information	Planned
		incident response status	Planned
		transportation system status	Planned
	City of Austin Public Information Office	evacuation information	Planned
		incident information	Planned
		transportation system status	Planned
	City of Austin Public Works Dispatch	alert notification	Planned
		emergency plan coordination	Planned
		evacuation information	Planned
		incident response status	Planned
		maint and constr resource request	Planned
		transportation system status	Planned
	City of Austin/Travis County 911 Dispatch Center (CTECC)	alert notification coordination	Planned
		emergency plan coordination	Planned
		evacuation coordination	Planned
		incident command information coordination	Planned
		incident report	Planned
		incident response coordination	Planned
		resource coordination	Planned
		transportation system status	Planned
	City of Cedar Park Public Information Office	evacuation information	Planned
		incident information	Planned
		transportation system status	Planned
	City of Cedar Park TOC	alert notification	Planned
		emergency plan coordination	Planned
		evacuation information	Planned
		resource request	Planned
		transportation system status	Planned





Source Element	Destination Element	Flow	Status
Williamson County EOC (continued)	City of Georgetown Public Information Office	evacuation information	Planned
		incident information	Planned
		transportation system status	Planned
	City of Georgetown TOC	alert notification	Planned
		emergency plan coordination	Planned
		evacuation information	Planned
		resource request	Planned
		transportation system status	Planned
	City of Round Rock Communications Center	alert notification coordination	Planned
		emergency plan coordination	Planned
		incident command information coordination	Planned
		incident report	Planned
		incident response coordination	Planned
		resource coordination	Planned
		transportation system status	Planned
	City of Round Rock EOC	alert notification coordination	Planned
		emergency plan coordination	Planned
		evacuation coordination	Planned
		incident command information coordination	Planned
		incident report	Planned
		incident response coordination	Planned
		resource coordination	Planned
		transportation system status	Planned
	City of Round Rock Public Information Office	evacuation information	Planned
		incident information	Planned
		transportation system status	Planned
	City of Round Rock Public Works Dispatch	alert notification	Planned
		emergency plan coordination	Planned

D-391

01/31/07





Source Element	Destination Element	Flow	Status
Williamson County EOC (continued)	City of Round Rock Public Works Dispatch	evacuation information	Planned
	(continued)	incident response status	Planned
		maint and constr resource request	Planned
		transportation system status	Planned
	City of Round Rock TMC	alert notification	Planned
		emergency plan coordination	Planned
		evacuation information	Planned
		resource request	Planned
		transportation system status	Planned
	County EOC	emergency plan coordination	Planned
		incident command information coordination	Planned
		incident report	Planned
		incident response coordination	Planned
		resource coordination	Planned
		transportation system status	Planned
	County ITS Field Equipment	barrier system control_ud	Planned
	County Public Safety Dispatch and PSAP	incident report	Planned
		incident response coordination	Planned
	DPS Communications	alert notification coordination	Planned
		emergency plan coordination	Planned
		evacuation coordination	Planned
		incident command information coordination	Planned
		incident report	Planned
		incident response coordination	Planned
		resource coordination	Planned
		transportation system status	Planned
	Independent School District Dispatch	emergency plan coordination	Planned
		emergency transit service request	Planned





Source Element	Destination Element	Flow	Status
Williamson County EOC (continued)	Independent School District Dispatch (continued)	evacuation information	Planned
		incident response status	Planned
		transportation system status	Planned
	LCRA Flood Monitoring Center	incident report	Planned
		incident response coordination	Planned
	Local Print and Broadcast Media	incident information for media	Planned
	Municipal EOCs	alert notification coordination	Planned
		emergency plan coordination	Planned
		evacuation coordination	Planned
		incident command information coordination	Planned
		incident response coordination	Planned
		resource coordination	Planned
		transportation system status	Planned
	Municipal Public Information Office	evacuation information	Planned
		incident information	Planned
		transportation system status	Planned
	Municipal Public Safety Dispatch and PSAP	alert notification coordination	Planned
		emergency plan coordination	Planned
		evacuation coordination	Planned
		incident command information coordination	Planned
		incident report	Planned
		incident response coordination	Planned
		resource coordination	Planned
		transportation system status	Planned
	Municipal PWD	alert notification	Planned
		emergency plan coordination	Planned
		evacuation information	Planned
		incident response status	Planned





Source Element	Destination Element	Flow	Status
Williamson County EOC (continued)	Municipal PWD (continued)	maint and constr resource request	Planned
		transportation system status	Planned
	Municipal Traffic Operations Center	alert notification	Planned
		emergency plan coordination	Planned
		evacuation information	Planned
		resource request	Planned
		transportation system status	Planned
	Private Concierge Service Provider	emergency plan coordination	Planned
		evacuation coordination	Planned
		transportation system status	Planned
	Private Tow/Wrecker Dispatch	incident report	Planned
		incident response coordination	Planned
	Private Transportation Provider Operations	emergency plan coordination	Planned
		emergency transit service request	Planned
		evacuation information	Planned
		incident response status	Planned
		transportation system status	Planned
	Public/Private Ambulance Dispatch	emergency plan coordination	Planned
		incident command information coordination	Planned
		incident report	Planned
		incident response coordination	Planned
		resource coordination	Planned
		transportation system status	Planned
	Regional Utility Companies	incident information	Planned
		incident response status	Planned
	Rural Fire Department Dispatch	incident report	Planned
		incident response coordination	Planned





Source Element	Destination Element	Flow	Status
Williamson County EOC (continued)	Statewide EOC	alert notification coordination	Planned
		emergency plan coordination	Planned
		evacuation coordination	Planned
		incident command information coordination	Planned
		incident report	Planned
		incident response coordination	Planned
		resource coordination	Planned
		transportation system status	Planned
	TxDOT Austin District Maintenance Sections	alert notification	Planned
	Dispatch	emergency plan coordination	Planned
		evacuation information	Planned
		incident response status	Planned
		maint and constr resource request	Planned
		transportation system status	Planned
	TxDOT Austin District Public Information Office	evacuation information	Planned
		incident information	Planned
		transportation system status	Planned
	TxDOT Austin District Signal Server	emergency plan coordination	Planned
		evacuation information	Planned
	TxDOT Austin District TMC (CTECC)	alert notification	Planned
		emergency plan coordination	Planned
		evacuation information	Planned
		resource request	Planned
		transportation system status	Planned
	Williamson County Emergency Communications	alert notification coordination	Planned
	Center	emergency plan coordination	Planned
		evacuation coordination	Planned
		incident command information coordination	Planned



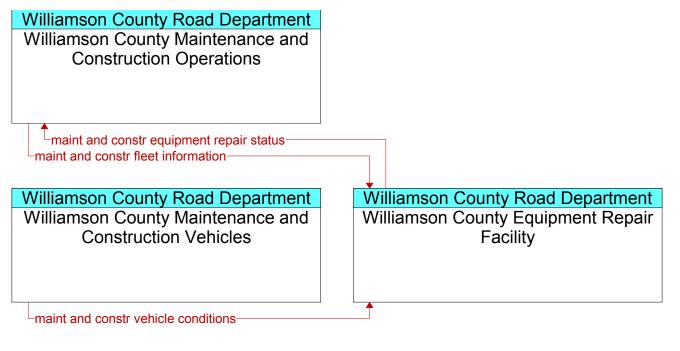


Source Element	Destination Element	Flow	Status
Williamson County EOC (continued)	Williamson County Emergency Communications	incident report	Planned
	Center (continued)	incident response coordination	Planned
		resource coordination	Planned
		transportation system status	Planned
	Williamson County Maintenance and Construction	alert notification	Planned
	Operations	emergency plan coordination	Planned
		evacuation information	Planned
		incident response status	Planned
		maint and constr resource request	Planned
		transportation system status	Planned





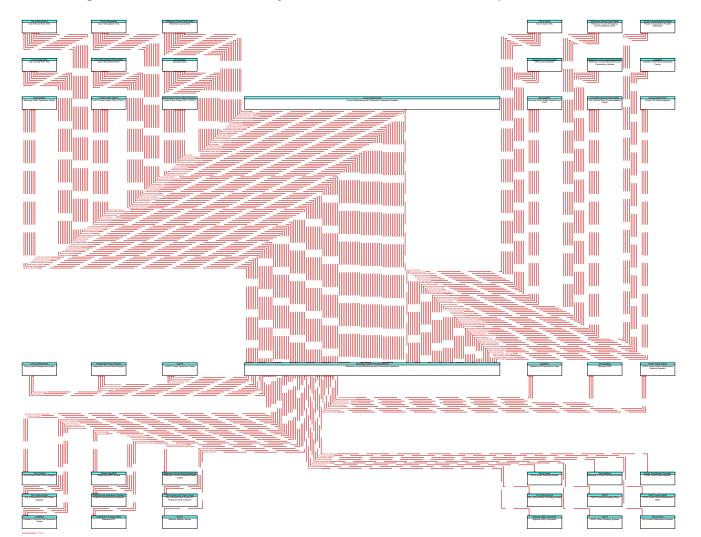
## Figure D256 – Williamson County Equipment Repair Facility Interfaces



Planned







## Figure D257 – Williamson County Maintenance and Construction Operations Interfaces





Source Element	Destination Element	Flow	Status
Williamson County Maintenance and Construction Operations	Austin/Travis County EOC (CTECC)	alert status	Planned
		current asset restrictions	Planned
		emergency plan coordination	Planned
		incident information	Planned
		maint and constr resource response	Planned
		maint and constr work plans	Planned
		road network status assessment	Planned
	Capital Area MPO Archive	maint and constr archive data	Planned
	CapMetro Commuter Rail Operations Center	current asset restrictions	Planned
		roadway maintenance status	Planned
		work zone information	Planned
	CapMetro Fixed Route Operations Center	current asset restrictions	Planned
		maint and constr work plans	Planned
		roadway maintenance status	Planned
		work zone information	Planned
	CapMetro STS Operations Center	current asset restrictions	Planned
		maint and constr work plans	Planned
		work zone information	Planned
	CARTS Transit Operations Center	current asset restrictions	Planned
		maint and constr work plans	Planned
		roadway maintenance status	Planned
		work zone information	Planned
	City of Austin Permitting System	current asset restrictions	Planned
	City of Austin Public Works Dispatch	maint and constr resource coordination	Planned
		work plan coordination	Planned
		work zone information	Planned





Source Element	Destination Element	Flow	Status
Williamson County Maintenance and Construction Operations (continued)	City of Austin TMC	current asset restrictions	Planned
		incident information	Planned
		maint and constr resource response	Planned
		maint and constr work plans	Planned
		work zone information	Planned
	City of Austin/Travis County 911 Dispatch Center	current asset restrictions	Planned
	(CTECC)	maint and constr work plans	Planned
	City of Cedar Park TOC	current asset restrictions	Planned
		incident information	Planned
		maint and constr resource response	Planned
		maint and constr work plans	Planned
		work zone information	Planned
	City of Georgetown TOC	current asset restrictions	Planned
		incident information	Planned
		maint and constr resource response	Planned
		maint and constr work plans	Planned
		work zone information	Planned
	City of Round Rock Communications Center	current asset restrictions	Planned
		incident information	Planned
		maint and constr resource response	Planned
		maint and constr work plans	Planned
		work zone information	Planned
	City of Round Rock EOC	current asset restrictions	Planned
		emergency plan coordination	Planned
		maint and constr resource response	Planned
		maint and constr work plans	Planned
		road network status assessment	Planned
	City of Round Rock Permitting System	current asset restrictions	Planned





Source Element	Destination Element	Flow	Status
Williamson County Maintenance and Construction	City of Round Rock Public Works Dispatch	maint and constr resource coordination	Planned
Operations (continued)		work plan coordination	Planned
		work zone information	Planned
	City of Round Rock TMC	current asset restrictions	Planned
		incident information	Planned
		maint and constr resource response	Planned
		maint and constr work plans	Planned
		work zone information	Planned
	County Asset Management System	asset status update	Planned
	County ITS Field Equipment	roadway information system data	Planned
		video surveillance control	Planned
	County Maintenance and Construction Operations Dispatch	work plan coordination	Planned
	DPS Communications	current asset restrictions	Planned
		incident information	Planned
		maint and constr resource response	Planned
		maint and constr work plans	Planned
		work zone information	Planned
	Independent School District Dispatch	current asset restrictions	Planned
		maint and constr work plans	Planned
		roadway maintenance status	Planned
		work zone information	Planned
	Municipal EOCs	alert status	Planned
		current asset restrictions	Planned
		emergency plan coordination	Planned
		incident information	Planned
		maint and constr resource response	Planned
		maint and constr work plans	Planned





Source Element	Destination Element	Flow	Status
Williamson County Maintenance and Construction	Municipal EOCs (continued)	road network status assessment	Planned
Operations (continued)	Municipal or County Permitting System	current asset restrictions	Planned
	Municipal Public Safety Dispatch and PSAP	current asset restrictions	Planned
		incident information	Planned
		maint and constr resource response	Planned
		maint and constr work plans	Planned
		work zone information	Planned
	Municipal PWD	maint and constr resource coordination	Planned
		work plan coordination	Planned
		work zone information	Planned
	Municipal Traffic Operations Center	current asset restrictions	Planned
		incident information	Planned
		maint and constr resource response	Planned
		maint and constr work plans	Planned
	Private Tow/Wrecker Dispatch	work zone information	Planned
	Private Transportation Provider Operations	current asset restrictions	Planned
		maint and constr work plans	Planned
		roadway maintenance status	Planned
		work zone information	Planned
	Public/Private Ambulance Dispatch	current asset restrictions	Planned
		maint and constr work plans	Planned
		work zone information	Planned
	Regional Utility Companies	work plan coordination	Planned
	Statewide EOC	current asset restrictions	Planned
		maint and constr work plans	Planned
	TxDOT Austin District Maintenance Office	work plan coordination	Planned



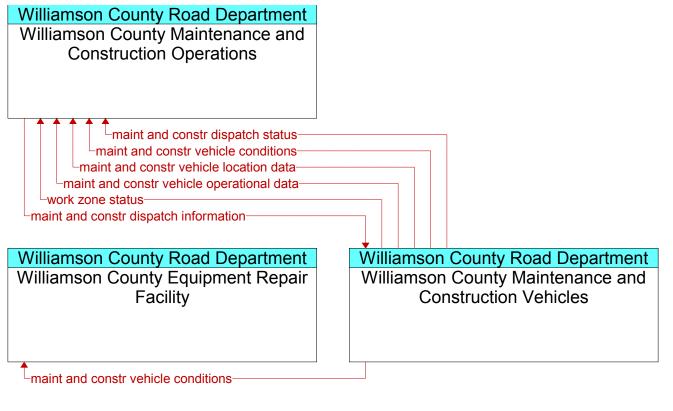


Source Element	Destination Element	Flow	Status
Williamson County Maintenance and Construction Operations (continued)	struction TxDOT Austin District Maintenance Sections	maint and constr resource coordination	Planned
	Dispatch	work plan coordination	Planned
		work zone information	Planned
	TxDOT Austin District TMC (CTECC)	current asset restrictions	Planned
		incident information	Planned
		maint and constr resource response	Planned
		maint and constr work plans	Planned
		work zone information	Planned
	TxDOT Central Permitting Office	current asset restrictions	Planned
	TxDOT Other Permitting Systems	current asset restrictions	Planned
	Williamson County Emergency Communications Center	current asset restrictions	Planned
		incident information	Planned
		maint and constr resource response	Planned
		maint and constr work plans	Planned
		work zone information	Planned
	Williamson County EOC	alert status	Planned
		current asset restrictions	Planned
		emergency plan coordination	Planned
		incident information	Planned
		maint and constr resource response	Planned
		maint and constr work plans	Planned
		road network status assessment	Planned
	Williamson County Equipment Repair Facility	maint and constr fleet information	Planned
	Williamson County Maintenance and Construction Vehicles	maint and constr dispatch information	Planned





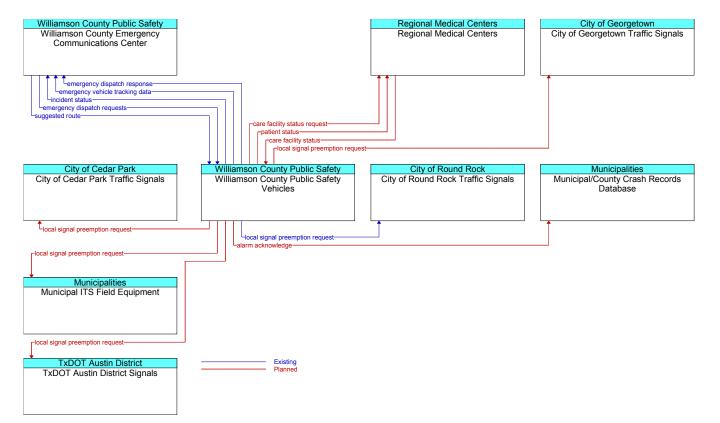
## Figure D258 – Williamson County Maintenance and Construction Vehicles Interfaces



Planned





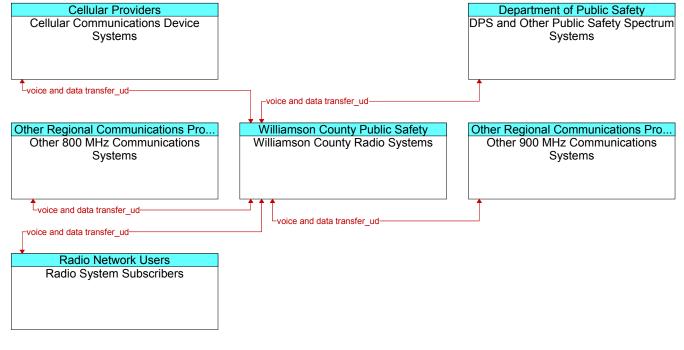


## Figure D259 – Williamson County Public Safety Vehicles Interfaces









------ Planned